

AGENDA Columbia Development Authority Board Meeting Tuesday July 26, 2022 1pm

Location: Nixyaawii Governance Center, 46411 Tim'ine Way, Pendleton

Note: Please join us in person, or by **Zoom.**

Welcome and Greetings from Chairman Jim Doherty Introductions CDA Board Members

- CDA Board Members:
- Chairman Jim Doherty, Morrow County
- Vice Chair Kim Puzey, Port of Umatilla
- Lisa Mittelsdorf, Port of Morrow
- John Shafer, Umatilla County
- Don Sampson, CTUIR
- Alternate Morrow County Don Russell, Alternate Umatilla County Bob Waldher, Alternate CTUIR Kat Brigham, Alternate Port of Umatilla Robert Blanc, Alternate Port of Morrow Joe Taylor
- CDA Staff: Greg Smith, CDA Director, Debbie Pedro, CDA Assistant
- Elizabeth Howard CDA Attorney
- Guests Introductions and members of the press

Consent Agenda

- 1. Approve CDA Board Meeting Minutes June 28, 2022 and July 19, 2022
- 2. Approve the CDA- BEO Statement \$134,126.71 and Quickbooks June 2022 Balance Sheet and P/L of \$134,126.71
- 3. Port of Morrow Report on Grant Expenditures 1st Quarter April 1-June 30, 2022
- Old Business
- 1. 1 Million Investment to purchase the land
- 2. Title Insurance and Closing Fee's
- 3. Army/CDA MOA https://www.umadra.com/sites/umadra.com/files/Files/meetings/2022-07-19-CDA-Board-Packet.zip
- 4. Emergency Services
- 5. Groundwater Rights and Future Water Supply Sources



New Business

- 1. Insurance Premium
- 2. Economic Development Updates by CDA Members
- Public Comment
- Executive Session

Note: If an item is to move to an Executive Session the board chairman will make the recommendation at this time.

An Executive Session will be held to consider information or records that are exempt by law from public inspection, including attorney-client privileged information or records, and to conduct deliberations with persons designated by the Board to negotiate real property transactions. The executive session is being held pursuant to ORS 192.660(2)(e) and ORS 192.660(2)(f). Further pursuant to ORS 192.660(2)(f), a public body "has the authority to meet in executive session to obtain other professional legal services from its legal counsel." Or. Dept of Justice, Attorney General's Public Records and Meetings Manual 2019: Public Meetings, Voting § (E)(1)(h)

Return to Regular Session

Adjourn

Join Zoom Meeting

https://us02web.zoom.us/j/84034775464?pwd=aDRaTIVSYXZXdzUrbFhHZDRvazA1Zz09

Meeting ID: 840 3477 5464

Passcode: 039461 One tap mobile

+12532158782,,84034775464#,,,,*039461# US (Tacoma)

+13462487799,,84034775464#,,,,*039461# US (Houston)

Dial by your location

+1 253 215 8782 US (Tacoma)

+1 301 715 8592 US (Washington DC)

Meeting ID: 840 3477 5464

Passcode: 039461

Find your local number: https://us02web.zoom.us/u/kcbsqcSpW4



DRAFT MINUTES Columbia Development Authority Board Meeting Tuesday June 28, 2022 1pm

Location: Port of Morrow Two Marine Drive, Boardman

Note: This meeting will be held at the Port of Morrow in the Commissioners Boardroom. If you are unable to join us in person, please call into the conference phone number at **1-541-249-5577**.

Welcome and Greetings from Chairman Jim Doherty Introductions CDA Board Members & Economic Development Updates

- CDA Board Members:
- Chairman Jim Doherty, Morrow County
- Vice Chair Kim Puzey, Port of Umatilla
- Lisa Mittelsdorf, Port of Morrow
- John Shafer, Umatilla County
- Don Sampson, CTUIR
- Alternate Morrow County Don Russell, Alternate Umatilla County Bob Waldher, Alternate Port of Umatilla Robert Blanc, Alternate Port of Morrow Joe Taylor
- CDA Staff: Greg Smith, CDA Director, Debbie Pedro, CDA Assistant
- Elizabeth Howard CDA Attorney
- **Guests Introductions** and members of the press: *Jessica Keys, Steve Williams, Kathleen Cathey, JR Cook, Rick Stokoe, Gibb Evans, Eileen Hendricks, Brad Baird, Michele Lanigan, Michele Slater, Josh Burns, Byron Smith, Doug Olsen, Tamra Mabbott, Melissa Lindsay, Tom Lineer, Ryan DeGrofft, Pete Tubner, Chris Shaver, Dan Hester, Tom Lineer.*

Consent Agenda

1. Approve CDA Board Meeting Minutes May 31,2022 Motion was made to approve the minutes of May 31, 2022 by John Shafer, 2nd by Mr. Puzey, Motion carried.

Old Business

1. Discuss 2022-2023 Budget and CDA Member Contributions There was a discussion on member contributions. Ms. Hendricks shared that the budget is according to OEA approval.



Columbia Development Authority

Discussion on future financial reports and audits. Ms. Hendricks shared about auditing rules. Discussion on future grant and financial reports. Ms. Mittelsdorf shared that the fiscal year should run with the grant cycle, which would be a change in the CDA IGA.

- 2. Approve the CDA- BEO Statement \$133,626.71 and Quickbooks Reconciliation May 2022 Balance \$133,626.71. Quickbooks P/L and Balance Sheet. CDA Grant P/L. **Motion was made to approve by Mr. Puzey**, 2nd by Mr. Sampson, Motion carried.
- 3. Approve Grant Application and Budget. Mr. Smith, Ms. Hendricks shared the grant process with OEA. It was determined that the CDA will present the OEA budget prior to submittal to OEA for CDA board for approval beginning in 2023. Motion was made to approve the CDA budget April 1, 2022-March 31, 2023 the motion was made by Mr. Puzey, 2nd by Ms. Mittelsdorf, Motion carried. Mr. Sampson asked if there is a fiscal policy the CDA follows. Ms. Hendricks shared that currently the grant is audited through the Port of Morrow books and the grant is following the Port of Morrow's fiscal policy.
- 4. Engineer Contract Mr. Smith will follow up with CDA legal councel to insure CDA followed the proper procurement procedure.
- 5. Deed and Army/CDA MOA Mr. Smith gave an overview on the items CDA is working through.

 Water rights to insure protection of those after the transfer, because not all the wells have been exercised.
 Rail negociation with NG on rail easements.
 Working with UEC to determine they have the proper easements they need at the property, as well as joint usage with NG until CDA has power of their own for future development.
 The deed will need to address the easements CDA will need.
 - Ms. Howard will send the CDA members the most recent MOA for review.
- 6. Title, Escrow, Title Insurance and Payment for the Land Mr. Smith shared that the Title Insurance and Escrow fees are unknown at this time. Discussion on repayment of loans to CDA members.
- 7. Joint Legal Opinion the Counties will recognize the lands conveyed by the Army, whether in a single or multiple parcels, as "legally established units of land" as defined by ORS 92.010(3)(a)(B)(ii). Umatilla and Morrow Counties have signed. It is a fully signed document.

Action Item

- 8. Umatilla County Pipeline Agreement and Easement Motion was made to adopt the Umatilla County Pipeline Agreement by John Shafer, 2nd by Mr. Puzey, Motion carried.
- 9. UEC Easements/Conseptual Drawings Mr. Smith referred to the the diagrams and easements being requested by UEC. CDA Board members would like time to share this with their teams. No action was taken

New Business

- 1. Water Options Mr Smith spoke about presenting CDA water options and water quality report at a later date.
- Infrastructure and Planning Subcommittee Appointment Mr. Sampson suggested that CDA board members can work through this together. Mr. Doherty suggested smaller subgroups.

- 3. Forklift Mr. Smith shared that Robert Econrode asked if there might be a forklife the CDA could donate to the Agape house. Motion was made to donate a forklift to the Agape House after the transfer of the property to the CDA is complete by Ms. Mittelsdorf, 2nd by Mr. Puzey, Motion carried.
- 4. Economic Development Updates by CDA Members There was none
- Public Comment
 Ryan DeGrofft of Business Oregon shared about their grant programs that would be available to the CDA.
- Executive Session

Note: If an item is to move to an Executive Session the board chairman will make the recommendation at this time.

An Executive Session will be held to consider information or records that are exempt by law from public inspection, including attorney-client privileged information or records, and to conduct deliberations with persons designated by the Board to negotiate real property transactions. The executive session is being held pursuant to ORS 192.660(2)(e) and ORS 192.660(2)(f). Further pursuant to ORS 192.660(2)(f), a public body "has the authority to meet in executive session to obtain other professional legal services from its legal counsel." Or. Dept of Justice, Attorney General's Public Records and Meetings Manual 2019: Public Meetings, Voting § (E)(1)(h)

Return to Regular Session

Adjourn



(541)676-9125

Account Number	Deposits	Statement Date	Checks	Page
XXXX XX0123	1	June 30, 2022	0	1 of 1

COLUMBIA DEVELOPMENT AUTHORITY 5993
PO BOX 200
BOARDMAN OR 97818-0200

Do you use peer-to-peer (P2P) payment apps?
Check out tips to protect yourself on our website:
Resources/Fraud Protection/Peer to Peer Payment Scams.
Check out the new Financial Literacy page on our website.
Lots of information and fun learning games for the kids!

XXXX XX0123			Business		m - Publ	ic Summary	6/1/2022 - 6/30/202		
Previous Balance	Deposi	ts	Checks	3	Withdr	awals	Ending Balance		
	No.	Amount	No.	Amount	No.	Amount			
133,626.71	1	500.00	0	0.00	0	0.00	134,126.71		

	Deposits and Other Credits to Business Sh	ort Form - Public
Date	Description	Amount
06-02	Boardman Branch DEPOSIT	500.00
		1 deposit for 500.00

Withdrawals and Other Debits to Business Short Form - Public

No withdrawal activity during period

Date	Balance	Date	Balance	Date	Balance	Date	Balance
06-01	133,626.71	06-02	134,126.71				

	Baland	ces and Fees	
Low Balance (06-01-2022) Interest Paid This Year:	133,626.71 0.00	Average Balance Current Interest Rate:	134,110.04
Average Collected Balance:	134,110.04		0.0070
Total Assessed This Cycle:		Total Assessed This Year:	
Total Returned Item Fees	0.00	Total Returned Item Fees	0.00
Total Overdraft Fees 0.00		Total Overdraft Fees	0.00

	S	Statement Summary			
Account Number	Account Name	Beginning Balance	Deposits	Withdrawals	Ending Balance
XXXX XX0123	Business Short Form - Public	133,626.71	500.00	0.00	134,126.71
	Totals	133,626.71	500.00	0.00	134,126.71





11:11 AM 07/11/22 Accrual Basis

Columbia Development Authority Balance Sheet

As of June 30, 2022

	Jun 30, 22
ASSETS Current Assets Checking/Savings CDA Checking Account-BEO	134,126.71
Total Checking/Savings	134,126.71
Total Current Assets	134,126.71
TOTAL ASSETS	134,126.71
LIABILITIES & EQUITY Equity Unrestricted Net Assets Net Income	133,610.71 516.00
Total Equity	134,126.71
TOTAL LIABILITIES & EQUITY	134,126.71

07/21/22

Accrual Basis

Columbia Development Authority Profit & Loss Detail January through June 2022

516.00	516.00						Net Ordinary Income
10,984.00	10,984.00						Total Expense
9,000.00	9,000.00					al Services	Total Personal Services
4,500.00	4,500.00	CDA Checking	Personal Serv	Edward Orloski Edward Orloski	2502 2503	rvices 03/17/2022 04/12/2022	Personal Services Check Check 03
1,984.00	1,984.00					ce Expense	Total Insurance Expense
1,984.00	1,984.00	CDA Checking	Special Distric	Special Districts Ins	2501	kpense 03/07/2022	Expense Insurance Expense Check 03/
11,500.00	11,500.00						Gross Profit
11,500.00	11,500.00						Total Income
11,500.00	11,500.00					Total Sub-Lease Igloo and Land	Total Sub-Lea
11,500.00	500.00	CDA Checking	Sub-lease	Bay West	DEP	06/02/2022	Deposit
10,500.00	500.00	DAC	Sub-lease	Bay West	DEP	03/25/2022	
10,000.00	9,000.00	Checking	Sub-lease	Walla Walla Foundry	DEP	03/17/2022	
1,000.00	500.00	Checking	Sub-Lease	lest		02/22/2022	
500.00	500.00	CDA Checking	Sub-lease	Bay West	172360	01/24/2022	Deposit
						vioo and I and	Income
						nse	Ordinary Income/Expense
Balance	Amount	Split	Memo	Name	Null	Date	Type

Columbia Development Authority

Register: CDA Checking Account-BEO From 06/01/2022 through 06/30/2022

Sorted by: Date, Type, Number/Ref

Date	Number	Payee	Account	Memo	Payment	С	Deposit	Balance	
06/02/20	DEP	Bay West	Sub-Lease Igloo and L	Sub-lease		X	500.00	134,126.71	

			J	· · · · 		
Batch		l Entry # [Date Job	Document	Description	Debits
400.4200.00	WAGE 23973 PR 23999 PR 24062 PR 24092 PR 24153 PR 24184 PR	S - LRA 573534 574513 576846 577963 579862 581000	() 04/12/22 () 04/26/22 () 05/10/22 () 05/24/22 () 06/07/22 () 06/21/22	68585 - 68594 68719 - 68730 68854 - 68866 68995 - 69006 69135 - 69146 69276 - 69288	Payroll Bi-Weekly 4/22/2022 Payroll Bi-Weekly 5/6/2022 Payroll Bi-Weekly 5/20/2022 Payroll Bi-Weekly 6/3/2022	\$7,916.00 \$7,916.00 \$7,698.08 \$7,843.36 \$7,698.08 \$7,698.08
WAGES - LRA TO	TAL:					\$46,769.60
415.4200.00 P/R TAXES - LRA		OSTS - LR.	A 42%			\$19,643.23 \$66,412.83
506.4200.00	CONT 24150 AP 24298 AP 24297 AP	RACT SER 579742 584035 584037	VICES - LRA () 04/30/22 () 05/31/22	72641 72765 72960	ANDERSON PERRY & ASSOCIATES - PROFESSIONAL SERVICES ANDERSON PERRY & ASSOCIATES - PROFESSIONAL SERVICES ANDERSON PERRY & ASSOCIATES - PROFESSIONAL SERVICES	\$7,282.82 \$13,550.33
CONTRACT SERV			() 06/30/22	72900	ANDERSON PERRY & ASSOCIATES - PROFESSIONAL SERVICES	\$4,242.50 \$25,075.65
515.4200.00	TEI EE	PHONE - LF	RΑ			
0.10.1200.00	24049 AP 24049 AP 24138 AP 24138 AP 24241 AP 24241 AP	576309 576317 579167 579203 582397 582443	() 04/30/22 () 04/30/22 () 05/31/22 () 05/31/22 () 06/30/22 () 06/30/22	APRIL2022 APRIL2022 MAY2022 MAY2022 JUNE2022 JUNE2022	DEBORAH PEDRO - APRIL PHONE GREGORY SMITH - APRIL PHONE DEBORAH PEDRO - MAY PHONE GREGORY SMITH - MAY PHONE DEBORAH PEDRO - JUNE PHONE GREGORY SMITH - JUNE PHONE	\$100.00 \$100.00 \$100.00 \$100.00 \$100.00 \$100.00
TELEPHONE - LRA	A TOTAL:					\$600.00
550.4200.00	SUPPI 24049 AP 24165 AP 24241 AP	JES - LRA 576340 580316 582497	() 04/22/22 () 05/22/22 () 06/21/22	4/22/22 5/22/22 6/21/22	VISA 8246** - 8246: OFFICE SUPPLIES VISA 8246** - 8246: OFFICE SUPPLIES VISA 8246** - 8246: SUPPLIES & CLOUD STORAGE	\$64.10 \$281.86 \$91.15
SUPPLIES - LRA 1		002.0.	() 00/2 //22	0/2 1/22	N.S. 52.50	\$437.11
555.4200.00 LEGAL - LRA TOT	24165 AP 24165 AP 24165 AP 24298 AP 24298 AP 24297 AP	580226 580228 580230 584087 584089 584091	() 05/13/22 () 05/16/22 () 05/16/22 () 05/30/22 () 05/30/22 () 06/30/22	1734478 1735317 1735319 3301404 3301406 3304214	SCHWABE, WILLIAMSON & WYATT - Umatilla Army Depot Acquisition SCHWABE, WILLIAMSON & WYATT - Umatilla Army Depot Acquisition SCHWABE, WILLIAMSON & WYATT - Umatilla Army Depot Acquisition SCHWABE, WILLIAMSON & WYATT - Umatilla Army Depot Acquisition SCHWABE, WILLIAMSON & WYATT - Umatilla Army Depot Acquisition SCHWABE, WILLIAMSON & WYATT - Umatilla Army Depot Acquisition SCHWABE, WILLIAMSON & WYATT - Umatilla Army Depot Acquisition	\$39,513.50 \$20,391.00 \$4,680.00 \$23,041.00 \$633.50 \$20,943.00 \$109,202.00
570.4200.00	24049 AP 24049 AP 24138 AP 24138 AP 24241 AP 24245 AP 24241 AP 24241 AP	576307 576315 579165 579201 582498 582562 582244 582395	() 04/30/22 () 04/30/22 () 05/31/22 () 05/31/22 () 06/21/22 () 06/21/22 () 06/28/22 () 06/30/22	4/30/22 4/30/22 5/30/22 5/30/22 6/21/22 6/21/22 3821 6/30/22	DEBORAH PEDRO - REIMB. Depot tour, CDA board mtg, Umatilla chamber luncheon GREGORY SMITH - REIMB. Depot tour, CDA board mtg, Umatilla chamber luncheon DEBORAH PEDRO - REIMB. depot tours, chamber mtg, water mtg GREGORY SMITH - REIMB. TC Energy Mtg, Tri Cities Dev.Mtg, Water Mtg VISA 8246** - 8246: DEPARTMENT OF DEFENSE CONF.REGISTRATION VISA 6348** - 6348: travel exp. Project Visit Nikola/TC Energy BOARDMAN CHAMBER OF COMMERCE - Mileage - Debbie DEBORAH PEDRO - REIMB. Mileage chamber mtg	\$106.47 \$106.47 \$93.01 \$70.78 \$595.00 \$2,432.59 \$15.00 \$50.31
TRAVEL - LRA TO	24241 AP TAL:	582441	() 06/30/22	6/30/22	GREGORY SMITH - REIMB.: TRAVEL EXP.	\$61.70 \$3,531.33
580.4200.00 DUES & SUBSCRI	24242 AP	582242	RIPTIONS - LRA () 05/19/22	MS22-306075	ASSOCIATION OF DEFENSE COMM MEMBERSHIP DUES	\$450.00 \$450.00
594.4200.00		EXPENSE	E - LRA			
LEASE EXPENSE	24177 G 24178 G 24179 G	580763 580765 580767	() 04/30/22 () 05/31/22 () 06/30/22		LRA Lease LRA Lease LRA Lease	\$2,906.83 \$2,906.83 \$2,906.83 \$8,720.49
TOTAL OF LEDGE	ER:					\$214,429.41
					Grant reimbursement Request	\$192,986.47
					Match - Port of Morrow Match - Port of Umatilla Match - Morrow County Match - Umatilla County Match - CTUIR	\$4,288.59 \$4,288.59 \$4,288.59 \$4,288.59 \$4,288.59

\$4,288.59 \$214,429.42

AGREEMENT

BETWEEN

UNITED STATES DEPARTMENT OF THE ARMY

AND

THE COLUMBIA DEVELOPMENT AUTHORITY

FOR

THE ECONOMIC DEVELOPMENT CONVEYANCE

OF

A PORTION OF THE FORMER UMATILLA CHEMICAL DEPOT HERMISTON, OREGON

TABLE OF CONTENTS

Article 1.	Definitions	5-7
Article 2.	Agreement to Acquire and Convey	7-8
Article 3.	Consideration and Payment Terms	8
Article 4.	Settlement, Closing Costs, and Recordation	9
Article 5.	Reinvestment Requirements	10-12
Article 6.	Interest, Penalties, and Administrative Costs	12-13
Article 7.	Maintenance	13
Article 8.	Risk of Loss	14
Article 9.	Environmental Provisions	14
Article 10.	Default and Termination	15
Article 11.	Notices	15-17
Article 12.	Non-Discrimination Covenant	17
Article 13.	Dispute Resolution	17-18
Article 14.	Severability	18
Article 15.	Anti-Deficiency Act	18
Article 16.	Authority Representations	18
Article 17.	Protection of Historic Property	18
Article 18.	"As Is" Condition	19
Article 19.	Merger	20
Article 20.	Amendment	20
Article 21.	Waiver	20
Article 22.	Covenant Against Contingent Fees	20
Article 23.	Officials Not To Benefit	21
Article 24.	No Partnership or Joint Venture	21
Article 25.	Headings	21
Article 26.	Assignment	21
	Counterparts	
Article 28.	Governing Law	22
Article 29.	Reservation of Rights, Jurisdiction, and Venue	22
Article 30.	Survival	22
Signature	S	23

LIST OF EXHIBITS

Exhibit A Exhibit A-1	Legal Descriptions of Parcel 1 and Parcel 2 Map of Parcel 1 and 2
Exhibit B	Form of Deed for Parcel 1 and Parcel 2
Exhibit C	Description of Existing Easements
Exhibit D	Description of Army Reserved Easements
Exhibit E	Memorandum of Agreement between Oregon Military Department and
	Columbia Development Authority (Water Rights)
Exhibit F	Amended Historic Preservation Programmatic Agreement
Exhibit G	List of Permits
Exhibit H	Annual Financial Statements Format
Exhibit I	Army-CDA Interim Lease
Exhibit J	Easement and Equitable Servitude
Exhibit K	Memorandum of Agreement between Columbia Development Authority and Confederated Tribes of the Umatilla Indian Reservation (Wildlife Habitat)

THIS AGREEMENT ("Agreement") is made and entered into by and between the Department of the Army ("Army"), acting by and through the Deputy Assistant Secretary of the Army (Installations, Housing and Partnerships), and the Columbia Development Authority, organized and existing as provided by the terms and provisions of an intergovernmental agreement dated May 15, 1995, as amended and restated, between the County of Morrow and the County of Umatilla, both political subdivisions of the State of Oregon, the Port of Morrow and the Port of Umatilla, both port districts and municipal corporations of the State of Oregon, and the Confederated Tribes of the Umatilla Indian Reservation, a federally recognized Indian Tribe, whose mailing address is P.O. Box 200, Boardman, Oregon 97818, in its capacity as the designated Local Redevelopment Authority (hereinafter referred to as the "CDA") (individually each a "Party" and collectively the "Parties") as of the date of the last signature of a Party affixed hereto ("Effective Date").

RECITALS:

WHEREAS, the United States of America is the owner of certain real property, improvements, and related personal property, located in Umatilla County and Morrow County, Oregon and commonly referred to as the former Umatilla Chemical Depot or UMCD ("Installation"); and

WHEREAS, at the time it enacted section 2846 of Public Law 108-375 (National Defense Authorization Act for Fiscal Year 2005), Congress determined that parcels of real property within the boundaries of the Installation that were previously withdrawn from the public domain were no longer suitable for return to the public domain and should remain under the administrative jurisdiction of the Secretary of the Army; and

WHEREAS, by enactment of section 2846 of Public Law 108-375 (National Defense Authorization Act for Fiscal Year 2005), Congress further required that the Secretary combine the real property within the boundaries of the Installation with other real property comprising the Umatilla Chemical Depot for purposes of their management and disposal pursuant to title II of the Defense Authorization Amendments and Base Closure and Realignment Act of 1988 (Public Law 100–526; 10 U.S.C. 2687 note) and other applicable law; and

WHEREAS, the Installation was closed on July 17, 2012 pursuant to and in accordance with the Defense Base Closure and Realignment Act of 1990 (part A of title XXIX of Pub. L. No. 101-510; 10 U.S.C. § 2687 note), as amended, and section 2703 of the National Defense Authorization Act for Fiscal Year 2012 (Public Law 112-81)

(collectively, "Act"); and

WHEREAS, the Umatilla Army Depot Reuse Authority (UMADRA) was initially organized as a planning LRA in the late 1980's by appointment of the Oregon Governor in anticipation of base closure, was later legally established as an Oregon Section 190 intergovernmental entity in 1995 under Oregon Law ORS 190.003 to ORS 190.085 and ORS 190.110, which was re-named the Columbia Development Authority through a restated and amended intergovernmental agreement in 2014; and

WHEREAS, the final Redevelopment Plan developed by the UMADRA dated August 6, 2010, with supplemental information dated August 16, 2010, was approved by the Department of Housing and Urban Development (HUD) on October 27, 2010 and is in compliance with the requirements of the Act and implementing regulations at 24 C.F.R. Part 586; and

WHEREAS, the Director of the Office of Economic Adjustment, on behalf of the Secretary of Defense, issued a letter dated September 17, 2014 recognizing the newly reorganized Columbia Development Authority (CDA) as the implementation local redevelopment authority for the purpose of executing the Redevelopment Plan for a 9,539.44 acre portion of the installation in accordance with the Act and implementing regulations at 32 C.F.R. § 174.9; and

WHEREAS, the CDA Board of Directors submitted its final EDC application dated February 20, 2015 for the economic development conveyance ("EDC") of the Property as herein defined, including related personal property, and;

WHEREAS, the CDA and Confederated Tribes of the Umatilla Indian Reservation (CTUIR) executed an Agreement on July 31, 2019 (Exhibit K) to transfer and manage certain respective portions of the area designated in the Redevelopment Plan as the "Wildlife Refuge" for the purpose of preservation and restoration of the natural shrub-steppe habitat and wildlife habitat resources, in accordance with applicable laws and regulations, including the Umatilla Depot Wildlife Refuge as zoned by Umatilla and Morrow counties; and

WHEREAS, the Army approved CDA's EDC application for 9,539.44 acres of the installation, together with certain Related Personal Property, by letter to the CDA dated February 18, 2022.

NOW, THEREFORE, in consideration of the mutual promises contained in this Agreement and other good and valuable consideration, the sufficiency of which is

hereby acknowledged, the Parties hereto, intending to be legally bound, agree as follows:

ARTICLE 1. DEFINITIONS

As used in this Agreement, unless the context otherwise requires or unless otherwise expressly provided, the following terms shall have the following meanings:

"Act" shall mean the Defense Base Closure and Realignment Act of 1990 (part A of title XXIX of Pub. L. No. 101-510; 10 U.S.C. § 2687 note), as amended, together with section 2703 of the National Defense Authorization Act for Fiscal Year 2012 (Public Law 112-81).

"<u>Army</u>" shall mean the Department of the Army acting by and through the Deputy Assistant Secretary of the Army (Installations, Housing and Partnerships).

"CERCLA" shall mean the Comprehensive Environmental Response, Compensation, and Liability Act of 1980, as amended (42 U.S.C. § 9601 et seq.).

"Closing" shall mean, with respect to a Parcel, the settlement and conveyance of such Parcel in accordance with the terms and provisions of this Agreement.

"Closing Date" shall mean, with respect to a Parcel, the date on which the Closing occurs for such Parcel.

"Columbia Development Authority" or "CDA" shall mean that entity which in its capacity as the designated local redevelopment authority is authorized to accept the Property from Army under state laws and the Act.

"Economic Development Conveyance" or "EDC" shall mean a conveyance of real and personal property for purposes of job generation as authorized by section 2905(b)(4) of the Act and the implementing regulations at 32 C.F.R. § 174.9.

"Finding of Suitability to Transfer" or "FOST" shall mean the document, including any amendments thereto, required by Army Regulation 200-1 evidencing the Army's determination that real property is environmentally suitable for transfer by deed under CERCLA §120(h). A FOST must demonstrate that either the property is uncontaminated or that all necessary remediation has been completed or is in place and operating properly and successfully.

"Installation" shall mean the former Umatilla Chemical Depot located in Umatilla County

and Morrow County, OR.

"Parcel" shall mean either Parcel 1 or Parcel 2, individually, as the context may require.

"Parcel 1" shall mean the real property located at the Installation totaling 9,511.37 acres, together with all improvements, structures, appurtenances, utilities, and infrastructure located thereon, including Related Personal Property (as defined below) located thereon, more particularly described in **Exhibit A and Exhibit A-1** attached hereto and made a part hereof.

"Parcel 2" shall mean the real property located at the Installation totaling 28.07 acres, together with all improvements, structures, appurtenances, utilities, and infrastructure located thereon, including Related Personal Property (as defined below) located thereon, more particularly described in **Exhibit A and Exhibit A-1** attached hereto and made a part hereof.

"Property" shall mean collectively, Parcel 1 and Parcel 2.

"Reinvestment Period" shall mean the period beginning on the Closing Date for Parcel 1 and continuing for a period of seven (7) years after the Closing Date for Parcel 2.

"Related Personal Property" shall mean the personal property of the United States of America located on a Parcel to be conveyed to the CDA that is an integral part of, related to, designed for, or specially adapted to the functional use of the Property, the removal of which would significantly diminish the economic value of the Property, or as determined by the Army to be related to the Property.

ARTICLE 2. AGREEMENT TO ACQUIRE AND CONVEY

- 2.1. The Army agrees to convey the Property to the CDA, and the CDA agrees to accept the said conveyance, pursuant to the terms and conditions of this Agreement.
- 2.2. The Army shall convey each Parcel to the CDA by one or more deeds without warranty (each, a "**Deed**" and, collectively, the "**Deeds**") substantially similar in form to that described in "**Exhibit B**", attached hereto and made a part hereof, in each case following execution of a Finding of Suitability of Transfer (FOST). The Closing for each Parcel, which each may include more than one lawful unit of land, shall occur on a date, place and time that is mutually agreeable to the Parties, but not more than sixty (60) calendar days following a) Army's delivery of a Deed or Deeds for such Parcel to the CDA, for signature, in acceptable form and substance to CDA; b) confirmation by the CDA that the Army's conveyance of each Parcel will be of a

lawful unit(s) of land. At Closing the Army shall deliver the applicable Deed or Deeds in final form for execution by the CDA along with any other documents which the Army has agreed to provide to CDA for the title company to record such Deed(s) and issue a standard coverage owner's policy of title insurance with respect to the applicable Parcel (collectively, the "Closing Documents").

- 2.3. The Army shall convey the Property to the CDA subject to the division of water rights as described in the Memorandum of Agreement between the Oregon Military Department (OMD) and Columbia Development Authority (CDA) executed 25-26 Jul 2016, "Exhibit E Memorandum of Agreement Between OMD and CDA." The Army will convey the water rights for Wells 4 and 5 together with the Property, subject to reserved Army rights for temporary access and use as specified in paragraph 2.4.ii, below. Water rights allocated to CDA in Exhibit E which are associated with wells that are not located on the Property (i.e. wells other than Wells 4 and 5) are subject to approval by Oregon Water Resources Department (OWRD) of a CDA request for a change in point of appropriation for new or additional wells and/or for a change in place of use to be located on the Property.
- 2.4. The Conveyance of the Property to the CDA shall be subject to the following:
 - i. All valid and existing easements and rights-of-ways including, but not limited to rights-of-ways for railroads, highways, pipelines, and public utilities, if any, whether of public record or not including but not limited to, easements for utility purposes as described in "Exhibit C Description of Existing Easements."
 - ii. Perpetual and assignable non-exclusive easements and temporary and assignable rights-of-ways to be retained by the Army for a period of up to seven (7) years for continued access to existing roads, rail, potable water, waste water, storm water infrastructure, and other utilities as more particularly described in "Exhibit D
 - Description of Army Reserved Easements." These easements will in part support Army National Guard activities on adjacent land.
 - iii. Mineral interests retained by the U.S. Department of the Interior, Bureau of Land Management, as further defined within the legal descriptions set forth at **Exhibit A**.
- 2.5. The Army agrees to cooperate with the CDA in its efforts to obtain governmental permits and approvals related to, and necessary for, the Army's

conveyance of the Property as described in "Exhibit G – List of Permits", but shall not be required to expend any funds to effect such transfers. All costs and expenses associated with obtaining such permits and approvals shall be the sole responsibility of the CDA.

ARTICLE 3. CONSIDERATION AND PAYMENT TERMS

- 3.1. For and in consideration of the economic development conveyance of the Property to the CDA, the CDA agrees to pay the Army **one million dollars** (\$1,000,000.00) (the "Consideration") for the Property in accordance with the terms and provisions of Section 4.2.
- 3.2. As part of the consideration for the Property, the CDA shall prepare, or cause to be prepared, at its sole expense, such surveys, boundary markers, partitions, boundary line adjustments, and legal descriptions of the Property as may be required for the Army to convey the Property and meet all requirements for deed recordation in the county land records and conveyance of a "lawfully established unit of land" as defined by ORS 92.101(3)(a).
- 3.3. Payment made to the Army shall be made by wire or electronic funds transfer or cashier's check in accordance with instructions to be provided by the Army, provided that such instructions shall comply with all requirements of the Escrow Agent (defined below).
- 3.4. The CDA shall be responsible for any costs associated with legally binding agreements for homeless assistance purposes or other costs related to redevelopment of the Property. These costs do not affect payments due to the Army as described in Section 3.1, above.

ARTICLE 4. SETTLEMENT, CLOSING COSTS, AND RECORDATION

4.1. The Parties shall agree upon a date, time and place for each Closing, which in each case shall be no more than sixty (60) calendar days following (a) Army's delivery of a Deed(s) for the applicable Parcel to CDA for signature, which Deed(s) shall be in a form and substance acceptable to CDA, and (b) CDA's determination that the Army's conveyance will be of a lawful unit(s) of land. At CDA's election and at CDA's sole cost and expense, the Closing shall occur via an escrow established with CDA's title company (the "Escrow"; such title company is referred to herein as the "Escrow Agent"). The Army shall have the right to approve the escrow instructions, provided, however, that such approval shall not be unreasonably withheld, conditioned or

delayed.

- 4.2. The consideration specified in paragraph 3.1 shall be paid in full at Closing for Parcel 1. On the applicable Closing Date, following execution of the applicable Deed by the CDA, and CDA's deposit of the Consideration into Escrow for disbursement to the Army upon Closing for Parcel 1, the Army shall then execute, acknowledge and deliver to Escrow Agent the executed and acknowledged Deed for the EDC of the applicable Parcel and any other Closing Documents. The CDA shall accept delivery of said Deed and other Closing Documents, and shall thereafter direct the Escrow Agent to disburse the Consideration to the Army for Parcel 1 Closing.
- 4.3. The CDA shall instruct the Escrow Agent to record (or cause to be recorded) each Deed and any related affidavits required by Oregon law in the county or counties in which the property therein is located, at its sole expense within fourteen (14) calendar days of the applicable Closing Date. The CDA shall provide a copy of the recorded Deeds and affidavits to the Army at no cost to the Army. The Parties intend that the obligations of this paragraph shall survive Closing.
- 4.4. The CDA shall be responsible for procuring any title insurance it may require for the Property at its sole expense. The Army shall cooperate with the CDA or its authorized agent in the effort CDA may undertake to determine the status of title to the Property and Army shall permit the examination of any documents in the Army's possession relating to title to the Property, and shall execute any customary affidavits, assurances, or other documents required by the Escrow Agent in order to issue an owner's policy of title insurance to CDA at Closing, in each case in a form acceptable to the Army.
- 4.5. The CDA shall be solely responsible for real estate transfer taxes, recording fees, and escrow fees, if any, associated with the conveyance of the Property or portions thereof to the CDA. Any costs incurred by the Army for work performed (whether directly by the Army or by contract with a third party on the Army's behalf) in conjunction with the conveyance of the Property shall be borne by the Army.

4.6. The delivery at Closing by the Army of the executed and acknowledged Deeds and Closing Documents conveying the Property to the CDA, shall be deemed full performance by the Army of its obligations hereunder with respect to the Property conveyed thereby, except for any continuing obligations of the Army provided for in the said Deeds, under section 120(h) of CERCLA, as amended, or any other applicable statutory obligations of the Army.

ARTICLE 5. REINVESTMENT REQUIREMENTS

- 5.1. In accordance with the Act, the CDA agrees that all proceeds from the sale, lease, or equivalent use of the Property, or any portion thereof, received by CDA during the Reinvestment Period shall be reinvested to support the economic redevelopment of, or related to, the Property conveyed to the CDA under the EDC. The use of such proceeds to pay for or offset the costs of public investment on, or related to, the Property for the following purposes shall be considered a use to support the economic redevelopment of, or related to, the Property:
 - a. Road construction;
 - b. Transportation management facilities;
 - c. Storm and sanitary sewer construction;
 - d. Police and fire protection facilities and other public facilities;
 - e. Utility construction;
 - f. Building rehabilitation;
 - g. Historic property preservation;
 - h. Pollution prevention equipment or facilities;
 - i. Demolition;
 - j. Disposal of hazardous materials and hazardous waste generated by demolition;
 - k. Landscaping, grading, and other site or public improvements;

- I. Planning for or the marketing of the redevelopment and reuse of the Installation;
- 5.2. Other expenditures that are directly related to those listed in Section 5.01, above, may also be considered allowable uses of the proceeds. In order for such an expenditure to be considered an allowable use of the proceeds, it must be directly related to one or more of those listed in Section 5.01, above, and directly benefit the CDA's economic redevelopment and long-term job generation efforts for the Property. In any dispute on this issue, the CDA shall bear the burden of proof. At any time, the CDA may request the opinion of the Army as to whether a proposed expenditure would constitute an allowable use of the proceeds and the Army shall provide such written opinion within ninety (90) days of receipt of any such written request from the CDA.
- 5.3. Within one-hundred and twenty (120) calendar days of the end of the CDA's fiscal year in which the Closing for Parcel 1 occurs, and for each calendar year thereafter through the calendar year in which the Reinvestment Period ends, the CDA shall submit annual financial statements to the Army, certified by an independent certified public accountant ("CPA"), that account for all proceeds received by the CDA from the sale, lease, or equivalent use of the Property and the reinvestment of such proceeds during that calendar year of the Reinvestment Period. The CPA's audit report shall express an opinion on the financial position of the CDA, the results of its operations, and whether the financial statements are presented fairly in all material respects, in conformity with generally accepted accounting principles.
- 5.4. The annual financial statements required in Section 5.04, above, shall include therein or as supplemental statements a breakdown of gross and net revenues and expenditures of all proceeds from the sale, lease, or equivalent use of the Property. Expenditures shall be divided into the twelve (12) categories of investment specified in Section 5.01, above. In addition, the CDA shall include in the notes to the financial statements, or through supplemental schedules, explanations of the sources of revenues and expenditures, and the terms of any financing, including bonds or other debt instruments, used to finance the purchase of the Property and/or its future plans for redeveloping the Property.
- 5.5. The annual financial statements required by this Article shall be provided to the Army in the format specified in "Exhibit H Annual Financial Statement Format", attached hereto and made a part hereof. At any time during the Army's review of the financial statements, the CDA shall provide the Army with any additional information related to receipts and expenditures which may be reasonably required by the Army to assist it in its review. Any such request by Army shall be made to the CDA in writing. The CDA shall have no more than ninety (90) calendar days from the date of receipt of

any such request to respond. The Army shall have the right to perform annual audits of the records and accounts of the CDA in order to ensure compliance with this Article.

- 5.6. Within one-hundred and eighty (180) calendar days following the Army's receipt of the CDA's financial statements, the Army shall notify the CDA of any objections it may have to the CDA's use of any portion of the proceeds, specifying the amount at issue and detailing the Army's objection to its use. The CDA will have ninety (90) calendar days from receipt of any such objections to provide additional information and/or responses to Army in writing. The Army shall then have ninety (90) calendar days from receipt of such additional information and/or responses to issue the Army's determination on the issue, which shall be provided to the CDA in writing and shall be subject to the dispute resolution process provided in Article 13 hereof.
- 5.7. Pursuant to the Act, the CDA understands and agrees that any proceeds held or controlled by the CDA at the end of the CDA's fiscal year within which the Reinvestment Period expires, which have not been expended or obligated for one of the twelve (12) categories of allowable investment specified in Section 5.01, above, or as otherwise determined allowable by the Army in accordance with Section 5.02, above, shall be remitted to the Army within 60 calendar days following the end of the CDA's fiscal year.

ARTICLE 6. INTEREST, PENALTIES AND ADMINISTRATIVE COSTS

- 6.1. All amounts owed to the Army under this Agreement must be paid by the date due in order to avoid the imposition of interest, penalties, and administrative charges under the Debt Collection Act of 1982 (31 U.S.C. § 3717) and implementing regulations at 31 C.F.R. § 901.9.
- 6.2. The Army shall impose an interest charge at the "Current Value of Funds Rate" published by the U.S. Department of the Treasury on any amount owed to the Army hereunder that is delinquent. Interest shall accrue from the date of delinquency until the amount is paid in full. The Army shall waive interest charges on any portion of the delinquent amount if paid within thirty (30) days of the date of delinquency. The Army shall not charge interest on penalties or administrative costs.
- 6.3. The Army shall impose an administrative charge to cover the costs of collecting any amount due hereunder that is delinquent. The Army shall calculate administrative charges as the actual costs incurred for the delinquent amount. The Army shall waive the collection of administrative costs on any portion of the delinquent amount if paid within thirty (30) days of the date of delinquency.

- 6.4. The Army shall impose a penalty charge of six percent (6%) per annum of any amount due hereunder (principal plus interest and administrative charges) that is more than ninety (90) days delinquent. The said penalty shall accrue from the date of delinquency and shall continue to accrue until the amount is paid in full.
- 6.5. All partial payments received by the Army shall be applied first to any contingency fees added to the debt, second to outstanding penalties, third to administrative charges other than contingency fees, fourth to interest, and last to principal. For purposes of this paragraph, "contingency fees" are administrative costs resulting from fees paid by the Army to other Federal agencies or to private collection contractors for collection services rendered when the fees are paid from the amounts collected from the CDA.

ARTICLE 7. MAINTENANCE AND UTILITY SYSTEMS

- 7.1. The Army shall maintain and repair the Property in accordance with the provisions of 32 C.F.R. § 174.14 at its sole expense, subject to the availability of funds, until such time as the Property is conveyed to CDA, subject to CDA responsibility for protection and maintenance of portions of the Property currently leased to CDA by Department of the Army, Lease No. DACA67-1-20-40 (see "Exhibit I Army-CDA Interim Lease").
- 7.2. The Army shall convey all right, title and interest of the United States of America in and to all utility systems located on the Property to the CDA with the land, including electrical, optical fiber, natural gas, potable water, industrial and sanitary sewers, treatment plants, and storm water systems, on the Closing Date as described in "Exhibit B". The CDA shall be solely responsible for the cost of all utility services on the Property as of the date of Closing except that Army shall remain responsible for utility costs associated with its continued operation and maintenance of the Pump & Treat system as described and identified in the U.S. Army Base Realignment and Closure 2005, Environmental Condition of Property Report Update, Umatilla Chemical Depot dated December 02, 2021, subject to the availability of appropriated funds for such purposes.
- **7.3.** The Army shall reserve to the United States certain assignable easements for the purpose of allowing Army, or its assignee, continued access to and use of portions of the Property conveyed to CDA, as set forth in "Exhibit D Description of Army Reserved Easements."

ARTICLE 8. RISK OF LOSS

- 8.1. The Army shall take reasonable measures to ensure that the Property is protected in accordance with applicable Federal regulations prior to conveyance to the CDA.
- 8.2. The Army shall have no obligation to repair, replace, demolish, or remove any portion of the Property damaged or destroyed prior to conveyance to the CDA hereunder.
- 8.3. The Parties hereby agree that any damage or destruction of a portion of the Property shall not otherwise affect the Parties' rights and responsibilities with regard to the remaining portions of the Property under this Agreement.

ARTICLE 9. ENVIRONMENTAL PROVISIONS

- 9.1. The Army assessed, determined, and documented the environmental condition of the Property in the *U.S. Army Base Realignment and Closure 2005, Environmental Condition of Property Report Update, Umatilla Chemical Depot,* dated June 2010, *ECP Update dated December 01, 2021*. The CDA hereby acknowledges that it has received and reviewed said report and the said updates thereto.
- 9.2. The CDA hereby acknowledges that it has received and reviewed the Final Environmental Assessment (EA) for Closure, Disposal and Reuse of the Umatilla Chemical Depot, and Finding of No Significant Impact (FONSI), dated August 2016 and November 2021 respectively, and represents to the Army that the CDA's intended use of the Property is consistent with the uses analyzed in the said EA.
- 9.3. The Army will execute a Finding of Suitability to Transfer (FOST) prior to Closing on the respective Parcel for the Property. At Closing, the CDA will acknowledge that it has received and reviewed the FOST for the respective Parcel.
- 9.4 The Deeds shall contain such notices, covenants, restrictions, warranties and reservations of access, pursuant to CERCLA and other applicable laws, regulations and policies as the Army determines are required for the protection of human health and the environment, in addition to those described in Article 2. The other closing documents will include but may not be limited to an **Easement and Equitable Servitude** substantially in the form of **Exhibit J**, to be executed by the Army and the Oregon DEQ.

ARTICLE 10. DEFAULT AND TERMINATION

- 10.1. Subject to Section 10.02, the Army may, in its sole discretion, terminate this Agreement if:
 - a. The CDA fails to maintain its status as the local redevelopment authority approved by the Department of Defense, Office of Local Defense Community Cooperation; or
 - b. The CDA breaches its closing obligations set forth in Article 2, 3 and 4 above.
- 10.2. In the event a Party hereto fails to observe or perform any of its obligations under this Agreement, other than the obligation of the CDA to make timely payment to the Army as set forth in Section 3.01, above, after having been provided written notice of such failure and failing to cure the default within ninety (90) calendar days of the date of receipt of such notice, the other Party shall be entitled to terminate this Agreement and, notwithstanding such termination, exercise any and all of the remedies for breach which are provided for herein as well as any other remedies to which the Party is entitled at law or in equity; provided, however, that if such a default occurs which cannot be remedied within ninety (90) calendar days, the other Party shall afford such additional time as may reasonably be required to cure such default if the defaulting Party proceeds with reasonable diligence to cure same.
- 10.3. Any termination of this Agreement shall have no effect on the continuing obligations of the Parties as provided for in Article 5 of this Agreement, or contained in any deed or other document that may have been executed by the Parties pursuant to this Agreement. In the event of a termination of this Agreement, the Army shall not be required to return any monies already paid to it by the CDA under this Agreement.

ARTICLE 11. NOTICES

11.1. Any notice, request, demand, instruction or other document required or permitted to be given or served under this Agreement shall be in writing and shall be deemed sufficiently served when delivered by hand if a receipt is obtained therefrom, or when actually received if delivered by mail or facsimile, and if delivered by mail shall be mailed registered or certified first class mail, return receipt requested, postage pre-paid, and in all cases shall be addressed as follows:

If to the CDA: Attn: Gregory Smith, Executive Director

Columbia Development

Authority Two Marine Drive

P.O. Box 200

Boardman, OR 97818

with a copy to: Attn: Jim Doherty

Chairman, Columbia Development Authority

P.O. Box 788

Heppner, OR 97836

with a copy to: Attn: Kim Puzey

Vice Chairman, Columbia Development Authority

P.O. Box 879

Umatilla OR 97882

with a copy to: Attn: Elizabeth Howard

Schwabe, Williamson & Wyatt, P.C.

Attorneys at Law

1211 SW Fifth Ave., Suite 1900 Portland, OR 97204-3795

If to the Army: Attn: Thomas J. Seymour

CENWS-RE, U.S. Army Corps of Engineers

4735 E. Marginal Way South Seattle, Washington 98124-3755

with a copy to: Attn: Richard C. Ramsdell

Chief, BRAC Branch

Army Environmental Division (DAIN-ISE) Office of the Deputy Chief of Staff, G-9

Taylor Building/NC3, Suite 1400

2530 Crystal Drive Arlington, VA 22202

with a copy to: Attn: COL Joshua Davis

Chief, Army Environmental Division (DAIN- ISE)

Office of the Deputy Chief of Staff, G-9

Department of the Army

600 Army Pentagon (Suite 5C140)

Washington, DC 20310

- 11.2. Either Party may change the address to which any notice, request, demand, instruction or other document required or permitted to be given or served under this Agreement shall be delivered by providing notice of such change in accordance with this provision to the other Party at that Party's last identified address; provided, that such change of address shall not take effect until five (5) calendar days following the date of such notice.
- 11.3. Whenever under the terms of this Agreement the time for performance falls upon a Saturday, Sunday or holiday observed by the performing Party, such time for performance shall be extended to the next business day. Otherwise, all references herein to "days" shall mean "calendar days."

ARTICLE 12. NON-DISCRIMINATION COVENANT

- 12.1. The CDA covenants for itself, its successors, and assigns and every successor in interest to the Property, or any part thereof, that the CDA, and such successors and assigns shall not discriminate upon the basis of race, creed, color, religion, sex, disability, age, or national origin in the use, occupancy, sale, or lease of the Property or in their employment practices conducted thereon. This covenant shall not apply, however, to the lease or rental of a room or rooms within a family dwelling unit; nor shall it apply with respect to religion to premises used primarily for religious purposes. The United States of America shall be deemed a beneficiary of this covenant without regard to whether it remains the owner of any land or interest therein in the locality of the Property to be conveyed in accordance with this Agreement and shall have the sole right to enforce this covenant in any court of competent jurisdiction.
- 12.2. Each Deed shall contain the non-discrimination clause as set forth at 41 C.F.R. § 102-75.360.

ARTICLE 13. DISPUTE RESOLUTION

- 13.1. Notwithstanding the terms and conditions of CDA's payment obligation as described in Article 3, as a condition precedent to a Party bringing any suit for breach of this Agreement, that Party must first notify the other Party in writing of the nature of the purported breach and seek in good faith to resolve the dispute through negotiation.
- 13.2. If the Parties cannot resolve the dispute through negotiation, they may agree to a mutually acceptable method of non-binding alternative dispute resolution with a qualified third party acceptable to all Parties. Each of the Parties shall pay an equal

share of any costs for the services provided by such a third party as such costs are incurred.

13.3. The existence of a dispute shall not excuse the Parties from diligent performance of their obligations pursuant to this Agreement.

ARTICLE 14. SEVERABILITY

If any term, provision, covenant, or condition of this Agreement, or the application thereof to any person or circumstance, is held by a court of competent jurisdiction to be invalid, void, or unenforceable to any extent, the remainder of this Agreement, or the application of such term, provision, covenant, or condition to persons or circumstances other than those as to which it is held invalid, void, or unenforceable, shall not be affected thereby, and shall continue in full force and effect.

ARTICLE 15. ANTI-DEFICIENCY ACT

The Army's obligation to pay or reimburse any money under this Agreement is subject to the availability of appropriated funds and nothing in this Agreement shall be interpreted to require obligations or payments by the Army in violation of the Anti-Deficiency Act, 31 U.S.C. §§ 1341-42, 1511-19.

ARTICLE 16. AUTHORITY REPRESENTATIONS

The Parties hereby represent to each other on and as of the Effective Date of this Agreement that they have the full capacity, right, power and authority to execute, deliver, and perform this Agreement and that all required action and approvals necessary therefore have been duly taken and obtained. The Parties further represent that the individuals signing this Agreement and all other documents executed or to be executed pursuant hereto on behalf of the Parties shall be duly authorized to sign the same on their behalf and to bind the Parties thereto.

The representations and warranties set forth by each Party in this Article 16 shall survive each Closing and shall not merge with the Deeds.

ARTICLE 17. PROTECTION OF HISTORIC and CULTURAL PROPERTY

The Army, the Oregon State Historic Preservation Office, and the Advisory Council on Historic Preservation entered into a programmatic agreement in December 2013,

pursuant to review and consultation under Section 106 of the National Historic Preservation Act (NHPA) of 1966, 16 U.S.C. § 470f, and its implementing regulations, 36 C.F.R. Part 800, to govern the protection of historic and cultural properties at the Installation. Those parties subsequently determined that the programmatic agreement required an amendment pursuant to further consultation and surveys. See Exhibit F – Amendment to the Programmatic Agreement, which describes the stipulations and measures, the signatories thereto, including the Army, CDA and CTUIR who have, along with the SHPO and ACHP, collectively agreed on a comprehensive mitigation package to avoid, minimize or mitigate potential adverse effects. In addition, the Agreement between CDA and CTUIR to transfer and manage certain portions of the Property for conservation purposes will facilitate protection of the Property's historic and cultural resources, subject to and in accordance with applicable local, state and federal laws (including, without limitation, Morrow or Umatilla County zoning codes, as applicable) and the Amendment to the Programmatic Agreement. See Exhibit K.

ARTICLE 18. "AS IS" CONDITION

- 18.1. The CDA acknowledges that it has inspected, or has had the opportunity to inspect, the Property and accepts the condition and state of repair of the Property. The CDA understands and agrees that the Property shall be conveyed "as is" without any representation, warranty, or guaranty by the Army as to quantity, quality, title, character, condition, size, or kind, or that the same is in a suitable condition or fit to be used for the purposes intended by the CDA, and no claim for allowance or deduction upon such grounds shall be considered.
- 18.2. No warranties, either express or implied, are given with regard to the condition of the Property including, without limitation, whether the Property does or does not contain asbestos, lead-based paint, mold, pesticides, or radon. The CDA shall be deemed to have relied solely on its own judgment in assessing the condition of the Property including, without limitation, any asbestos, lead-based paint, mold, pesticides, radon, or other conditions. Any failure of the CDA to inspect or exercise due diligence to be fully informed as to the condition of the Property, shall not constitute grounds for any claim or demand against the Army.
- 18.3. The description of the Property and any other information provided herein with respect to the Property is based on the best information available to the Army and is believed to be correct, but an error or omission including, but not limited to, an omission of any information available to the Army shall not constitute grounds or reason for nonperformance of this Agreement or any claim by the CDA against the Army including, without limitation, any claim for allowance, refund, or deduction from the consideration to be paid to the Army.

18.4. Nothing in this Article 18 shall be construed to modify or negate any obligation of the Army under sections 120(h)(3)(A)(ii) and (B) or section 120(h)(4)(D)(ii) of CERCLA or any other applicable statutory obligations of the Army.

ARTICLE 19. MERGER

This Agreement contains the entire agreement between the Parties regarding the conveyance of the Property by the Army to the CDA and any agreement or amendment hereafter made shall not operate to change, modify, or discharge this Agreement, in whole or in part, unless that agreement or amendment is in writing and signed by the Party sought to be charged with it. All prior negotiations and any letters of intent are merged in this Agreement. There are no promises, agreements, conditions, undertakings, warranties, or representations, oral or written, expressed or implied, between the Parties, other than as set forth in this Agreement.

ARTICLE 20. AMENDMENT

This Agreement may not be amended or otherwise modified, unless by mutual, written consent and executed by the Parties hereto.

ARTICLE 21. WAIVER

No delay or omission by any Party to this Agreement in any one or more instances to exercise any right or power occurring upon any noncompliance or default by any other Party with respect to any of the terms or conditions of this Agreement, shall impair any such right or power or be construed to be a waiver or relinquishment thereof.

ARTICLE 22. COVENANT AGAINST CONTINGENT FEES

The CDA warrants that no person or selling agency has been employed or retained to solicit or secure this Agreement upon an agreement or understanding for a commission, percentage, brokerage, or contingent fee, excepting bona fide employees or bona fide established commercial or selling agencies retained by the CDA for the purpose of securing business. For breach or violation of this warranty, the Army shall have the right to annul this Agreement without liability or, in its discretion, to require the CDA to pay the full amount of such commission, percentage, brokerage, or contingent fee.

ARTICLE 23. OFFICIALS NOT TO BENEFIT

No member or delegate to Congress or Resident Commissioner shall be admitted to any share or part of this Agreement or to any benefit to arise there from. Nothing herein contained, however, shall be construed to extend to any incorporated company, if this Agreement is for the general benefit of such corporation or company.

ARTICLE 24. NO PARTNERSHIP OR JOINT VENTURE

Nothing contained in this Agreement shall make or shall be construed to make the Parties hereto joint venture partners with each other, it being understood and agreed that the only relationship between the Army and the CDA hereunder is that of seller and buyer or lessor and lessee. Nor shall anything in this Agreement render or be construed to render any Party hereto liable to any third party for debts or obligations of the other Party.

ARTICLE 25. HEADINGS

The brief headings or titles preceding each Article herein are merely for purposes of identification, convenience, and ease of reference and shall be completely disregarded in the construction of this Agreement.

ARTICLE 26. ASSIGNMENT

The CDA shall not transfer or assign its rights, interests, or obligations under this Agreement without the prior written consent of the Army, which shall not be unreasonably withheld, conditioned or delayed. The covenants, agreements, rights, and responsibilities contained in this Agreement inure to the benefit of and are binding upon the Parties hereto, their successors, and assigns. Nothing in this Agreement otherwise shall be construed as creating any rights of enforcement against any person or entity that is not a Party hereto, nor any rights, interest, or third party beneficiary status for any entity or person other than the Parties hereto.

ARTICLE 27. COUNTERPARTS

The Agreement is executed in two (2) counterparts, each of which is deemed an original of equal dignity with the other and which is deemed one and the same instrument as the other.

ARTICLE 28. GOVERNING LAW

Notwithstanding the place where this Agreement may be executed by either of the Parties, the Parties hereby agree that this Agreement and the relationship between the Parties shall be construed in accordance with and governed by Federal law; otherwise the law of the State of Oregon, shall govern.

ARTICLE 29. RESERVATION OF RIGHTS, JURISDICTION, AND VENUE

The Parties reserve unto themselves all rights and remedies to which each is entitled at law or in equity. This Agreement shall be enforceable in accordance with applicable laws and regulations in any Federal court of competent jurisdiction.

ARTICLE 30. SURVIVAL

Those provisions, obligations, and covenants of this Agreement which, by their express terms or by their operation, are intended to survive the Army's conveyance of the Property or termination of this Agreement, shall survive such conveyance of the Property or termination of this Agreement. Such provisions include, but are not limited to, Articles 3, 5 and 15.

[SIGNATURES ON THE FOLLOWING PAGE]

IN WITNESS WHEREOF, the Parties hereto have executed this Agreement.

DEPARTMENT OF THE ARMY

Date:	Ву:	Carla K. Coulson Deputy Assistant Secretary of the Army (Installations, Housing and Partnerships)
	TH	HE COLUMBIA DEVELOPMENT AUTHORITY
Date:	Ву:	
		Gregory V. Smith, Executive Director

AGREEMENT

BETWEEN

UNITED STATES DEPARTMENT OF THE ARMY

AND

THE COLUMBIA DEVELOPMENT AUTHORITY

FOR

THE ECONOMIC DEVELOPMENT CONVEYANCE

OF

A PORTION OF THE FORMER UMATILLA CHEMICAL DEPOT HERMISTON, OREGON

TABLE OF CONTENTS

Article 1.	Definitions	5-7
Article 2.	Agreement to Acquire and Convey	7-8
Article 3.	Consideration and Payment Terms	8
Article 4.	Settlement, Closing Costs, and Recordation	9
Article 5.	Reinvestment Requirements	10-12
Article 6.	Interest, Penalties, and Administrative Costs	12-13
Article 7.	Maintenance	13
Article 8.	Risk of Loss	14
Article 9.	Environmental Provisions	14
Article 10.	Default and Termination	15
Article 11.	Notices	15-17
Article 12.	Non-Discrimination Covenant	17
Article 13.	Dispute Resolution	17-18
Article 14.	Severability	18
Article 15.	Anti-Deficiency Act	18
Article 16.	Authority Representations	18
Article 17.	Protection of Historic Property	18
Article 18.	"As Is" Condition	19
Article 19.	Merger	20
Article 20.	Amendment	20
Article 21.	Waiver	20
Article 22.	Covenant Against Contingent Fees	20
Article 23.	Officials Not To Benefit	21
Article 24.	No Partnership or Joint Venture	21
Article 25.	Headings	21
Article 26.	Assignment	21
Article 27.	Counterparts	21
Article 28.	Governing Law	22
Article 29.	Reservation of Rights, Jurisdiction, and Venue	22
Article 30.	Survival	22
Signature	S	23

LIST OF EXHIBITS

Exhibit A Exhibit A-1	Legal Descriptions of Parcel 1 and Parcel 2 Map of Parcel 1 and 2
Exhibit B	Form of Deed for Parcel 1 and Parcel 2
Exhibit C	Description of Existing Easements
Exhibit D	Description of Army Reserved Easements
Exhibit E	Memorandum of Agreement between Oregon Military Department and
	Columbia Development Authority (Water Rights)
Exhibit F	Amended Historic Preservation Programmatic Agreement
Exhibit G	List of Permits
Exhibit H	Annual Financial Statements Format
Exhibit I	Army-CDA Interim Lease
Exhibit J	Easement and Equitable Servitude
Exhibit K	Memorandum of Agreement between Columbia Development Authority and Confederated Tribes of the Umatilla Indian Reservation (Wildlife Habitat)

THIS AGREEMENT ("Agreement") is made and entered into by and between the Department of the Army ("Army"), acting by and through the Deputy Assistant Secretary of the Army (Installations, Housing and Partnerships), and the Columbia Development Authority, a municipal corporation organized and existing as provided by the terms and provisions of an intergovernmental agreement dated May 15, 1995, as amended and restated, between the County of Morrow and the County of Umatilla, both political subdivisions of the State of Oregon, the Port of Morrow and the Port of Umatilla, both port districts and municipal corporations of the State of Oregon, and the Confederated Tribes of the Umatilla Indian Reservation, a federally recognized Indian Tribe, whose mailing address is P.O. Box 200, Boardman, Oregon 97818, in its capacity as the designated Local Redevelopment Authority (hereinafter referred to as the "CDA") (individually each a "Party" and collectively the "Parties") as of the date of the last signature of a Party affixed hereto ("Effective Date").

RECITALS:

WHEREAS, the United States of America is the owner of certain real property, improvements, and related personal property, located in Umatilla County and Morrow County, Oregon and commonly referred to as the former Umatilla Chemical Depot or UMCD ("Installation"); and

WHEREAS, by enactment of at the time it enacted section 2846 of Public Law 108-375 (National Defense Authorization Act for Fiscal Year 2005), Congress determined that parcels of real property within the boundaries of the Installation that were previously withdrawn from the public domain are were no longer suitable for return to the public domain and shall should remain under the administrative jurisdiction of the Secretary of the Army; and

WHEREAS, by enactment of section 2846 of Public Law 108-375 (National Defense Authorization Act for Fiscal Year 2005), Congress further required that the Secretary combine the real property within the boundaries of the Installation with other real property comprising the Umatilla Chemical Depot for purposes of their management and disposal pursuant to title II of the Defense Authorization Amendments and Base Closure and Realignment Act of 1988 (Public Law 100–526; 10 U.S.C. 2687 note) and other applicable law; and

WHEREAS, the Installation was closed on July 17, 2012 pursuant to and in accordance with the Defense Base Closure and Realignment Act of 1990 (part A of title XXIX of Pub. L. No. 101-510; 10 U.S.C. § 2687 note), as amended, and section 2703 of the National Defense Authorization Act for Fiscal Year 2012 (Public Law 112-81)

(collectively, "Act"); and

WHEREAS, the Umatilla Army Depot Reuse Authority (UMADRA) was initially organized as a planning LRA in the late 1980's by appointment of the Oregon Governor in anticipation of base closure, was later legally established as an Oregon Section 190 intergovernmental organization in 1996 entity in 1995 under Oregon Law ORS 190.003-190.110 to ORS 190.085 and ORS 190.110, which was re-named the Columbia Development Authority through a restated and amended intergovernmental agreement in 2014; and

WHEREAS, the final Redevelopment Plan developed by the UMADRA dated August 6, 2010, with supplemental information dated August 16, 2010, was approved by the Department of Housing and Urban Development (HUD) on October 27, 2010 and is in compliance with the requirements of the Act and implementing regulations at 24 C.F.R. Part 586; and

WHEREAS, the Director of the Office of Economic Adjustment, on behalf of the Secretary of Defense, issued a letter dated September 17, 2014 recognizing the newly reorganized Columbia Development Authority (CDA) as the implementation local redevelopment authority for the purpose of executing the Redevelopment Plan for a 9,539.44 acre portion of the installation in accordance with the Act and implementing regulations at 32 C.F.R. § 174.9; and

WHEREAS, the CDA Board of Directors submitted its final EDC application dated February 20, 2015 for the economic development conveyance ("EDC") of the Property as herein defined, including related personal property, and;

WHEREAS, the CDA and Confederated Tribes of the Umatilla Indian Reservation (CTUIR) executed an Agreement on July 31, 2019 (Exhibit K) to transfer and manage certain respective portions of the area designated in the Redevelopment Plan as the "Wildlife Refuge" for the purpose of preservation and restoration of the natural shrub-steppe habitat and wildlife habitat resources, in accordance with applicable laws and regulations, including the Umatilla Depot Wildlife Refuge as zoned by Umatilla and Morrow counties; and

WHEREAS, the Army approved CDA's EDC application for 9,539.44 acres of the installation, together with certain Related Personal Property, by letter to the CDA dated February 18, 2022.

NOW, THEREFORE, in consideration of the mutual promises contained in this

Agreement and other good and valuable consideration, the sufficiency of which is hereby acknowledged, the Parties hereto, intending to be legally bound, agree as follows:

ARTICLE 1. DEFINITIONS

As used in this Agreement, unless the context otherwise requires or unless otherwise expressly provided, the following terms shall have the following meanings:

"Act" shall mean the Defense Base Closure and Realignment Act of 1990 (part A of title XXIX of Pub. L. No. 101-510; 10 U.S.C. § 2687 note), as amended, together with section 2703 of the National Defense Authorization Act for Fiscal Year 2012 (Public Law 112-81).

"Army" shall mean the Department of the Army acting by and through the Deputy Assistant Secretary of the Army (Installations, Housing and Partnerships).

"CERCLA" shall mean the Comprehensive Environmental Response, Compensation, and Liability Act of 1980, as amended (42 U.S.C. § 9601 et seq.).

"Closing" shall mean, with respect to a Parcel, the settlement and conveyance of such Parcel in accordance with the terms and provisions of this Agreement.

"Closing Date" shall mean, with respect to a Parcel, the date on which the Closing occurs for such Parcel.

"Columbia Development Authority" or "CDA" shall mean that entity which in its capacity as the designated local redevelopment authority is authorized to accept the Property from Army under state laws and the Act.

"Economic Development Conveyance" or "EDC" shall mean a conveyance of real and personal property for purposes of job generation as authorized by section 2905(b)(4) of the Act and the implementing regulations at 32 C.F.R. § 174.9.

"Finding of Suitability to Transfer" or "FOST" shall mean the document, including any amendments thereto, required by Army Regulation 200-1 evidencing the Army's determination that real property is environmentally suitable for transfer by deed under CERCLA §120(h). A FOST must demonstrate that either the property is uncontaminated or that all necessary remediation has been completed or is in place and operating properly and successfully.

"Installation" shall mean the former Umatilla Chemical Depot located in Umatilla County and Morrow County, OR.

"Parcel" shall mean either Parcel 1 or Parcel 2, individually, as the context may require.

"Parcel 1" shall mean the real property located at the Installation totaling 9,511.37 acres, together with all improvements, structures, appurtenances, utilities, and infrastructure located thereon, including Related Personal Property (as defined below) located thereon, more particularly described in **Exhibit A and Exhibit A-1** attached hereto and made a part hereof.

"Parcel 2" shall mean the real property located at the Installation totaling 28.07 acres, together with all improvements, structures, appurtenances, utilities, and infrastructure located thereon, including Related Personal Property (as defined below) located thereon, more particularly described in **Exhibit A and Exhibit A-1** attached hereto and made a part hereof.

"Property" shall mean collectively, Parcel 1 and Parcel 2.

"Reinvestment Period" shall mean the period beginning on the Closing Date for Parcel 1 and continuing for a period of seven (7) years after the Closing Date for Parcel 2.

"Related Personal Property" shall mean the personal property of the United States of America located on a Parcel to be conveyed to the CDA that is an integral part of, related to, designed for, or specially adapted to the functional use of the Property, the removal of which would significantly diminish the economic value of the Property, or as determined by the Army to be related to the Property.

ARTICLE 2. AGREEMENT TO ACQUIRE AND CONVEY

- 2.1. The Army agrees to convey the Property to the CDA, and the CDA agrees to accept the said conveyance, pursuant to the terms and conditions of this Agreement.
- 2.2. The Army shall convey each Parcel to the CDA by quitclaim deed one or more deeds without warranty (each, a "Deed" and, collectively, the "Deeds") substantially similar in form to that described in "Exhibit B", attached hereto and made a part hereof, in each case following execution of a Finding of Suitability of Transfer (FOST). The Closing for each Parcel-, which each may include more than one lawful unit of land, shall occur on a date, place and time that is mutually agreeable to the Parties, but not more than thirtysixty (60) calendar days following a) Army's delivery of a Deed or Deeds for such Parcel to the CDA, for signature, in acceptable form and

substance to CDA; b) confirmation by the CDA that the Army's conveyance of each Parcel will be of a lawful unit(s) of land. At Closing the Army shall deliver the applicable Deed or Deeds in final form for execution by the CDA along with any other documents which the Army has agreed to provide to CDA for the title company to record such Deed(s) and issue a standard coverage owner's policy of title insurance with respect to the applicable Parcel (collectively, the "Closing Documents").

(30) calendar days following Army's delivery of a Deed for such Parcel to the CDA for signature. At Closing the Army shall deliver the applicable Deed in final form for execution by the CDA.

- 2.3. The Army shall convey the Property to the CDA subject to the division of water rights as described in the Memorandum of Agreement between the Oregon Military Department (OMD) and Columbia Development Authority (CDA) executed 25-26 Jul 2016, "Exhibit E Memorandum of Agreement Between OMD and CDA." The Army will convey the water rights for Wells 4 and 5 together with the Property, subject to reserved Army rights for temporary access and use as specified in paragraph 2.04.ii2.4.ii, below. Water rights allocated to CDA in Exhibit E which are associated with wells that are not located on the Property (i.e. wells other than Wells 4 and 5) are subject to approval by Oregon Water Resources Department (OWRD) of a CDA request for a change in point of appropriation for new or additional wells and/or for a change in place of use for future wells to be located on the Property, and new certificates to be issued to CDA by OWRD for such future wells.
- 2.4. The Conveyance of the Property to the CDA shall be subject to the following:
 - i. All valid and existing easements and rights-of-ways including, but not limited to rights-of-ways for railroads, highways, pipelines, and public utilities, if any, whether of public record or not including but not limited to, easements for utility purposes as described in "Exhibit C Description of Existing Easements."
 - ii. Perpetual and assignable non-exclusive easements and temporary and assignable rights-of-ways to be temporarily retained by the Army for a period of up to seven (7) years for continued access to existing roads, rail, potable water, waste water, storm water infrastructure, and other utilities as more particularly described in "Exhibit D
 - Description of Army Reserved Easements." These easements will in part support Army National Guard activities on adjacent land.
 - iii. Mineral interests retained by the U.S. Department of the Interior, Bureau of

Land Management, as further defined within the legal descriptions set forth at **Exhibit A**.

2.5. The Army agrees to cooperate with the CDA in its efforts to obtain governmental permits and approvals related to, and necessary for, the Army's conveyance of the Property as described in "Exhibit G – List of Permits", but shall not be required to expend any funds to effect such transfers. All costs and expenses associated with obtaining such permits and approvals shall be the sole responsibility of the CDA.

ARTICLE 3. CONSIDERATION AND PAYMENT TERMS

- 3.1. For and in consideration of the economic development conveyance of the Property to the CDA, the CDA agrees to pay the Army **one million dollars** (\$1,000,000.00) <u>eash (the "Consideration")</u> for the <u>entire Property</u> in accordance with the terms and provisions of Section 4.024.2.
- 3.2. As part of the consideration for the Property, the CDA shall prepare, or cause to be prepared, at its sole expense, such surveys, boundary markers-, partitions, boundary line adjustments, and legal descriptions of the Property as may be required for the Army to convey the Property and meet all requirements for deed recordation in the county land records- and conveyance of a "lawfully established unit of land" as defined by ORS 92.101(3)(a).
- 3.3. Payments Payment made to the Army shall be made by wire or electronic funds transfer or cashier's check in accordance with instructions to be provided by the Army, provided that such instructions shall comply with all requirements of the Escrow Agent (defined below).
- 3.4. The CDA shall be responsible for any costs associated with legally binding agreements for homeless assistance purposes or other costs related to redevelopment of the Property. These costs do not affect payments due to the Army as described in Section 3.013.1, above.

ARTICLE 4. SETTLEMENT, CLOSING COSTS, AND RECORDATION

4.1. The Parties shall agree upon a date, time and place for each Closing, which in each case shall be no more than thirty-sixty (3060) calendar days following (a) Army's delivery of a Deed-(s) for the applicable Parcel to CDA for signature, which Deed(s) shall be in a form and substance acceptable to CDA, and (b) CDA's determination that

the Army's conveyance will be of a lawful unit(s) of land. At CDA's election and at CDA's sole cost and expense, the Closing shall occur via an escrow established with CDA's title company (the "Escrow;" "; such title company is referred to herein as the "Escrow Agent"). The Army shall have the right to approve the escrow instructions, provided, however, that such approval shall not be unreasonably withheld, conditioned or delayed.

- 4.2. The consideration specified in paragraph 3,01.1 shall be paid in full at Closing for Parcel 1. On the applicable Closing Date, following execution of the applicable Deed by the CDA, and CDA's deposit of the Consideration into Escrow for disbursement to the Army upon Closing for Parcel 1, the Army shall then execute, acknowledge and deliver to Escrow Agent the executed and acknowledged Deed for the EDC of the applicable Parcel together with and any other Closing Documents. The CDA shall accept delivery of said Deed and other Closing Documents, and shall thereafter direct the Escrow Agent to disburse the Consideration to the Army for Parcel 1 closingClosing.
- 4.3. The CDA shall instruct the Escrow Agent to record (or cause to be recorded) each Deed and any related affidavits required by Oregon law in the county or counties in which the property therein is located, at its sole expense within fourteen (14) calendar days of the applicable Closing Date. The CDA shall provide a copy of the recorded Deeds and affidavits to the Army at no cost to the Army. The Parties intend that the obligations of this paragraph shall survive Closing.
- 4.4. The CDA shall be responsible for procuring any title insurance it may require for the Property at its sole expense. The Army shall cooperate with the CDA or its authorized agent in the effort CDA may undertake to determine the status of title to the Property and Army shall permit the examination of any documents in the Army's possession relating to title to the Property, and shall execute any customary affidavits, assurances, or other documents required by the Escrow Agent in order to issue an owner's policy of title insurance to CDA at Closing, in each case in a form acceptable to the Army.
- 4.5. The CDA shall be solely responsible for real estate transfer taxes, recording fees, and escrow fees, if any, associated with the conveyance of the Property or portions thereof to the CDA. Any costs incurred by the Army for work performed (whether directly by the Army or by contract with a third party on the Army's behalf) in conjunction with the conveyance of the Property shall be borne by the Army.

4.6. The delivery at Closing by the Army of the executed and acknowledged Deeds and Closing Documents conveying the Property to the CDA, shall be deemed full performance by the Army of its obligations hereunder with respect to the Property conveyed thereby, except for any continuing obligations of the Army provided for in the said Deeds, under section 120(h) of CERCLA, as amended, or any other applicable statutory obligations of the Army.

ARTICLE 5. REINVESTMENT REQUIREMENTS

- 5.1. In accordance with the Act, the CDA agrees that all proceeds from the sale, lease, or equivalent use of the Property, or any portion thereof, received by CDA during the Reinvestment Period shall be reinvested to support the economic redevelopment of, or related to, the Property conveyed to the CDA under the EDC. The use of such proceeds to pay for or offset the costs of public investment on, or related to, the Property for the following purposes shall be considered a use to support the economic redevelopment of, or related to, the Property:
 - a. Road construction;
 - b. Transportation management facilities;
 - c. Storm and sanitary sewer construction;
 - d. Police and fire protection facilities and other public facilities;
 - e. Utility construction;
 - f. Building rehabilitation;
 - g. Historic property preservation;
 - h. Pollution prevention equipment or facilities;
 - i. Demolition;
 - j. Disposal of hazardous materials and hazardous waste generated by demolition;
 - k. Landscaping, grading, and other site or public improvements;

- I. Planning for or the marketing of the redevelopment and reuse of the Installation;
- 5.2. Other expenditures that are directly related to those listed in Section 5.01, above, may also be considered allowable uses of the proceeds. In order for such an expenditure to be considered an allowable use of the proceeds, it must be directly related to one or more of those listed in Section 5.01, above, and directly benefit the CDA's economic redevelopment and long-term job generation efforts for the Property. In any dispute on this issue, the CDA shall bear the burden of proof. At any time, the CDA may request the opinion of the Army as to whether a proposed expenditure would constitute an allowable use of the proceeds and the Army shall provide such written opinion within ninety (90) days of receipt of any such written request from the CDA.
- 5.3. Within one-hundred and twenty (120) calendar days of the end of the CDA's fiscal year in which the Closing for Parcel 1 occurs, and for each calendar year thereafter through the calendar year in which the Reinvestment Period ends, the CDA shall submit annual financial statements to the Army, certified by an independent certified public accountant ("CPA"), that account for all proceeds received by the CDA from the sale, lease, or equivalent use of the Property and the reinvestment of such proceeds during that calendar year of the Reinvestment Period. The CPA's audit report shall express an opinion on the financial position of the CDA, the results of its operations, and whether the financial statements are presented fairly in all material respects, in conformity with generally accepted accounting principles.
- 5.4. The annual financial statements required in Section 5.04, above, shall include therein or as supplemental statements a breakdown of gross and net revenues and expenditures of all proceeds from the sale, lease, or equivalent use of the Property. Expenditures shall be divided into the twelve (12) categories of investment specified in Section 5.01, above. In addition, the CDA shall include in the notes to the financial statements, or through supplemental schedules, explanations of the sources of revenues and expenditures, and the terms of any financing, including bonds or other debt instruments, used to finance the purchase of the Property and/or its future plans for redeveloping the Property.
- 5.5. The annual financial statements required by this Article shall be provided to the Army in the format specified in "Exhibit H Annual Financial Statement Format", attached hereto and made a part hereof. At any time during the Army's review of the financial statements, the CDA shall provide the Army with any additional information related to receipts and expenditures which may be reasonably required by the Army to assist it in its review. Any such request by Army shall be made to the CDA in writing. The CDA shall have no more than ninety (90) calendar days from the date of receipt of

any such request to respond. The Army shall have the right to perform annual audits of the records and accounts of the CDA in order to ensure compliance with this Article.

- 5.6. Within one-hundred and eighty (180) calendar days following the Army's receipt of the CDA's financial statements, the Army shall notify the CDA of any objections it may have to the CDA's use of any portion of the proceeds, specifying the amount at issue and detailing the Army's objection to its use. The CDA will have ninety (90) calendar days from receipt of any such objections to provide additional information and/or responses to Army in writing. The Army shall then have ninety (90) calendar days from receipt of such additional information and/or responses to issue the Army's determination on the issue, which shall be provided to the CDA in writing and shall be subject to the dispute resolution process provided in Article 13 hereof.
- 5.7. Pursuant to the Act, the CDA understands and agrees that any proceeds held or controlled by the CDA at the end of the CDA's fiscal year within which the Reinvestment Period expires, which have not been expended or obligated for one of the twelve (12) categories of allowable investment specified in Section 5.01, above, or as otherwise determined allowable by the Army in accordance with Section 5.02, above, shall be remitted to the Army within 60 calendar days following the end of the CDA's fiscal year.

ARTICLE 6. INTEREST, PENALTIES AND ADMINISTRATIVE COSTS

- 6.1. All amounts owed to the Army under this Agreement must be paid by the date due in order to avoid the imposition of interest, penalties, and administrative charges under the Debt Collection Act of 1982 (31 U.S.C. § 3717) and implementing regulations at 31 C.F.R. § 901.9.
- 6.2. The Army shall impose an interest charge at the "Current Value of Funds Rate" published by the U.S. Department of the Treasury on any amount owed to the Army hereunder that is delinquent. Interest shall accrue from the date of delinquency until the amount is paid in full. The Army shall waive interest charges on any portion of the delinquent amount if paid within thirty (30) days of the date of delinquency. The Army shall not charge interest on penalties or administrative costs.
- 6.3. The Army shall impose an administrative charge to cover the costs of collecting any amount due hereunder that is delinquent. The Army shall calculate administrative charges as the actual costs incurred for the delinquent amount. The Army shall waive the collection of administrative costs on any portion of the delinquent amount if paid within thirty (30) days of the date of delinquency.

- 6.4. The Army shall impose a penalty charge of six percent (6%) per annum of any amount due hereunder (principal plus interest and administrative charges) that is more than ninety (90) days delinquent. The said penalty shall accrue from the date of delinquency and shall continue to accrue until the amount is paid in full.
- 6.5. All partial payments received by the Army shall be applied first to any contingency fees added to the debt, second to outstanding penalties, third to administrative charges other than contingency fees, fourth to interest, and last to principal. For purposes of this paragraph, "contingency fees" are administrative costs resulting from fees paid by the Army to other Federal agencies or to private collection contractors for collection services rendered when the fees are paid from the amounts collected from the CDA.

ARTICLE 7. MAINTENANCE AND UTILITY SYSTEMS

- 7.1. The Army shall maintain and repair the Property in accordance with the provisions of 32 C.F.R. § 174.14 at its sole expense, subject to the availability of funds, until such time as the Property is conveyed to CDA, subject to CDA responsibility for protection and maintenance of portions of the Property currently leased to CDA by Department of the Army, Lease No. DACA67-1-20-40 (see "Exhibit I Army-CDA Interim Lease").
- 7.2. The Army shall convey all right, title and interest of the United States of America in and to all utility systems located on the Property to the CDA with the land, including electrical, optical fiber, natural gas, potable water, industrial and sanitary sewers, treatment plants, and storm water systems, on the Closing Date as described in "Exhibit B". The CDA shall be solely responsible for the cost of all utility services on the Property as of the date of Closing except that Army shall remain responsible for utility costs associated with its continued operation and maintenance of the Pump & Treat system as described and identified in the U.S. Army Base Realignment and Closure 2005, Environmental Condition of Property Report Update, Umatilla Chemical Depot dated December 02, 2021, subject to the availability of appropriated funds for such purposes.
- **7.3.** The Army shall reserve to the United States certain assignable easements for the purpose of allowing Army, or its assignee, continued access to and use of portions of the Property conveyed to CDA, as set forth in "Exhibit D Description of Army Reserved Easements."

ARTICLE 8. RISK OF LOSS

- 8.1. The Army shall take reasonable measures to ensure that the Property is protected in accordance with applicable Federal regulations prior to conveyance to the CDA.
- 8.2. The Army shall have no obligation to repair, replace, demolish, or remove any portion of the Property damaged or destroyed prior to conveyance to the CDA hereunder.
- 8.3. The Parties hereby agree that any damage or destruction of a portion of the Property shall not otherwise affect the Parties' rights and responsibilities with regard to the remaining portions of the Property under this Agreement.

ARTICLE 9. ENVIRONMENTAL PROVISIONS

- 9.1. The Army assessed, determined, and documented the environmental condition of the Property in the *U.S. Army Base Realignment and Closure 2005, Environmental Condition of Property Report Update, Umatilla Chemical Depot,* dated June 2010, *ECP Update dated December 01, 2021*. The CDA hereby acknowledges that it has received and reviewed said report and the said updates thereto.
- 9.2. The CDA hereby acknowledges that it has received and reviewed the Final *Environmental Assessment (EA) for Closure, Disposal and Reuse of the Umatilla Chemical Depot, and Finding of No Significant Impact (FNSIFONSI)*, dated August 2016 and November 2021 respectively, and represents to the Army that the CDA's intended use of the Property is consistent with the uses of the Property analyzed in the said EA.
- 9.3. The Army will execute a Finding of Suitability to Transfer (FOST) prior to closing Closing on the respective parcel for the Property. At closingClosing, the CDA will acknowledge that it has received and reviewed the FOST for the respective Parcel.
- 9.04-9.4 The Deeds shall contain such notices, covenants, restrictions, warranties and reservations of access, pursuant to CERCLA and other applicable laws, regulations and policies as the Army determines are required for the protection of human health and the environment, in addition to those described in Article 2. The other closing documents will include but may not be limited to an **Easement and Equitable Servitude** substantially in the form of **Exhibit J**, to be executed by the Army and the Oregon DEQ.

ARTICLE 10. DEFAULT AND TERMINATION

- 10.1. Subject to Section 10.02, the Army may, in its sole discretion, terminate this Agreement if:
 - a. The CDA fails to maintain its status as the local redevelopment authority approved by the Department of Defense, Office of Local Defense Community Cooperation; or
 - b. The CDA breaches its closing obligations set forth in Article 2, 3 and 4 above.
- 10.2. In the event a Party hereto fails to observe or perform any of its obligations under this Agreement, other than the obligation of the CDA to make timely payment to the Army as set forth in Section 3.01, above, after having been provided written notice of such failure and failing to cure the default within ninety (90) calendar days of the date of receipt of such notice, the other Party shall be entitled to terminate this Agreement and, notwithstanding such termination, exercise any and all of the remedies for breach which are provided for herein as well as any other remedies to which the Party is entitled at law or in equity; provided, however, that if such a default occurs which cannot be remedied within ninety (90) calendar days, the other Party shall afford such additional time as may reasonably be required to cure such default if the defaulting Party proceeds with reasonable diligence to cure same.
- 10.3. Any termination of this Agreement shall have no effect on the continuing obligations of the Parties as provided for in Article 5 of this Agreement, or contained in any deed or other document that may have been executed by the Parties pursuant to this Agreement. In the event of a termination of this Agreement, the Army shall not be required to return any monies already paid to it by the CDA under this Agreement.

ARTICLE 11. NOTICES

11.1. Any notice, request, demand, instruction or other document required or permitted to be given or served under this Agreement shall be in writing and shall be deemed sufficiently served when delivered by hand if a receipt is obtained therefrom, or when actually received if delivered by mail or facsimile, and if delivered by mail shall be mailed registered or certified first class mail, return receipt requested, postage pre-paid, and in all cases shall be addressed as follows:

If to the CDA: Attn: Gregory Smith, Executive Director

Columbia Development

Authority Two Marine Drive

P.O. Box 200

Boardman, OR 97818

with a copy to: Attn: Don Russell Jim Doherty

Chairman, Columbia Development Authority

P.O. Box 788

Heppner, OR 97836

with a copy to: Attn: Bill ToveyKim Puzey

Vice Chairman, Columbia Development Authority

46411 Timine WayP.O. Box 879

Umatilla OR 97882 Pendleton, OR 97801

with a copy to: Attn: Elizabeth Howard

Schwabe, Williamson & Wyatt, P.C.

Attorneys at Law

1211 SW Fifth Ave., Suite 1900 Portland, OR 97204-3795

If to the Army: Attn: Thomas J. Seymour

CENWS-RE, U.S. Army Corps of Engineers

4735 E. Marginal Way South Seattle, Washington 98124-3755

with a copy to: Attn: Richard C. Ramsdell

Chief, BRAC Branch

Army Environmental Division (DAIN-ISE)
Office of the Deputy Chief of Staff, G-9
Taylor Building/NC3, Suite 1400

2530 Crystal Drive Arlington, VA 22202

with a copy to: Attn: LTC(P) Josha COL Joshua Davis

Chief, Army Environmental Division (DAIN- ISE)

Office of the Deputy Chief of Staff, G-9

Department of the Army

600 Army Pentagon (Suite 5C140)

Washington, DC 20310

- 11.2. Either Party may change the address to which any notice, request, demand, instruction or other document required or permitted to be given or served under this Agreement shall be delivered by providing notice of such change in accordance with this provision to the other Party at that Party's last identified address; provided, that such change of address shall not take effect until five (5) calendar days following the date of such notice.
- 11.3. Whenever under the terms of this Agreement the time for performance falls upon a Saturday, Sunday or holiday observed by the performing Party, such time for performance shall be extended to the next business day. Otherwise, all references herein to "days" shall mean "calendar days."

ARTICLE 12. NON-DISCRIMINATION COVENANT

- 12.1. The CDA covenants for itself, its successors, and assigns and every successor in interest to the Property, or any part thereof, that the CDA, and such successors and assigns shall not discriminate upon the basis of race, creed, color, religion, sex, disability, age, or national origin in the use, occupancy, sale, or lease of the Property or in their employment practices conducted thereon. This covenant shall not apply, however, to the lease or rental of a room or rooms within a family dwelling unit; nor shall it apply with respect to religion to premises used primarily for religious purposes. The United States of America shall be deemed a beneficiary of this covenant without regard to whether it remains the owner of any land or interest therein in the locality of the Property to be conveyed in accordance with this Agreement and shall have the sole right to enforce this covenant in any court of competent jurisdiction.
- 12.2. Each Deed shall contain the non-discrimination clause as set forth at 41 C.F.R. § 102-75.360.

ARTICLE 13. DISPUTE RESOLUTION

- 13.1. Notwithstanding the terms and conditions of CDA's payment obligation as described in Article 3, as a condition precedent to a Party bringing any suit for breach of this Agreement, that Party must first notify the other Party in writing of the nature of the purported breach and seek in good faith to resolve the dispute through negotiation.
- 13.2. If the Parties cannot resolve the dispute through negotiation, they may agree to a mutually acceptable method of non-binding alternative dispute resolution with a qualified third party acceptable to all Parties. Each of the Parties shall pay an equal

share of any costs for the services provided by such a third party as such costs are incurred.

13.3. The existence of a dispute shall not excuse the Parties from diligent performance of their obligations pursuant to this Agreement.

ARTICLE 14. SEVERABILITY

If any term, provision, covenant, or condition of this Agreement, or the application thereof to any person or circumstance, is held by a court of competent jurisdiction to be invalid, void, or unenforceable to any extent, the remainder of this Agreement, or the application of such term, provision, covenant, or condition to persons or circumstances other than those as to which it is held invalid, void, or unenforceable, shall not be affected thereby, and shall continue in full force and effect.

ARTICLE 15. ANTI-DEFICIENCY ACT

The Army's obligation to pay or reimburse any money under this Agreement is subject to the availability of appropriated funds and nothing in this Agreement shall be interpreted to require obligations or payments by the Army in violation of the Anti-Deficiency Act, 31 U.S.C. §§ 1341-42, 1511-19.

ARTICLE 16. AUTHORITY REPRESENTATIONS

The Parties hereby represent to each other on and as of the Effective Date of this Agreement that they have the full capacity, right, power and authority to execute, deliver, and perform this Agreement and that all required action and approvals necessary therefore have been duly taken and obtained. The Parties further represent that the individuals signing this Agreement and all other documents executed or to be executed pursuant hereto on behalf of the Parties shall be duly authorized to sign the same on their behalf and to bind the Parties thereto.

The representations and warranties set forth by each Party in this Article 16 shall survive each Closing and shall not merge with the Deeds.

ARTICLE 17. PROTECTION OF HISTORIC and CULTURAL PROPERTY

The Army, the Oregon State Historic Preservation Office, and the Advisory Council on Historic Preservation entered into a programmatic agreement in December 2013,

pursuant to review and consultation under Section 106 of the National Historic Preservation Act (NHPA) of 1966, 16 U.S.C. § 470f, and its implementing regulations, 36 C.F.R. Part 800, to govern the protection of historic and cultural properties at the Installation. Those parties subsequently determined that the programmatic agreement required an amendment pursuant to further consultation and surveys. See Exhibit F – Amendment to the Programmatic Agreement, which describes the stipulations and measures, the signatories thereto, including the Army, CDA and CTUIR who have, along with the SHPO and ACHP, collectively agreed on a comprehensive mitigation package to avoid, minimize or mitigate potential adverse effects. In addition, the Agreement between CDA and CTUIR to transfer and manage certain portions of the Property for conservation purposes will facilitate protection of the Property's historic and cultural resources, subject to and in accordance with applicable local, state and federal laws (including, without limitation, Morrow or Umatilla County zoning codes, as applicable) and the Amendment to the Programmatic Agreement. See Exhibit K.

ARTICLE 18. "AS IS" CONDITION

- 18.1. The CDA acknowledges that it has inspected, or has had the opportunity to inspect, the Property and accepts the condition and state of repair of the Property. The CDA understands and agrees that the Property shall be conveyed "as is" without any representation, warranty, or guaranty by the Army as to quantity, quality, title, character, condition, size, or kind, or that the same is in a suitable condition or fit to be used for the purposes intended by the CDA, and no claim for allowance or deduction upon such grounds shall be considered.
- 18.2. No warranties, either express or implied, are given with regard to the condition of the Property including, without limitation, whether the Property does or does not contain asbestos, lead-based paint, mold, pesticides, or radon. The CDA shall be deemed to have relied solely on its own judgment in assessing the condition of the Property including, without limitation, any asbestos, lead-based paint, mold, pesticides, radon, or other conditions. Any failure of the CDA to inspect or exercise due diligence to be fully informed as to the condition of the Property, shall not constitute grounds for any claim or demand against the Army.
- 18.3. The description of the Property and any other information provided herein with respect to the Property is based on the best information available to the Army and is believed to be correct, but an error or omission including, but not limited to, an omission of any information available to the Army shall not constitute grounds or reason for nonperformance of this Agreement or any claim by the CDA against the Army including, without limitation, any claim for allowance, refund, or deduction from the consideration to be paid to the Army.

18.4. Nothing in this Article 18 shall be construed to modify or negate any obligation of the Army under sections 120(h)(3)(A)(ii) and (B) or section 120(h)(4)(D)(ii) of CERCLA or any other applicable statutory obligations of the Army.

ARTICLE 19. MERGER

This Agreement contains the entire agreement between the Parties regarding the conveyance of the Property by the Army to the CDA and any agreement or amendment hereafter made shall not operate to change, modify, or discharge this Agreement, in whole or in part, unless that agreement or amendment is in writing and signed by the Party sought to be charged with it. All prior negotiations and any letters of intent are merged in this Agreement. There are no promises, agreements, conditions, undertakings, warranties, or representations, oral or written, expressed or implied, between the Parties, other than as set forth in this Agreement.

ARTICLE 20. AMENDMENT

This Agreement may not be amended or otherwise modified, unless by mutual, written consent and executed by the Parties hereto.

ARTICLE 21. WAIVER

No delay or omission by any Party to this Agreement in any one or more instances to exercise any right or power occurring upon any noncompliance or default by any other Party with respect to any of the terms or conditions of this Agreement, shall impair any such right or power or be construed to be a waiver or relinquishment thereof.

ARTICLE 22. COVENANT AGAINST CONTINGENT FEES

The CDA warrants that no person or selling agency has been employed or retained to solicit or secure this Agreement upon an agreement or understanding for a commission, percentage, brokerage, or contingent fee, excepting bona fide employees or bona fide established commercial or selling agencies retained by the CDA for the purpose of securing business. For breach or violation of this warranty, the Army shall have the right to annul this Agreement without liability or, in its discretion, to require the CDA to pay the full amount of such commission, percentage, brokerage, or contingent fee.

ARTICLE 23. OFFICIALS NOT TO BENEFIT

No member or delegate to Congress or Resident Commissioner shall be admitted to any share or part of this Agreement or to any benefit to arise there from. Nothing herein contained, however, shall be construed to extend to any incorporated company, if this Agreement is for the general benefit of such corporation or company.

ARTICLE 24. NO PARTNERSHIP OR JOINT VENTURE

Nothing contained in this Agreement shall make or shall be construed to make the Parties hereto joint venture partners with each other, it being understood and agreed that the only relationship between the Army and the CDA hereunder is that of seller and buyer or lessor and lessee. Nor shall anything in this Agreement render or be construed to render any Party hereto liable to any third party for debts or obligations of the other Party.

ARTICLE 25. HEADINGS

The brief headings or titles preceding each Article herein are merely for purposes of identification, convenience, and ease of reference and shall be completely disregarded in the construction of this Agreement.

ARTICLE 26. ASSIGNMENT

The CDA shall not transfer or assign its rights, interests, or obligations under this Agreement without the prior written consent of the Army, which shall not be unreasonably withheld, conditioned or delayed. The covenants, agreements, rights, and responsibilities contained in this Agreement inure to the benefit of and are binding upon the Parties hereto, their successors, and assigns. Nothing in this Agreement otherwise shall be construed as creating any rights of enforcement against any person or entity that is not a Party hereto, nor any rights, interest, or third party beneficiary status for any entity or person other than the Parties hereto.

ARTICLE 27. COUNTERPARTS

The Agreement is executed in two (2) counterparts, each of which is deemed an original of equal dignity with the other and which is deemed one and the same instrument as the other.

ARTICLE 28. GOVERNING LAW

Notwithstanding the place where this Agreement may be executed by either of the Parties, the Parties hereby agree that this Agreement and the relationship between the Parties shall be construed in accordance with and governed by Federal law; otherwise the law of the State of Oregon, shall govern.

ARTICLE 29. RESERVATION OF RIGHTS, JURISDICTION, AND VENUE

The Parties reserve unto themselves all rights and remedies to which each is entitled at law or in equity. This Agreement shall be enforceable in accordance with applicable laws and regulations in any Federal court of competent jurisdiction.

ARTICLE 30. SURVIVAL

Those provisions, obligations, and covenants of this Agreement which, by their express terms or by their operation, are intended to survive the Army's conveyance of the Property or termination of this Agreement, shall survive such conveyance of the Property or termination of this Agreement. Such provisions include, but are not limited to, Articles 3, 5 and 15.

[SIGNATURES ON THE FOLLOWING PAGE]

IN WITNESS WHEREOF, the Parties hereto have executed this Agreement.

DEPARTMENT OF THE ARMY

Date:	By:	Carla K. Coulson Deputy Assistant Secretary of the Army (Installations, Housing and Partnerships)
	TH	E COLUMBIA DEVELOPMENT AUTHORITY
Date:	By:	
		Don Russell, Chairman Gregory V. Smith, Executive Director

QUITCLAIM DEED WITHOUT WARRANTY UMATILLA CHEMICAL DEPOT MODDOW AND UMATILLA COUNTIES

MORROW AND UMATILLA COUNTIES
STATE OF OREGON

This QUITCLAIM DEED is made and entered into this ______ day of _____, 2022, by and between the UNITED STATES OF AMERICA (hereinafter the "GRANTOR" or "United States"), acting by and through the Deputy Assistant Secretary of the Army (Installations, Housing and Partnerships), pursuant to delegations of authority from the Secretary of the Army, under and pursuant to the powers and authority contained in the Defense Base Closure and Realignment Act of 1990, as amended (10 U.S.C. § 2687 note, hereinafter the "BRAC Law"), and delegations and regulations promulgated thereunder, and the Columbia Development Authority, organized and existing as provided by the terms and provisions of an intergovernmental agreement entered into pursuant to ORS Chapter 190, dated May 15, 1995, as amended, between the County of Morrow and the County of Umatilla, both political subdivisions of the State of Oregon, the Port of Morrow and the Port of Umatilla, both port districts and municipal corporations of the State of Oregon, and the Confederated Tribes of the Umatilla Indian Reservation, a Federally recognized Indian Tribe-, (hereinafter the "GRANTEE").

WITNESSETH THAT:

For \$1,000,000 and other good and valuable consideration, the receipt and sufficiency of which is hereby acknowledged, and subject to the reservations set forth below, the GRANTOR does hereby REMISEBARGAIN, RELEASESELL, AND FOREVER QUITCLAIM GRANT AND CONVEY WITHOUT WARRANTY, EXPRESS OR IMPLIED, unto the GRANTEE, its successors and assigns, all right, title, and interest of the GRANTOR in the Property, situate, lying and being in the Counties of Morrow and Umatilla, in the State of Oregon, containing approximately 9,511.46 acres in fee, more particularly described in Exhibit A-1 and shown on Exhibit A-2, together with State of Oregon Certificates of Water Rights 33765 and 33988 (Exhibits A-3 and A-4 respectively) that are used in connection with water wells located within this area, and the following water rights certificates or portions thereof only, and not to include the underlying land; Certificates of Water Rights 91002 and 91131 (Exhibits A-5 and A-6 respectively) and one half of the general industrial water right which was formerly identified as a fire protection water right as set forth in Certificate of Water Right

33779 (Exhibit A-7) that are being used at water well locations on lands outside of the 9,511.46 fee acres. The 9,511.46 acres and the Certificates of Water Rights to be conveyed to the GRANTEE are hereinafter referred to as the "Property".

SUBJECT TO all valid and existing restrictions, reservations, covenants, conditions,
and easements including, but not limited to, rights-of-way for railroads, highways, pipelines, and
public utilities, if any, whether of public record or not, an Easement and Equitable Servitude
recorded in the records of Umatilla County, Oregon under recording no.
; and Morrow County, Oregon under the recording no.
·

RESERVING TO the GRANTOR, the following easements and water rights over the Tracts of land described and depicted in Exhibits B-1 and B-2:

Perpetual Water Rights Reservation and Priority

From the Water Rights Certificates 91002 and 91131 conveyed to the GRANTEE above, the GRANTOR hereby reserves from said rights an amount of water sufficient to ensure that GRANTOR may withdraw its full water right under its Certificate 91003 (for domestic use) during any water shortage or water use restrictions or water allocation imposed by the Oregon Water Resources Department (OWRD).

Temporary Water Pipeline Easement and Temporary Water Rights Reservation:

A temporary and assignable non-exclusive easement and right-of-way for a term of seven (7) years in, on, over, and across Tract Nos. 101E-1, 101E-2, 113E-1, 113E-2, 113E-3 and 113E-4, for the location, construction, operation, maintenance, alteration, repair, and patrol of water pipelines and appurtenances, including but not limited to a water tower and pumps and pump houses, above and below the ground; together with the reserved right to withdraw water in the amount of 996 gallons per minute for a seven (7) year term from Wells # 4 and/or 5 in accordance with Water Rights Certificate(s) 33765 and/or 33988 and together with the right to trim, cut, fell, and remove therefrom all trees, underbrush, obstructions, and other vegetation, structures, or obstacles within the limits of the right-of-way; reserving, however, to the landownersGRANTEE, their-its heirs-, successors, and assigns, all such rights and privileges as may be used without interfering with or abridging the rights and easement hereby acquired; subject, however, to existing easements for public roads and highways, public utilities, railroads, and pipelines. Upon termination of this easement, all fixtures and facilities may be removed by the Grantor or abandoned in place. The GRANTOR may release this easement prior to the expiration of the seven (7)

year term by delivering a notice in recordable form to the GRANTEE that is intended to provide notice of the termination of the reserved easement.

Perpetual Road Easements:

A perpetual and assignable <u>non-exclusive</u> easement and right-of-way in, on, over, and across Tract Nos. 102E-3 and 102E-11 for the location, construction, operation, maintenance, alteration, and replacement of roads and appurtenances thereto; together with the right to trim, cut, fell, and remove therefrom all trees, underbrush, obstructions, and other vegetation, structures, or obstacles within the limits of the right-of-way; reserving, however, to the GRANTEE, <u>their-its</u> heirs-, <u>successors</u>, and assigns, <u>all such rights and privileges as may be used without interfering with or abridging the rights and <u>easement hereby acquired, including</u> the right to cross over or under the right-of-way as access to their adjoining land-; <u>subject</u>, however, to existing easements for public roads and highways, public utilities, railroads, and pipelines.</u>

Temporary Road Easements:

A temporary and assignable non-exclusive easement and right-of-way for a term of seven (7) years in, on, over, and across Tract Nos. 102E-1, 102E-2, 102E-4, 102E-5, 102E-6, 102E-7, 102E-8, 102E-9, 102E-10, for the location, construction, operation, maintenance, alteration, and replacement of roads and appurtenances thereto; together with the right to trim, cut, fell, and remove therefrom all trees, underbrush, obstructions, and other vegetation, structures, or obstacles within the limits of the right-of-way; reserving, however, to the GRANTEE, their its heirs-, successors, and assigns, all such rights and privileges as may be used without interfering with or abridging the rights and easement hereby acquired, including the right to cross over or under the right-of-way as access to their adjoining land-; subject, however, to existing easements for public roads and highways, public utilities, railroads, and pipelines. Upon termination of this easement, all roads and appurtenances may be removed by the Grantor or abandoned in place. The GRANTOR may release this easement prior to the expiration of the seven (7) year term by delivering a notice in recordable form to the GRANTEE that is intended to provide of the termination of the reserved easement.

Perpetual Railroad Easements:

A perpetual and assignable <u>non-exclusive</u> easement and right-of-way in, on, over, and across Tracts Nos. 103E-1, 103E-2 and 103E-3 for the location, construction, operation, maintenance, alteration, and replacement of a railroad and appurtenances thereto; together with the right to trim, cut, fell, and remove therefrom all trees, underbrush, obstructions,

and other vegetation, structures, or obstacles within the limits of the right-of-way; reserving, however, to the landownersGRANTEE, their its heirs-, successors, and assigns, all such rights and privileges as may be used without interfering with or abridging the rights and easement hereby acquired, including the right to cross over or under the right-of-way as access to their adjoining land and the right to cross over the right-of-way with power transmission lines and related utilities; subject, however, to existing easements for public roads and highways, public utilities, railroads and pipelines.

Temporary Sanitary Sewer and Storm Drain Pipeline Easement:

A temporary and assignable <u>non-exclusive</u> easement and right-of-way for a term of seven (7) years in, on, over, and across Tract No. 104E for the location, construction, operation, maintenance, alteration, repair, and patrol of sanitary sewer and storm drain pipelines, above and below the ground; together with the right to trim, cut, fell, and remove therefrom all trees, underbrush, obstructions, and other vegetation, structures, or obstacles within the limits of the right-of-way; reserving, however, to <u>the landownersGRANTEE</u>, <u>their-its</u> heirs-, <u>successors</u>, and assigns, all such rights and privileges as may be used without interfering with or abridging the rights and easement hereby acquired; subject, however, to existing easements for public roads and highways, public utilities, railroads, and pipelines. Upon termination of this easement, all fixtures and facilities may be removed by the Grantor or abandoned in place. The GRANTOR may release this easement prior to the expiration of the seven (7) year term by delivering a notice in recordable form to the GRANTEE that is intended to provide notice of the termination of the reserved easement.

Perpetual Electrical Power Transmission Line Easements:

A perpetual and assignable non-exclusive easement and right-of-way in, on, over, and across Tracts Nos. 105E-3 and 105E-12 for the location, construction, operation, maintenance, alteration, repair, and patrol of electrical power transmission lines, above and below the ground; together with the right to trim, cut, fell, and remove therefrom all trees, underbrush, obstructions, and other vegetation, structures, or obstacles within the limits of the right-of-way; reserving, however, to the landownersGRANTEE, their-its heirs, successors, and assigns, all such rights and privileges as may be used without interfering with or abridging the rights and easement hereby acquired; subject, however, to existing easements for public roads and highways, public utilities, railroads, and pipelines.

Temporary Electrical Power Transmission Line Easements:

A temporary and assignable <u>non-exclusive</u> easement and right-of-way for a term of seven (7) years in, on, over, and across Tracts Nos. 105E-1, 105E-2, 105E-4, 105E-5, 105E-6,

105E-7, 105E-10, 105E-11, and 105E-13 for the location, construction, operation, maintenance, alteration, repair, and patrol of electrical power transmission lines, above and below the ground; together with the right to trim, cut, fell, and remove therefrom all trees, underbrush, obstructions, and other vegetation, structures, or obstacles within the limits of the right-of-way; reserving, however, to the landownersGRANTEE, their its heirs, successors, and assigns, all such rights and privileges as may be used without interfering with or abridging the rights and easement hereby acquired; subject, however, to existing easements for public roads and highways, public utilities, railroads, and pipelines. Upon termination of this easement, all fixtures and facilities may be removed by the Grantor or abandoned in place. The GRANTOR may release this easement prior to the expiration of the seven (7) year term by delivering a notice in recordable form to the GRANTEE that is intended to provide notice of the termination of the reserved easement.

Perpetual Telecommunication Line Easements:

A perpetual and assignable <u>non-exclusive</u> easement and right-of-way in, on, over, and across Tract No. 107E-1 for the location, construction, operation, maintenance, alteration, repair, and patrol of telecommunication lines, above and below the ground; together with the right to trim, cut, fell, and remove therefrom all trees, underbrush, obstructions, and other vegetation, structures, or obstacles within the limits of the right-of-way; reserving, however, to <u>the landownersGRANTDE</u>, their its heirs, successors, and assigns, all such rights and privileges as may be used without interfering with or abridging the rights and easement hereby acquired; subject, however, to existing easements for public roads and highways, public utilities, railroads, and pipelines.

Temporary Telecommunication Line Easements:

A temporary and assignable non-exclusive easement and right-of-way for a term of seven (7) years, in, on, over, and across Tracts Nos. 107E-3, 107E-4, 107E-6, 107E-7 and 107E-8 for the location, construction, operation, maintenance, alteration, repair, and patrol of telecommunication lines, above and below the ground; together with the right to trim, cut, fell, and remove therefrom all trees, underbrush, obstructions, and other vegetation, structures, or obstacles within the limits of the right-of-way; reserving, however, to the landowners GRANTEE, their-its heirs-, successors, and assigns, all such rights and privileges as may be used without interfering with or abridging the rights and easement hereby acquired; subject, however, to existing easements for public roads and highways, public utilities, railroads, and pipelines. Upon termination of this easement, all fixtures and facilities may be removed by the Grantor or abandoned in place. The GRANTOR may release this easement prior to the expiration of the seven (7) year term by delivering a notice in recordable form to the GRANTEE that is intended to provide notice of the termination of the

reserved easement.



Safety Easements:

A perpetual and assignable <u>non-exclusive</u> easement for the establishment-, maintenance, operation and use for a safety area in, on, over and across Tracts Nos. 111E, and 112E, consisting of the right to prohibit human habitation; the right to remove buildings presently or hereafter being used for human habitation; the right to prohibit gatherings of more than twenty-five (25) persons; the right to post signs indicating the nature and extent of the Government's control; and the right of ingress and egress over and across said land for the purpose of exercising the rights set forth herein; reserving, however, to the <u>landownersGRANTEE</u>, their-its heirs-, successors, and assigns, all such rights and privileges as may be used without interfering with or abridging the rights and easement hereby acquired; subject, however, to existing easements for public roads and highways, public utilities, railroads and pipelines.

Noise Emission Easement:

A perpetual and assignable <u>non-exclusive</u> easement for the emission of noise at or above 104db, -in, on, over and across Tract No. 114E in connection with the construction, operation and maintenance of a firing range on appurtenant lands of the United States, reserving, however, to <u>the landowners GRANTEE</u>, <u>their its</u> heirs-, <u>successors</u>, and assigns, all such rights and privileges as may be used without interfering with or abridging the rights and easement hereby acquired; subject, however, to existing easements for public roads and highways, public utilities, railroads and pipelines.

Height Restriction Easement:

A perpetual and assignable non-exclusive easement for the establishment, maintenance, operation and use for a height restriction in, on, over and across Tract 115E, consisting of the right to cut to the ground level and to remove trees, bushes, shrubs, and any other perennial growth or undergrowth infringing upon or extending into or above 500 ft. above the applicable ground surface; to cut to the ground level and to remove trees, bushes, shrubs, and any other perennial growth or undergrowth which could in the future infringe upon or extend into or above 500 ft. above the applicable ground surface; to remove, raze, or destroy those portions of buildings, other structures (including mobile objects), and land infringing on or extending into or above 500 ft. above the applicable ground surface; to prohibit the future construction of buildings or other structures (including mobile objects) from infringing on or extending into or above 500 ft above the applicable ground surface; and the right of ingress and egress over and across said land for the purpose of exercising the rights set forth herein; reserving, however, to the landowners GRANTEE, their its heirs, successors, and assigns, all such rights and privileges as may be used without interfering

with or abridging the rights and easement hereby acquired; subject, however, to existing easements for public roads and highways, public utilities, railroads and pipelines.

AND EXCEPTING AND RESERVING to the GRANTOR for use by the Department of the Interior, all minerals as provided in Exhibit A-1.

TO HAVE AND TO HOLD the Property granted herein to the GRANTEE and its successors and assigns, together with all and singular the appurtenances, rights, powers and privileges thereunto belonging or in anywise appertaining, and all the estate, right, title, interest, or claim whatsoever of the GRANTOR, either in law or in equity, and subject to the reservations, covenants, conditions and restrictions set forth in this Deed;

AND IT IS FURTHER AGREED AND UNDERSTOOD by and between the parties hereto that the GRANTEE, by its acceptance of this Deed, and as part of the consideration for the conveyance made herein, covenants and agrees for itself, its successors and assigns, forever, that this Deed is made and accepted upon each of the following covenants, which covenants shall be binding upon and enforceable against the GRANTEE, its successors and assigns in perpetuity by the GRANTOR and other interested parties as may be allowed by law; that the notices, use restrictions, and restrictive covenants set forth herein are a binding servitude on the Property and shall be deemed to run with the land in perpetuity; and that the failure to include the notices, use restrictions, and restrictive covenants in subsequent conveyances does not abrogate the status of the covenants, conditions and restrictions as binding upon the GRANTOR and the GRANTEE, its successors and assigns:

1. RIGHT OF ACCESS

The United States retains and reserves a perpetual and assignable easement and right of access on, over, and through the Property, to enter upon the Property in any case in which an environmental response or corrective action is found to be necessary on the part of the United States, without regard to whether such environmental response or corrective action is on the Property or on adjoining or nearby lands. Such easement and right of access includes, without limitation, the right to perform any environmental investigation, survey, monitoring, sampling, testing, drilling, boring, coring, test pitting, installing monitoring or pumping wells or other treatment facilities, response action, corrective action, or any other action necessary for the United States to meet its responsibilities under applicable laws and as provided for in this instrument. Such easement and right of access shall be binding on the GRANTEE and its successors and assigns and shall run with the land.

In exercising such easement and right of access, the United States shall provide

the GRANTEE or its successors or assigns, as the case may be, with reasonable notice of its intent to enter upon the Property and exercise its rights under this clause, which notice may be severely curtailed or even eliminated in emergency situations. The United States shall use reasonable means to avoid and to minimize interference with the GRANTEE'S and the GRANTEE'S successors' and assigns' quiet enjoyment of the Property. At the completion of work, the work site shall be reasonably restored. Such easement and right of access includes the right to obtain and use utility services, including water, gas, electricity, sewer, and communications services available on the Property at a reasonable charge to the United States. Excluding the reasonable charges for such utility services, no fee, charge, or compensation will be due the GRANTEE, nor its successors and assigns, for the exercise of the easement and right of access hereby retained and reserved by the United States.

In exercising such easement and right of access, neither the GRANTEE nor its successors and assigns, as the case may be, shall have any claim at law or equity against the United States or any officer or employee, based on actions taken by the United States or its officers, employees, agents, contractors of any tier, or servants pursuant to and in accordance with this clause. Provided, however, that nothing in this paragraph shall be considered as a waiver by the GRANTEE and its successors and assigns of any remedy available to them under the Federal Tort Claims Act.

2. "AS IS"

The GRANTEE acknowledges that it has inspected or has had the opportunity to inspect the Property and accepts the condition and state of repair of the Property. The GRANTEE understands and agrees that the Property is conveyed "AS IS" without any representation, warranty, or guaranty by the GRANTOR as to quantity, quality, title, character, condition, size, or kind, or that the same is in a suitable condition or fit to be used for the purposes intended by the GRANTEE, and no claim for allowance or deduction upon such grounds will be considered.

No warranties, either express or implied, are given with regard to the condition of the Property, including, without limitation, whether the Property does or does not contain asbestos or lead-based paint. The GRANTEE shall be deemed to have relied solely on its own judgment in assessing the condition of the Property, including, without limitation, any asbestos, lead-based paint, or other conditions on the Property. The failure of the GRANTEE to inspect or to exercise due diligence to be fully informed as to the condition of the Property will not constitute grounds for any claim or demand against the GRANTOR.

Nothing in this "As Is" provision will be construed to modify or negate the GRANTOR'S obligations under the "Covenant Pursuant to Section 120(h)(3)(A)(ii) and (B) of the Comprehensive Environmental Response, Compensation, and Liability Act of 1980 (42 U.S.C. § 9620(h)(3)(A)(ii) and (B))" or any other statutory obligations.

3. HOLD HARMLESS

To the extent authorized by law, the GRANTEE, its successors and assigns, covenant and agree to indemnify and hold harmless the GRANTOR, its officers, agents, and employees from (1) any and all claims, damages, judgments, losses, and costs, including fines and penalties, arising out of the violation of the covenants, conditions, and restrictions in this Deed by the GRANTEE, its successors and assigns, and (2) any and all claims, damages, judgments, losses, and costs arising out of, or in any manner predicated upon, exposure to asbestos, lead-based paint, or other condition on any portion of the Property after the date of the conveyance herein.

The GRANTEE, for itself, its successors and assigns, covenants and agrees that the GRANTOR shall not be responsible for any costs associated with modification or termination of the covenants, conditions, and restrictions in this Deed, including without limitation, any costs associated with additional investigation or remediation of asbestos, lead-based paint, or other condition on the Property.

Nothing in this Hold Harmless provision will be construed to modify or negate the GRANTOR'S obligations under the "Covenant Pursuant to Section 120(h)(3)(A)(ii) and (B) of the Comprehensive Environmental Response, Compensation, and Liability Act of 1980 (42 U.S.C. § 9620(h)(3)(A)(ii) and (B))"or any other statutory obligations.

4. POST-TRANSFER DISCOVERY OF CONTAMINATION AND RELEASE

If an actual or threatened release of a hazardous substance is discovered on the Property after the date of the conveyance herein, the Grantee, its successors or assigns shall be responsible for such release or threatened release of such newly discovered hazardous substance unless the Grantee, or its successors or assigns is able to demonstrate that such release or threatened release of a hazardous substance was due to the Grantor's activities, use, or ownership of the Property. If the Grantee or its successors or assigns believe the newly discovered hazardous substance is due to the Grantor's activities, use, or ownership of the Property, the Grantee or its successors or assigns shall immediately secure the site and notify the Grantor of the existence of the hazardous substance and the Grantee or its successors or assigns shall not further disturb or allow the disturbance of such hazardous substance without the prior written permission of the Grantor.

The Grantee, for itself, its successors and assigns, as part of the consideration for the

conveyance of the Property, hereby releases the Grantor from any liability or responsibility for any claims arising solely out of the release or threatened release of any hazardous substance on the Property occurring after the date of the conveyance herein where such hazardous substance was placed on the Property by the Grantee, or its successors, assigns, employees, invitees, agents, contractors, or any person other than the Grantor after the date of the conveyance herein. This "Post-Transfer Discovery of Contamination and Release" provision shall not affect the Grantor's responsibilities to conduct response actions or corrective actions that are required by applicable laws, rules and regulations, or the Grantor's obligation under the "Covenant Pursuant to Sections 120(h)(3)(A)(ii) and (B) of the Comprehensive Environmental Response, Compensation, and Liability Act of 1980 (42 U.S.C. §§ 9620(h)(3)(A)(ii) and (B))."

5. ENVIRONMENTAL PROTECTION PROVISIONS

The Environmental Protection Provisions are in Exhibit C-1, more particularly described in Exhibit C-2 and shown on Exhibit C-3, which are attached hereto and made a part hereof. The GRANTEE shall neither transfer the Property, lease the Property, nor grant any interest, privilege, or license whatsoever in connection with the Property or any portion thereof without the inclusion of the Environmental Protection Provisions contained herein, and shall require the inclusion of the Environmental Protection Provisions in all further deeds, easements, transfers, leases, or grant of any interest, privilege, or license.

6. ANTI-DEFICIENCY ACT

The GRANTOR's obligation to pay or reimburse any money under this Deed is subject to the availability of funds appropriated for this purpose to the Department of the Army, and nothing in this Deed shall be interpreted to require obligations or payments by the GRANTOR in violation of the Anti-Deficiency Act, 31 U.S.C. § 1341.

7. NO WAIVER

The failure of the GRANTOR to insist in any one or more instances upon complete performance of any obligation of the GRANTEE, its successors or assigns required by the covenants, conditions, and restrictions set forth in this Deed shall not be construed as a waiver or a relinquishment of the GRANTOR's right to future performance of any such obligation of the GRANTEE or its successors or assigns required by said covenants, conditions and restrictions, and such obligations of the GRANTEE, its successors and assigns shall continue in full force and effect.

8. NON-DISCRIMINATION

The GRANTEE covenants for itself, its successors, and assigns and every successor in interest to the property hereby conveyed, or any part thereof, that the said GRANTEE and such heirs, successors, and assigns shall not discriminate upon the basis of race, color, religion, age, gender, or national origin in the use, occupancy, sale, or lease of the property, or in their employment practices conducted thereon. This covenant shall not apply, however, to the lease or rental of a room or rooms within a family dwelling unit; nor shall it apply with respect to religion to premises used primarily for religious purposes. The United States of America shall be deemed a beneficiary of this covenant without regard to whether it remains the owner of any land or interest therein in the locality of the property hereby conveyed and shall have the sole right to enforce this covenant in any court of competent jurisdiction.

9. PROTECTION OF HISTORIC PROPERTY

The GRANTEE and GRANTOR entered into a Memorandum of Understanding, along with the Confederated Tribes of the Umatilla Indian Reservation, and the Counties of Morrow and Umatilla, Oregon, in February 2021, to maintain, protect, and preserve the Property in accordance with the stipulations of the Programmatic Agreement and its Amendment for the long-term protection and preservation of the historic properties on the Property.

10. REINVESTMENT COVENANT

The GRANTEE agrees to reinvest all proceeds received from the sale, lease, or equivalent use of the Property, or any portion thereof, received by the GRANTEE during the Reinvestment Period, which shall commence from the date this deed is signed by the GRANTEE and terminate at the expiration of seven (7) years after that date, to support the economic redevelopment of, or related to, that portion of the Property conveyed to the GRANTEE. The use of such proceeds to pay for or offset the costs of public investment on, or related to, the Property for the following purposes shall be considered a use to support the economic redevelopment of, or related to, the Property:

- a. Road construction;
- b. Transportation management facilities;
- c. Storm and sanitary sewer construction;
- d. Police and fire protection facilities and other public facilities;

- e. Utility construction;
- f. Building rehabilitation;
- g. Historic property preservation;
- h. Pollution prevention equipment or facilities;
- i. Demolition;
- j. Disposal of hazardous materials and hazardous waste generated by demolition;
- k. Landscaping, grading, and other site or public improvements;
- 1. Planning for or the marketing of the redevelopment and reuse of the Property;

Other expenditures that are directly related to those listed, above, may also be considered allowable uses of the proceeds. In order for such an expenditure to be considered an allowable use of the proceeds, it must be directly related to one or more of those listed above, and directly benefit the GRANTEE'S economic redevelopment and long-term job generation efforts for the Property. In any dispute on this issue, the GRANTEE shall bear the burden of proof. At any time, the GRANTEE may request the opinion of the Army as to whether a proposed expenditure would constitute an allowable use of the proceeds and the Army shall provide such written opinion within ninety (90) days of receipt of any such written request from the GRANTEE.

The Army may recoup from the GRANTEE such portion of the proceeds received by the GRANTEE from the sale, lease, or equivalent use of the Property during the Reinvestment Period as the Army determines appropriate if the GRANTEE does not expend or obligate the said portion of the proceeds for a purpose other than for consideration to the Army, or one of the twelve (12) categories of allowable investment specified above, or as otherwise determined allowable by the Army. Following such a determination by the Army or the resolution of a dispute related to such determination, and, upon demand, funds equal to any such amounts shall be remitted by the GRANTEE to the Army within ninety (90) calendar days from the date of any such demand.

Any proceeds held or controlled by the GRANTEE upon the expiration of the Reinvestment Period and which have not been expended or dedicated by GRANTEE for the

purposes described above, shall be remitted to the Army within sixty (60) calendar days of the expiration of the Reinvestment Period unless otherwise agreed by the Parties.

EXHIBITS:	A-1	Legal Description
	A-2	Property Map
	A-3 to A-7	Water Rights Certificates
	B-1	Legal Descriptions for Reserved Easement Tracts
	B-2	Maps of Reserved Easement Tracts
	C-1	Environmental Protection Provisions
	C-2	Legal Descriptions for Environmental Protection Provisions
	C-3	Maps for Environmental Protection Provisions

THIS **QUITCLAIM** DEED **WITHOUT WARRANTY** is not subject to 10 U.S.C. § 2662.

BEFORE SIGNING OR ACCEPTING THIS INSTRUMENT, THE PERSON TRANSFERRING FEE TITLE SHOULD INQUIRE ABOUT THE PERSON'S RIGHTS, IF ANY, UNDER ORS 195.300, 195.301 AND 195.305 TO 195.336 AND SECTIONS 5 TO 11, CHAPTER 424, OREGON LAWS 2007, SECTIONS 2 TO 9 AND 17, CHAPTER 855, OREGON LAWS 2009, AND SECTIONS 2 TO 7, CHAPTER 8, OREGON LAWS 2010. THIS INSTRUMENT DOES NOT ALLOW USE OF THE PROPERTY DESCRIBED IN THIS INSTRUMENT IN VIOLATION OF APPLICABLE LAND USE LAWS AND REGULATIONS. BEFORE SIGNING OR ACCEPTING THIS INSTRUMENT, THE PERSON ACOURING FEE TITLE TO THE PROPERTY SHOULD CHECK WITH THE APPROPRIATE CITY OR COUNTY PLANNING DEPARTMENT TO VERIFY THAT THE UNIT OF LAND BEING TRANSFERRED IS A LAWFULLY ESTABLISHED LOT OR PARCEL, AS DEFINED IN ORS 92.010 OR 215.010, TO VERIFY THE APPROVED USES OF THE LOT OR PARCEL, TO DETERMINE ANY LIMITS ON LAWSUITS AGAINST FARMING OR FOREST PRACTICES, AS DEFINED IN ORS 30.930, AND TO INQUIRE ABOUT THE RIGHTS OF NEIGHBORING PROPERTY OWNERS, IF ANY, UNDER ORS 195.300, 195.301 AND 195.305 TO 195.336 AND SECTIONS 5 TO 11, CHAPTER 424, OREGON LAWS 2007, SECTIONS 2 TO 9 AND 17, CHAPTER 855, OREGON LAWS 2009, AND SECTIONS 2 TO 7, CHAPTER 8, OREGON LAWS 2010.

IN WITNESS WHEREOF, the GRANTOR has caused this Deed to be executed in its name by the

Deputy Assistant Secretary of the A2022.	rmy (Installations, Housing and Partnerships), this	_ day of
	UNITED STATES OF AMERICA	
	By:	
	By: Carla K. Coulson	
	Deputy Assistant Secretary of the Army	
	(Installations, Housing and Partnerships)	
NOTARIAL CERTIFICATE)) ss:	
DISTRICT OF COLUMBIA) 33.	
I, the undersigned, a Notary	Public in and for the District of Columbia, do hereby ce	rtify that this
day of	, 2022, Carla K. Coulson, Deputy	Assistant
Secretary of the Army (Installations	, Housing and Partnerships), known to me or proven thro	ough
satisfactory evidence of identity to b	be the person whose name is subscribed to the foregoing	document,
appeared in person and acknowledge	ed before me that the signature on the document was vol	untarily
affixed by her for the purposes there	ein stated and that she had due authority to sign the document	ment in the
capacity therein stated.		
	Notary Public	
My Commission expire	s the day of, 20	_•

ACCEPTANCE BY GRANTEE

The Columbia Development Authority, GRA	NTEE, hereby accepts this Quitelaim Deed Without
Warranty for itself, its successors and assigns	s, subject to all of the conditions, reservations, restrictions
and terms contained therein, this day of	of 2022.
	Columbia Development Authority
	By:
	Title:
STATE OF OREGON)	
) ss	
COUNTY OF)	
On this day of	, 2022, before me the undersigned, a Notary Public for
the State of Oregon, personally appeared	who stated on oath that
	of the Columbia Development Authority and is authorized
to execute the within instrument and acknow	ledged said instrument as the free and voluntary act of the
Columbia Development Authority for the use	es and purposes mentioned therein.
IN WITNESS WHEREOF, I have he	ereunto set my hand and affixed my official seal the day and
year hereinabove first written.	
	Notary Public for the State of
	Residing at:
	My Commission expires:

The preceding legal description is based on a survey by Ferguson Survey & Engineering done for Columbia Development Authority, titled "Umatilla Depot Survey", Filed in both Morrow County as Map of Survey #2016-1752D and in Umatilla County as Map of Survey #16-018-C:

BOUNDARY:

A tract of land situated in Sections 1, 12, 13 & 24, T. 4 N., R. 26 E.; Sections 4 thru 6, 17 thru 21 & 28, T. 4 N., R. 27 E.; Section 32, T. 5 N., R. 27 E., W.M., Morrow County, together with Sections 1 thru 3, 10 thru 15 and 22 thru 27, T. 4 N., R. 27 E.; Sections 34 thru 36, T. 5 N., R. 27 E., W.M., Umatilla County, Oregon, being more particularly described as follows;

Commencing at the NW corner of Section 27, T. 4 N., R. 27 E., thence S00°09'54"W along the west line of said Section 27, 183.58 ft. to the north right-of-way line of the Union Pacific Railroad, being 100.00 ft. northerly of railroad centerline station 575+17.26, said point also being the **Point of Beginning**;

Thence along the said north right-of-way of the Union Pacific Railroad as follows:

N80°34'32"W, 1,027.29 ft. to a point 100.00 ft. northerly of railroad centerline station 585+44.60, said point also being on the north line of Section 28;

Thence S89°07'56"W, 279.85 ft. to a point 50.00 ft. northerly of railroad centerline station 588+19.95, said point also being on the north line of Section 28;

Thence N80°34'32"W, 1,177.61 ft. to a point 50.00 ft. northerly of railroad centerline station 599+97.56;

Thence N09°25'28"E, 50.00 ft. to a point 100.00 ft. northerly of railroad centerline station 599+97.56;

Thence N80°34'32"W, 499.91 ft. to a point 100.00 ft. northerly of railroad centerline station 604+97.47;

Thence S09°25'28"W, 50.00 ft. to a point 50.00 ft. northerly of railroad centerline station 604+97.47;

Thence N80°34'32"W, 2,390.22 ft. to a point 50.00 ft. northerly of railroad centerline station 628+87.68, said point also being on west line of said Section 21;

Thence N00°44'26"W, 50.80 ft. to a point 100.00 ft. northerly of railroad centerline station 628+96.65, said point also being on west line of said Section 21;

Thence N80°34'32"W, 5,343.53 ft. to a point 100.00 ft. northerly of railroad centerline station 682+40.18, said point also being on west line of Section 20, T. 4 N., R. 27 E.

Thence S00°38'34"E, 50.78 ft. to a point 50.00 ft. northerly of railroad centerline station 682+31.30, said point also being on west line of said Section 20;

Thence N80°34'32"W, 4,001.60 ft. to a point 50.00 ft. northerly of railroad centerline station TS 722+32.90, being the point of curve of an 108.22 ft. long offset spiral curve;

Thence along the said offset spiral curve (the chord of which bears N80°29'07"W, 108.22 ft.), 108.22 ft. to a point 50.00 ft. northerly of railroad centerline station SC 723+41.36, being the point of curve of an 11,410.47 ft. radius curve.

Thence along the said 11,410.47 ft. radius curve (the chord of which bears N76°25'01"W, 1,547.22 ft.), 1,548.41 ft. to a point 50.00 ft. northerly of railroad

002403-REV 4.docx 1 of 8

Disposal to Columbia Development Authority, Parcel 1

centerline station 738+96.55, said point also being on the east line of Section 24, T. 4 N, R. 27 E.;

Thence N00°38'11"W, 52.62 ft. to a point 100.00 ft. northerly of railroad centerline station 739+13.05, said point also being on the east line of said Section 24;

Thence along an offset spiral curve (the chord of which bears N72°16'19"W, 106.10 ft.), 106.10 ft. to a point 100.00 ft. northerly of railroad centerline station 740+19.82, being the point of curve of an 11,360.47 ft. radius curve.

Thence N72°11'03"W, 2,679.54 ft. to its intersection of the north-south center of section line of Section 24, T. 4 N., R. 26 E., and the north line of the Union Pacific Railroad Right-of-way, said point being marked with a U.S. Army Corps of Engineers (USACE) brass cap monument designated A-1;

Thence N00°43'06"W along the said north-south center of section line of Section 24, 1,546.95 ft. to the monument designated A-2 marking the said N1/4 corner of Section 24;

Thence N00°53'11"W along the north-south center of section line of Section 13, T. 4 N., R. 26 E., 2,648.76 ft. to USACE brass cap designated 11-1D;

Thence continuing N00°53'11"W along the said north-south center of section line, 2,646.06 ft. to the G.L.O. brass cap monument designated A-3 marking the said N1/4 of Section 13;

Thence N01°31'38"W along the north-south center of section line of Section 12, T. 4 N., R. 26 E., 5,378.50 ft. to the G.L.O. brass cap monument designated A-4, marking the N1/4 corner of said Section 12;

Thence N00°16′19"W along the north-south center of section line of Section 1, T. 4 N., R. 26 E., 5,346.96 ft. to a 5/8 pin with a 1-1/2" aluminum cap designated 10-2, marking the N1/4 corner of said Section 1;

Thence N88°57'44"E, 925.86 to a G.L.O. brass cap monument marking the S1/4 corner of Section 36, T. 5 N., R. 26 E., W.M.;

Thence along the south line of said Section 36, N89°03'12"E, 2,679.83 ft. to a brass cap monument marking the SE corner of said Section 36;

Thence N89°05'20"E, 5,238.82 ft. to the brass cap monument marking the SE corner of Section 31, T. 5 N., R. 27 E.;

Thence N00°54'32"W, 5,261.14 ft. to the brass cap monument marking the NE corner of said Section 31;

Thence N89°20'32"E, 5,298.65 ft. to the NE corner of Section 32, T. 5 N., R. 27 E.;

Thence S00°57'35"E, 5,268.11 ft. to the brass cap monument designated A-9 marking the SE corner of said Section 32;

Thence N89°19'15"E, 5,298.38 ft. to a monument marked with the GLO brass cap monument;

Thence N01°04'35"W along the west line of said Section 34, 2,631.73 ft. to the W1/4 of said section, being marked with a brass cap monument;

Thence continuing along the said west line, N01°04'52"W, 2,631.74 ft. to the NW corner of said Section 34, being marked with a brass cap monument;

Thence N89°28'06"E along the north line of said Section 34, 2,649.74 ft. to the N1/4 corner of said Section 34, being marked with a brass cap monument;

Thence continuing along the said north line, N89°28'06"E, 2,649.59 ft. to the NE corner of said Section 34, being marked with brass cap monument;

002403-REV 4.docx 2 of 8

Disposal to Columbia Development Authority, Parcel 1

Thence S01°08'12"E along the east line of said Section 34, 2,626.01 ft. to the E1/4 of said Section 34, being marked with an U.S. Army Corps of Engineers (USACE) monument, designated B-2;

Thence N89°20'13"E along the east-west center of section line of Section 35, T. 5 N., R. 27 E., 5,273.60 ft. to the W1/4 corner of said Section 35, being marked with an USACE brass monument, designated 19-2;

Thence N89°15'32"E along the east-west center of section line of Section 36, T. 5 N., R. 27 E., 2,626.27 ft. to an USACE brass monument, designated 20-1D;

Thence S00°34′59″E, 2,626.83 ft. to an aluminum monument, designated C-1, on the south line of said Section 36;

Thence S89°17'38"W along the said south line of Section 36, 596.10 ft. to the N1/4 of Section 1, T. 4 N., R. 27 E., being marked with an USACE brass monument, designated 20-4;

Thence S00°30'43"E along the north-south center of section line of said Section 1, 5,377.09 ft. to the 1/4 corner common to Section 1 & 12, being marked with an USACE brass monument, designated 1-2;

Thence S00°42'38"E along the north-south center of section line of said Section 12, 5,291.82 ft. to the 1/4 corner common to Section 12 & 13, being marked with an USACE brass monument, designated A-2;

Thence S00°43'33"E along the said north-south center of section line, 5,293.37 ft. to the 1/4 corner common to Sections 13 & 24, said point being marked with a brass cap monument;

Thence S00°46'23"E along the north-south center of section line of Section 24, 5,292.28 ft. to the 1/4 corner common to Sections 24 & 25, said point being marked with a brass cap monument;

Thence S00°40'09"E along the north-south center of section line of Section 25, 2,041.99 ft. to a point designated as G2-2, said point being at the intersection of the east line of Section 25 and the north right-of-way line of the Union Pacific Railroad;

Thence along the north right-of-way line of the Union Pacific railroad on a 5,583.27 ft. radius curve (the chord of which bears \$78°40'09"W, 546.58 ft.), 546.80 ft. to a point being 150.00 ft. northerly of railroad centerline station 460+00;

Thence continuing along said railroad right-of-way, S08°31'30"E, 100.00 ft. to a point being 50.00 ft. northerly of railroad centerline station 460+00;

Thence along a 5,683.27 ft. radius curve (the chord of which bears S82°44'55"W, 252.65 ft.), 252.67 ft. to a point 50.00 ft. northerly of railroad centerline station 462+54.90;

Thence continuing along said railroad right-of-way on a 5,683.27 ft. radius curve (the chord of which bears S88°07'12"W, 812.22 ft.) 812.91 ft. to a point being 50.00 ft. northerly of railroad centerline station 470+74.96;

Thence continuing along said railroad right-of-way on a 5,683.27 ft. radius curve (the chord of which bears N84°10'44"W, 714.38 ft.), 714.85 ft. to a point being 50.00 ft. northerly of railroad centerline station 477+09.50;

Thence N80°34'34"W, 351.96 ft. to a point 50.00 ft. northerly of railroad centerline station 467+61.46, said point being on the west line of Section 25;

Thence N00°37'56"W, 50.78 ft. to a point 100.00 ft. northerly of railroad centerline station 467+70.33, said point also being on the west line of Section 25;

Thence N80°34'32"W, 5,388.14 ft. to a point 100.00 ft. northerly of railroad centerline station 521+58.46, said point being on the west line of Section 26;

002403-REV 4.docx 3 of 8

Thence S00°10'23"E, 50.71 ft. to a point 50.00 ft. northerly of railroad centerline station 521+50.01, said point also being on the west line of Section 26;

Thence N80°34'32"W, 1,848.63 ft. to a point 50.00 ft. northerly of railroad centerline station 539+98.64;

Thence N09°25'28"E, 50.00 ft. to a point 100.00 ft. northerly of railroad centerline station 539+98.64;

Thence N80°34'32"W, 999.82 ft. to a point 100.00 ft. northerly of railroad centerline station 549+98.46;

Thence S09°25'28"W, 50.00 ft. to a point 50.00 ft. northerly of railroad centerline station 549+98.46;

Thence N80°34'32"W, 2,510.70 ft. to a point 50.00 ft. northerly of railroad centerline station 575+09.09, said point also being on the west line of Section 27;

Thence N00°09'54"E along the said west line of Section 27, 50.66 ft. to the **Point of Beginning**.

Contains 17,148.75 Ac., more or less.

Excluding the following parcels:

CAMP UMATILLA:

The preceding legal description is based on a survey by Ferguson Survey & Engineering done for Oregon Military Department, titled "Camp Rees License Boundary". Filed in both Morrow County as Map of Survey #2014-1712C and in Umatilla County as Map of Survey #14-119-B.

A parcel of land located in Sections 1, 12 and 13, Township 4 North, Range 26 East; Sections 4 thru 9, 16 thru 18, 20 and 21, Township 4 North, Range 27 East, W.M. of Morrow County, Oregon and also Sections 3, 10, 15, 22 and 27, Township 4 North, Range 26 East, W.M. of Umatilla County, Oregon and being more particularly described as follows:

BEGINNING at "Camp Rees Monument #1", said point being 504.72 ft. south and 3,766.61 ft. east of the Umatilla County Surveyor's brass cap monument marking the NW Corner of Section 27, T.4N., R27E., W.M.;

Thence N79°37'06.7"W, 9,393.164 ft. to "Camp Rees Monument #2"

Thence N00°48'47.3"W, 6,689.164 ft. to "Camp Rees Monument #3"

Thence S89°15'18.1"W, 7,404.863 ft. to "Camp Rees Monument #4"

Thence S00°39'49.6"E, 61.642 ft. to "Camp Rees Monument #5"

Thence S89°24'47.6"W, 5,818.500 ft. to "Camp Rees Monument #6", said monument being 60.00 ft. east of the North – South center of Section line of Section 13, T.4N., R.26E., W.M., when measure perpendicular to said line;

Thence N00°53'11.3"W, parallel to and 60.00 east of said center of Section line, 2,646.395 ft. to "Camp Rees Monument #7";

Thence N01°31'37.8"W, parallel to and 60.00 east of the North – South center of Section line of Section 12, T.4N., R.26E., W.M., 5,378.179 ft. to "Camp Rees Monument #8";

002403-REV 4.docx 4 of 8

Thence N00°16′19.3″W, parallel to and 60.00 east of the North – South center of Section line of Section 1, T.4N., R.26E., W.M., 4,235.533 ft. to "Camp Rees Monument #9";

Thence N58°28'38.2"E, 2,069.802 to "Camp Rees Monument #10", said monument being 60.00 ft. south of the Township Line between T.4N. and T.5N., R.26E., W.M., when measure perpendicular to said line;

Thence N89°03'12.4"E, parallel to and 60.00 south of said township line, 1,776.749 to "Camp Rees Monument #11";

Thence N89°05'19.5"E, parallel to and 60.00 south of the Township Line between T.4N. and T.5N., R.27E., W.M., 5,238.635 ft. to "Camp Rees Monument #12"; Thence N89°23'45.1"E, parallel to and 60.00 south of the said Township Line, 2,650.797 ft. to "Camp Rees Monument #13";

Thence N89°26'20.5"E, parallel to and 60.00 south of the said Township Line, 2,652.417 ft. to "Camp Rees Monument #14";

Thence N89°19'14.7"E, parallel to and 60.00 south of the said Township Line, 3,284.279 ft. to "Camp Rees Monument #15";

Thence S25°14'41.2"W, 2,412.073 ft. to "Camp Rees Monument #16";

Thence N89°14'20.5"E, 5,481.088 ft. to "Camp Rees Monument #17";

Thence S00°46'58.9"E, 335.826 ft. to "Camp Rees Monument #18";

Thence S22°30'46.5"W, 543.738 ft. to "Camp Rees Monument #19";

Thence S00°46'34.1"E, 309.400 ft. to a 3-1/2" dia. aluminum capped monument marked "Industrial Area #002";

Thence S00°42'18"E, 1496.920 ft. to "Camp Rees Monument #20";

Thence S00°01'32"E, 379.970 ft. to a 3-1/2" dia. aluminum capped monument marked "Industrial Area #001";

Thence S89°15′56″W, 1,608.230 ft. to a 3-1/2″ dia. aluminum capped monument marked "Industrial Area #018";

Thence S89°13'30.3"W, 937.544 ft. to "Camp Rees Monument #22";

Thence S00°46'01.9"E, 209.563 ft. to "Camp Rees Monument #23";

Thence S88°46'19.7"W, 297.399 ft. to "Camp Rees Monument #24";

Thence S00°44'26.3"E, 5,945.962 ft. to "Camp Rees Monument #25";

Thence N89°16'21.9"E, 3,448.664 ft. to "Camp Rees Monument #26";

Thence S00°44'17.6"E, 1,278.213 ft. to "Camp Rees Monument #27";

Thence N89°16'47.2"E, 60.000 ft. to "Camp Rees Monument #28";

Thence S00°45'32.5"E, 3,033.303 ft. to "Camp Rees Monument #29", and the beginning of a 600.00 ft. radius curve to the right;

Thence along said 600.00 ft. radius curve right, 471.831 ft. (the long chord of which bears S21°46'09.2"W, 459.767 ft.) to "Camp Rees Monument #30";

Thence S44°17'50.9"W, 1,489.323 ft. to "Camp Rees Monument #31", and the beginning of a 500.00 ft. radius curve to the left;

Thence along said 500.00 ft. radius curve left, 386.906 ft. (the long chord of which bears \$22°07'45.8"W, 377.325 ft.) to "Camp Rees Monument #32";

Thence S00°02'19.3"E, 1,458.622 ft. to "Camp Rees Monument #33";

Thence N89°18'29.7"E, 2,220.800 ft. to "Camp Rees Monument #34";

Thence S00°37'12.2"E, 2,819.455 ft. to "Camp Rees Monument #35";

Thence S87°54'07.5"W, 578.034 ft. to "Camp Rees Monument #1" and the **POINT OF BEGINNING**.

Contains 7,500.03 Acres, more or less.

002403-REV 4.docx 5 of 8

Tract E (Portion), Disposal to Columbia Development Authority, Parcel 2:

The preceding legal description is based on a survey by Ferguson Survey & Engineering done for Columbia Development Authority, titled "Umatilla Depot Survey". Filed in both Morrow County as Map of Survey #2016-1752D and in Umatilla County as Map of Survey #16-018-C:

Refer to Sheet 5, Detail 5-1, 5-2 & 5-3 and Sheet 9, Detail 9-2 of the said surveys.

A tract of land situated in Sections 1, 12, & 13, T. 4 N., R. 26 E.; Section 6, T. 4 N., R. 27 E., W.M., Morrow County, being more particularly described as follows;

Commencing at a 5/8 pin with a 1-1/2" aluminum cap designated 10-2, marking the N1/4 corner of said Section 1, thence S00°16'19"E, 933.46 ft along the north-south center section line of said Section 1 to monument designated as D2-1 and the **True Point of Beginning**;

Thence continuing S00°16'19"E, 4,413.50 ft along the north-south center of section line of Section 1, G.L.O. brass cap monument designated A-4, marking the S1/4 corner of said Section 1;

Thence S01°31'38"E along the north-south center of section line of Section 12, T. 4 N., R. 26 E., 5,378.50 ft. to the G.L.O. brass cap monument designated A-3, marking the S1/4 corner of said Section 12;

Thence S00°53'11"E along the said north-south center of section line of Section 13, T. 4 N., R. 26 E., 2,646.06 ft. to USACE brass cap designated 11-1D;

Thence N89°07'00"E, 60 ft. to "Camp Rees Monument #6", said monument being 60.00 ft. east of the North – South center of Section line of Section 13, T.4N., R.26E., W.M., when measure perpendicular to said line;

Thence N00°53'11.3"W, parallel to and 60.00 east of said center of Section line, 2,646.395 ft. to "Camp Rees Monument #7";

Thence N01°31'37.8"W, parallel to and 60.00 east of the North – South center of Section line of Section 12, T.4N., R.26E., W.M., 5,378.179 ft. to "Camp Rees Monument #8":

Thence N00°16'19.3"W, parallel to and 60.00 east of the North – South center of Section line of Section 1, T.4N., R.26E., W.M., 4,235.533 ft. to "Camp Rees Monument #9";

Thence N58°28'38"E, 2,069.80 to "Camp Rees Monument #10", said monument being 60.00 ft. south of the Township Line between T.4N. and T.5N., R.26E., W.M., when measure perpendicular to said line;

Thence N89°03'12.4"E, parallel to and 60.00 south of said township line, 1,776.749 to "Camp Rees Monument #11";

Thence N89°05'20"E, parallel to and 60.00 south of the Township Line between T.4N. and T.5N., R.27E., W.M., 2,200.98 ft., to the west line of the "North Access Easement granted to Camp Umatilla", 30 ft west of the centerline described as being N89°05'20"E, 2,214.02 ft from the SW corner of Section 31, T.5N., R.27E., W.M., thence along a 719 ft radius curve to the west, 62.64 ft (the long chord of which bears S17°33'32"E, 62.63 ft);

Thence S89°05'20"W, along the south line of said Section 31, 2,182.18 ft. to a brass cap monument marking the SE corner of said Section 36;

Thence along the south line of said Section 36, S89°03'12"W, 1,872.47 ft. to monument D2-7;

002403-REV 4.docx 6 of 8

UMATILLA CHEMICAL DEPOT

Disposal to Columbia Development Authority, Parcel 1

9,511.37 Ac.

```
Thence S42°19'39"W, 94.15 ft. to monument D2-6;
Thence S73°38'15"W, 516.28 ft. to monument D2-5;
Thence S52°44'10"W, 275.06 ft. to monument D2-4;
Thence S38°31'04"W, 356.38 ft. to monument D2-3;
Thence S58°28'38"W, 526.23 ft. to monument D2-2;
Thence S84°17'55"W, 281.73 ft. to monument D2-1 and the True Point of Beginning;
```

Contains 28.07 Acres, more or less.

OREGON DoT (Interstate 82):

The preceding legal description is based on a survey by Ferguson Survey & Engineering done for Columbia Development Authority, titled "Umatilla Depot Survey". Filed in both Morrow County as Map of Survey #2016-1752D and in Umatilla County as Map of Survey #16-018-C:

Refer to Sheet 7, Details 7-2 & 7-3 and Sheet 8, Detail 8-1 of the said surveys.

(NOTE: All Stations referred to below are South Bound I-82, freeway centerline stations, and all offsets called from said stations are measured at right angles to the freeway centerline).

A tract of land situated in the west 1/2 of Sections 13 & 24, and in the NW1/4 of Section 25, T.4N., R.27E., W.M., Umatilla County, Oregon, being more particularly described as follows;

Beginning at a point on the north-south center of section line of Section 13, said point being S00°43'33"E, 256.44 ft., and also being 85.00 westerly of station 516+08.60;

Thence S00°43'33"E along the said north-south center of section line, 5,036.94 ft. to the 1/4 corner common to Sections 13 & 24, said point being marked with a brass cap monument;

Thence S00°46'23"E along the north-south center of section line of Section 24, 5,292.28 ft. to the 1/4 corner common to Sections 24 & 25, said point being marked with a brass cap monument;

Thence S00°40'09"E along the north-south center of section line of Section 25, 943.16 ft. to a point(designated as point G2-1);

Thence S23°17'16"W, 802.65 ft. to a point being 340.00 ft. south easterly of station CS636+33.39;

Thence S36°21'59"W, 744.70 ft. to a point 417.09 ft. south easterly of station 641+67.86, said point also being on the northern right of way of the Union Pacific Railroad, lying on a 5,683.27 ft. radius curve;

Thence on the said northerly right of way along the said 5,683.27 ft. radius curve (the chord of which bears S88°07'12"W, 812.22 ft.) 812.92 ft. to a point being 125.00 ft. north westerly of station 647+72.71;

Thence N46°15'09"E, 639.35 ft. to a point 125.00 ft. north westerly of station 641+33.36;

Thence N43°12'15"E, 482.83 ft. to a point 130.00 ft. north westerly of station PCS 636+33.39;

002403-REV 4.docx 7 of 8

Disposal to Columbia Development Authority, Parcel 1

Thence N36°33'09"E, 218.28 ft. to a point 125.00 ft. north westerly of station 633+99.40;

Thence N58°16'03"W, 125.00 ft. to a point 250.00 ft. north westerly of station 633+99.40;

Thence N31°35'03"E, 262.77 ft. to a point 230.00 ft. north westerly of station 630+99.42;

Thence N19°43'57"E, 175.82 ft. to a point 230.00 ft. north westerly of station 628+99.43

Thence N08°22'00"W, 185.81 ft. to a point 300.00 ft. north westerly of station 626+99.44;

Thence N26°24'59"W, 491.10 ft. to a point 550.00 ft. westerly of station 621+99.47;

Thence N31°37'45"E, 467.59 ft. to a point 300.00 ft. westerly of station 617+99.50;

Thence N18°58'04"E, 637.33 ft. to a point 85.00 ft. westerly of station 611+99.53;

Thence N00°44′50″W, 7,456.185 ft. to a point 85.00 ft. westerly of station PT 537+43.34, being the point of beginning for an offset centerline spiral;

Thence 403.02 ft. along the said offset spiral (the chord of which bears N00°04'41"W, 402.99 ft.) to a point 85.00 ft. westerly of station PCS 533+43.37, being the point of beginning for a 5,814.18 ft. radius curve;

Thence along the said 5,814.18 ft. radius curve (the chord of which bears N09°55'39"E, 1753.72 ft.), 1,760.44 ft. to the **POINT OF BEGINNING.**

Containing 109.27 Acres.

Aggregated Total 9,511.37 Ac.

Excepting and Reserving the mineral interests in the Bureau of Land Management, Department of Interior in the following areas:

All those portions of Sections 2, 10, 12, 14, 22, 24 & 26 of Township 4 North, Range 27 East in Umatilla County; Sections 4, 6, 8, 18, 20 & 28 of Township 4 North, Range 27 East in Morrow County; Sections 12 & 24 Township 4 North, Range 26 East, in Morrow County.

By: FERGUSON SURVEY & ENG.

Chkd: JEF 11 Mar 2016

Amend: JEF 6 Jul 2017 (Added Mineral Exception & Reservation)
Amend: OJV 8 Aug 2018 (Removed Non-mineral Reservations)

Amend: JEF 18 Nov 2020 (Removed portion of Tract E)

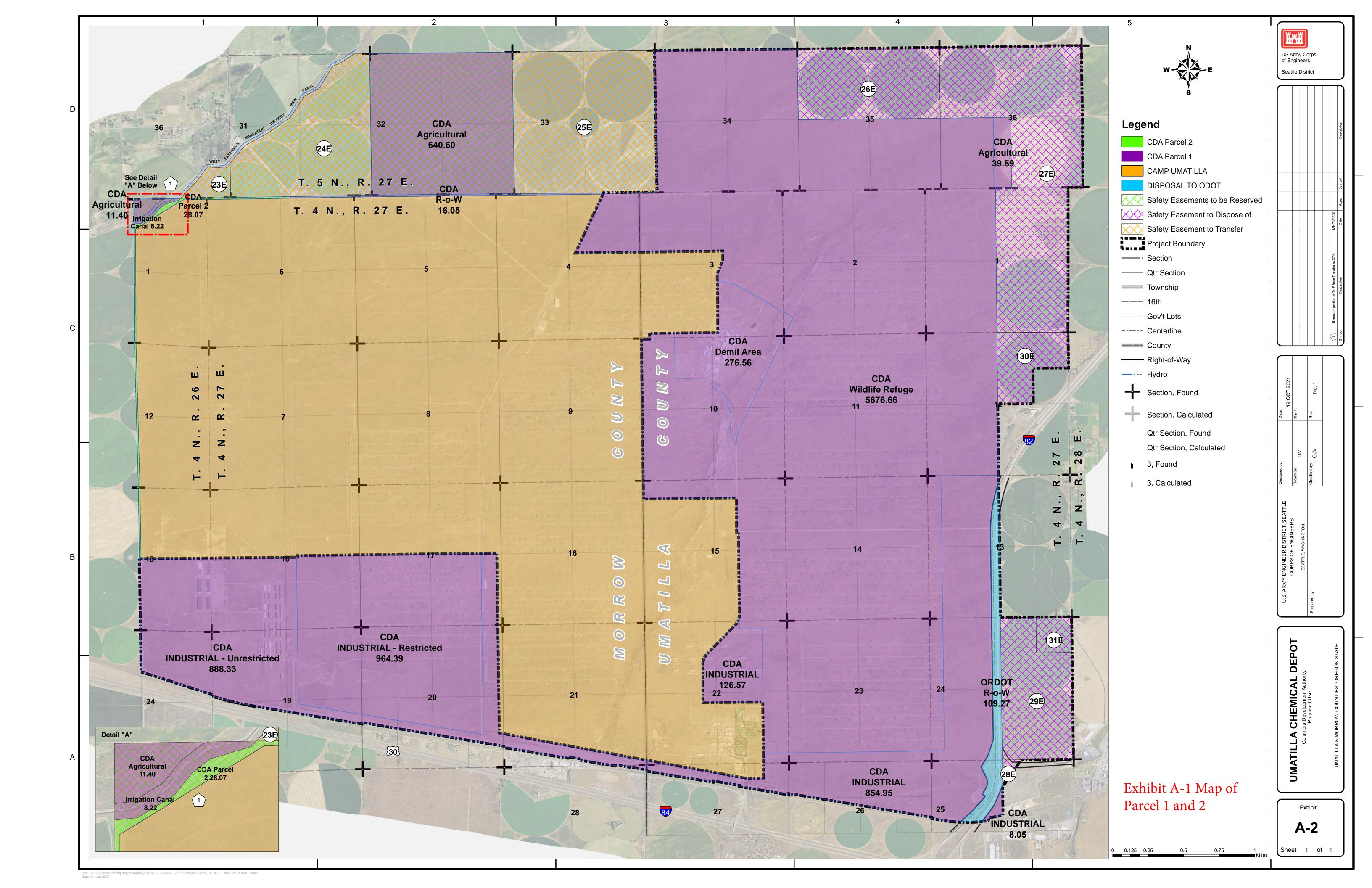
Amend: GM 09 Sep 2021 (Added verbiage regarding disposals)

Amend: JEF 21 Jan 2022 (Adjusted Final Acreage)

Map: - CDA - FINAL DISPOSAL -.mxd

GIS: \\ Military\UMADA - UMATILLA\Project-Map\Active

Doc: 002403-REV 4.docx



DEED WITHOUT WARRANTY UMATILLA CHEMICAL DEPOT MORROW AND UMATILLA COUNTIES STATE OF OREGON

This DEED is made and entered into this day of , 2022, by
and between the UNITED STATES OF AMERICA (hereinafter the "GRANTOR" or "United
States"), acting by and through the Deputy Assistant Secretary of the Army (Installations,
Housing and Partnerships), pursuant to delegations of authority from the Secretary of the Army,
under and pursuant to the powers and authority contained in the Defense Base Closure and
Realignment Act of 1990, as amended (10 U.S.C. § 2687 note, hereinafter the "BRAC Law"),
and delegations and regulations promulgated thereunder, and the Columbia Development
Authority, organized and existing as provided by the terms and provisions of an
intergovernmental agreement entered into pursuant to ORS Chapter 190, dated May 15, 1995, as
amended, between the County of Morrow and the County of Umatilla, both political subdivisions
of the State of Oregon, the Port of Morrow and the Port of Umatilla, both port districts and
municipal corporations of the State of Oregon, and the Confederated Tribes of the Umatilla
Indian Reservation, a Federally recognized Indian Tribe, (hereinafter the "GRANTEE").

WITNESSETH THAT:

For \$1,000,000 and other good and valuable consideration, the receipt and sufficiency of which is hereby acknowledged, and subject to the reservations set forth below, the GRANTOR does hereby BARGAIN, SELL, GRANT AND CONVEY WITHOUT WARRANTY, EXPRESS OR IMPLIED, unto the GRANTEE, its successors and assigns, all right, title, and interest of the GRANTOR in the Property, situate, lying and being in the Counties of Morrow and Umatilla, in the State of Oregon, containing approximately 9,511.46 acres in fee, more particularly described in Exhibit A-1 and shown on Exhibit A-2, together with State of Oregon Certificates of Water Rights 33765 and 33988 (Exhibits A-3 and A-4 respectively) that are used in connection with water wells located within this area, and the following water rights certificates or portions thereof only, and not to include the underlying land; Certificates of Water Rights 91002 and 91131 (Exhibits A-5 and A-6 respectively) and one half of the general industrial water right which was formerly identified as a fire protection water right as set forth in Certificate of Water Right 33779 (Exhibit A-7) that are being used at

water well locations on lands outside of the 9,511.46 fee acres. The 9,511.46 acres and the Certificates of Water Rights to be conveyed to the GRANTEE are hereinafter referred to as the "Property".

SUBJECT TO all valid and existing restrictions, reservations, covenants, conditions,
and easements including, but not limited to, rights-of-way for railroads, highways, pipelines, and
public utilities, if any, whether of public record or not, an Easement and Equitable Servitude
recorded in the records of Umatilla County, Oregon under recording no.
; and Morrow County, Oregon under the recording no.

RESERVING TO the GRANTOR, the following easements and water rights over the Tracts of land described and depicted in Exhibits B-1 and B-2:

Temporary Water Pipeline Easement and Temporary Water Rights Reservation:

A temporary and assignable non-exclusive easement and right-of-way for a term of seven (7) years in, on, over, and across Tract Nos. 101E-1, 101E-2, 113E-1, 113E-2, 113E-3 and 113E-4, for the location, construction, operation, maintenance, alteration, repair, and patrol of water pipelines and appurtenances, including but not limited to a water tower and pumps and pump houses, above and below the ground; together with the reserved right to withdraw water in the amount of 996 gallons per minute for a seven (7) year term from Wells #4 and/or 5 in accordance with Water Rights Certificate(s) 33765 and/or 33988 and together with the right to trim, cut, fell, and remove therefrom all trees, underbrush, obstructions, and other vegetation, structures, or obstacles within the limits of the right-ofway: reserving, however, to the GRANTEE, its heirs, successors, and assigns, all such rights and privileges as may be used without interfering with or abridging the rights and easement hereby acquired; subject, however, to existing easements for public roads and highways, public utilities, railroads, and pipelines. Upon termination of this easement, all fixtures and facilities may be removed by the Grantor or abandoned in place. The GRANTOR may release this easement prior to the expiration of the seven (7) year term by delivering a notice in recordable form to the GRANTEE that is intended to provide notice of the termination of the reserved easement.

Perpetual Road Easements:

A perpetual and assignable non-exclusive easement and right-of-way in, on, over, and across Tract Nos. 102E-3 and E2E-11 for the location, construction, operation, maintenance, alteration, and replacement of roads and appurtenances thereto; together

with the right to trim, cut, fell, and remove therefrom all trees, underbrush, obstructions, and other vegetation, structures, or obstacles within the limits of the right-of-way; reserving, however, to the GRANTEE, its heirs, successors, and assigns, all such rights and privileges as may be used without interfering with or abridging the rights and easement hereby acquired, including the right to cross over or under the right-of-way as access to their adjoining land; subject, however, to existing easements for public roads and highways, public utilities, railroads, and pipelines.

Temporary Road Easements:

A temporary and assignable non-exclusive easement and right-of-way for a term of seven (7) years in, on, over, and across Tract Nos. 102E-1, 102E-2, 102E-4, 102E-5, 102E-6, 102E-7, 102E-8, 102E-9, 102E-10, for the location, construction, operation, maintenance, alteration, and replacement of roads and appurtenances thereto; together with the right to trim, cut, fell, and remove therefrom all trees, underbrush, obstructions, and other vegetation, structures, or obstacles within the limits of the right-of-way; reserving, however, to the GRANTEE, its heirs, successors, and assigns, all such rights and privileges as may be used without interfering with or abridging the rights and easement hereby acquired, including the right to cross over or under the right-of-way as access to their adjoining land; subject, however, to existing easements for public roads and highways, public utilities, railroads, and pipelines. Upon termination of this easement, all roads and appurtenances may be removed by the Grantor or abandoned in place. The GRANTOR may release this easement prior to the expiration of the seven (7) year term by delivering a notice in recordable form to the GRANTEE that is intended to provide of the termination of the reserved easement.

Perpetual Railroad Easements:

A perpetual and assignable non-exclusive easement and right-of-way in, on, over, and across Tracts Nos. 103E-1, 103E-2 and 103E-3 for the location, construction, operation, maintenance, alteration, and replacement of a railroad and appurtenances thereto; together with the right to trim, cut, fell, and remove therefrom all trees, underbrush, obstructions, and other vegetation, structures, or obstacles within the limits of the right-of-way; reserving, however, to the GRANTEE, its heirs, successors, and assigns, all such rights and privileges as may be used without interfering with or abridging the rights and easement hereby acquired, including the right to cross over or under the right-of-way as access to their adjoining land and the right to cross over the right-of-way with power transmission lines and related utilities; subject, however, to existing easements for public roads and highways, public utilities, railroads and pipelines.

Temporary Sanitary Sewer and Storm Drain Pipeline Easement:

A temporary and assignable non-exclusive easement and right-of-way for a term of seven (7) years in, on, over, and across Tract No. 104E for the location, construction, operation, maintenance, alteration, repair, and patrol of sanitary sewer and storm drain pipelines, above and below the ground; together with the right to trim, cut, fell, and remove therefrom all trees, underbrush, obstructions, and other vegetation, structures, or obstacles within the limits of the right-of-way; reserving, however, to GRANTEE, its heirs, successors, and assigns, all such rights and privileges as may be used without interfering with or abridging the rights and easement hereby acquired; subject, however, to existing easements for public roads and highways, public utilities, railroads, and pipelines. Upon termination of this easement, all fixtures and facilities may be removed by the Grantor or abandoned in place. The GRANTOR may release this easement prior to the expiration of the seven (7) year term by delivering a notice in recordable form to the GRANTEE that is intended to provide notice of the termination of the reserved easement.

Perpetual Electrical Power Transmission Line Easements:

A perpetual and assignable non-exclusive easement and right-of-way in, on, over, and across Tracts Nos. 105E-3 and 105E-12 for the location, construction, operation, maintenance, alteration, repair, and patrol of electrical power transmission lines, above and below the ground; together with the right to trim, cut, fell, and remove therefrom all trees, underbrush, obstructions, and other vegetation, structures, or obstacles within the limits of the right-of-way; reserving, however, to GRANTEE, its heirs, successors, and assigns, all such rights and privileges as may be used without interfering with or abridging the rights and easement hereby acquired; subject, however, to existing easements for public roads and highways, public utilities, railroads, and pipelines.

Temporary Electrical Power Transmission Line Easements:

A temporary and assignable non-exclusive easement and right-of-way for a term of seven (7) years in, on, over, and across Tracts Nos. 105E-1, 105E-2, 105E-4, 105E-5, 105E-6, 105E-7, 105E-10, 105E-11, and 105E-13 for the location, construction, operation, maintenance, alteration, repair, and patrol of electrical power transmission lines, above and below the ground; together with the right to trim, cut, fell, and remove therefrom all trees, underbrush, obstructions, and other vegetation, structures, or obstacles within the limits of the right-of-way; reserving, however, to GRANTEE, its heirs, successors, and assigns, all such rights and privileges as may be used without interfering with or abridging the rights and easement hereby acquired; subject, however, to existing easements for public roads and highways, public utilities, railroads, and pipelines. Upon termination of

this easement, all fixtures and facilities may be removed by the Grantor or abandoned in place. The GRANTOR may release this easement prior to the expiration of the seven (7) year term by delivering a notice in recordable form to the GRANTEE that is intended to provide notice of the termination of the reserved easement.

Perpetual Telecommunication Line Easements:

A perpetual and assignable non-exclusive easement and right-of-way in, on, over, and across Tract No. 107E-1 for the location, construction, operation, maintenance, alteration, repair, and patrol of telecommunication lines, above and below the ground; together with the right to trim, cut, fell, and remove therefrom all trees, underbrush, obstructions, and other vegetation, structures, or obstacles within the limits of the right-of-way; reserving, however, to GRANTEE, its heirs, successors, and assigns, all such rights and privileges as may be used without interfering with or abridging the rights and easement hereby acquired; subject, however, to existing easements for public roads and highways, public utilities, railroads, and pipelines.

Temporary Telecommunication Line Easements:

A temporary and assignable non-exclusive easement and right-of-way for a term of seven (7) years, in, on, over, and across Tracts Nos. 107E-3, 107E-4, 107E-6, 107E-7 and 107E-8 for the location, construction, operation, maintenance, alteration, repair, and patrol of telecommunication lines, above and below the ground; together with the right to trim, cut, fell, and remove therefrom all trees, underbrush, obstructions, and other vegetation, structures, or obstacles within the limits of the right-of-way; reserving, however, to GRANTEE, its heirs, successors, and assigns, all such rights and privileges as may be used without interfering with or abridging the rights and easement hereby acquired; subject, however, to existing easements for public roads and highways, public utilities, railroads, and pipelines. Upon termination of this easement, all fixtures and facilities may be removed by the Grantor or abandoned in place. The GRANTOR may release this easement prior to the expiration of the seven (7) year term by delivering a notice in recordable form to the GRANTEE that is intended to provide notice of the termination of the reserved easement.

Safety Easements:

A perpetual and assignable non-exclusive easement for the establishment, maintenance, operation and use for a safety area in, on, over and across Tracts Nos. 111E, and 112E, consisting of the right to prohibit human habitation; the right to remove buildings presently or hereafter being used for human habitation; the right to prohibit gatherings of more than twenty-five (25) persons; the right to post signs indicating the nature and extent of the Government's control; and the right of ingress and egress over and across said land for the purpose of exercising the rights set forth herein; reserving, however, to GRANTEE, its heirs, successors, and assigns, all such rights and privileges as may be used without interfering with or abridging the rights and easement hereby acquired; subject, however, to existing easements for public roads and highways, public utilities, railroads and pipelines.

Noise Emission Easement:

A perpetual and assignable non-exclusive easement for the emission of noise at or above 104db, in, on, over and across Tract No. 114E in connection with the construction, operation and maintenance of a firing range on appurtenant lands of the United States, reserving, however, to GRANTEE, its heirs, successors, and assigns, all such rights and privileges as may be used without interfering with or abridging the rights and easement hereby acquired; subject, however, to existing easements for public roads and highways, public utilities, railroads and pipelines.

Height Restriction Easement:

A perpetual and assignable non-exclusive easement for the establishment, maintenance, operation and use for a height restriction in, on, over and across Tract 115E, consisting of the right to cut to the ground level and to remove trees, bushes, shrubs, and any other perennial growth or undergrowth infringing upon or extending into or above 500 ft. above the applicable ground surface; to cut to the ground level and to remove trees, bushes, shrubs, and any other perennial growth or undergrowth which could in the future infringe upon or extend into or above 500 ft. above the applicable ground surface; to remove, raze, or destroy those portions of buildings, other structures (including mobile objects), and land infringing on or extending into or above 500 ft. above the applicable ground surface; to prohibit the future construction of buildings or other structures (including mobile objects) from infringing on or extending into or above 500 ft above the applicable ground surface; and the right of ingress and egress over and across said land for the purpose of exercising the rights set forth herein; reserving, however, to GRANTEE, its heirs, successors, and assigns, all such rights and privileges as may be used without interfering with or abridging

the rights and easement hereby acquired; subject, however, to existing easements for public roads and highways, public utilities, railroads and pipelines.

AND EXCEPTING AND RESERVING to the GRANTOR for use by the Department of the Interior, all minerals as provided in Exhibit A-1.

TO HAVE AND TO HOLD the Property granted herein to the GRANTEE and its successors and assigns, together with all and singular the appurtenances, rights, powers and privileges thereunto belonging or in anywise appertaining, and all the estate, right, title, interest, or claim whatsoever of the GRANTOR, either in law or in equity, and subject to the reservations, covenants, conditions and restrictions set forth in this Deed;

AND IT IS FURTHER AGREED AND UNDERSTOOD by and between the parties hereto that the GRANTEE, by its acceptance of this Deed, and as part of the consideration for the conveyance made herein, covenants and agrees for itself, its successors and assigns, forever, that this Deed is made and accepted upon each of the following covenants, which covenants shall be binding upon and enforceable against the GRANTEE, its successors and assigns in perpetuity by the GRANTOR and other interested parties as may be allowed by law; that the notices, use restrictions, and restrictive covenants set forth herein are a binding servitude on the Property and shall be deemed to run with the land in perpetuity; and that the failure to include the notices, use restrictions, and restrictive covenants in subsequent conveyances does not abrogate the status of the covenants, conditions and restrictions as binding upon the GRANTOR and the GRANTEE, its successors and assigns:

1. RIGHT OF ACCESS

The United States retains and reserves a perpetual and assignable easement and right of access on, over, and through the Property, to enter upon the Property in any case in which an environmental response or corrective action is found to be necessary on the part of the United States, without regard to whether such environmental response or corrective action is on the Property or on adjoining or nearby lands. Such easement and right of access includes, without limitation, the right to perform any environmental investigation, survey, monitoring, sampling, testing, drilling, boring, coring, test pitting, installing monitoring or pumping wells or other treatment facilities, response action, corrective action, or any other action necessary for the United States to meet its responsibilities under applicable laws and as provided for in this instrument. Such easement and right of access shall be binding on the GRANTEE and its successors and assigns and shall run with the land.

In exercising such easement and right of access, the United States shall provide

the GRANTEE or its successors or assigns, as the case may be, with reasonable notice of its intent to enter upon the Property and exercise its rights under this clause, which notice may be severely curtailed or even eliminated in emergency situations. The United States shall use reasonable means to avoid and to minimize interference with the GRANTEE'S and the GRANTEE'S successors' and assigns' quiet enjoyment of the Property. At the completion of work, the work site shall be reasonably restored. Such easement and right of access includes the right to obtain and use utility services, including water, gas, electricity, sewer, and communications services available on the Property at a reasonable charge to the United States. Excluding the reasonable charges for such utility services, no fee, charge, or compensation will be due the GRANTEE, nor its successors and assigns, for the exercise of the easement and right of access hereby retained and reserved by the United States.

In exercising such easement and right of access, neither the GRANTEE nor its successors and assigns, as the case may be, shall have any claim at law or equity against the United States or any officer or employee, based on actions taken by the United States or its officers, employees, agents, contractors of any tier, or servants pursuant to and in accordance with this clause. Provided, however, that nothing in this paragraph shall be considered as a waiver by the GRANTEE and its successors and assigns of any remedy available to them under the Federal Tort Claims Act.

2. "AS IS"

The GRANTEE acknowledges that it has inspected or has had the opportunity to inspect the Property and accepts the condition and state of repair of the Property. The GRANTEE understands and agrees that the Property is conveyed "AS IS" without any representation, warranty, or guaranty by the GRANTOR as to quantity, quality, title, character, condition, size, or kind, or that the same is in a suitable condition or fit to be used for the purposes intended by the GRANTEE, and no claim for allowance or deduction upon such grounds will be considered.

No warranties, either express or implied, are given with regard to the condition of the Property, including, without limitation, whether the Property does or does not contain asbestos or lead-based paint. The GRANTEE shall be deemed to have relied solely on its own judgment in assessing the condition of the Property, including, without limitation, any asbestos, lead-based paint, or other conditions on the Property. The failure of the GRANTEE to inspect or to exercise due diligence to be fully informed as to the condition of the Property will not constitute grounds for any claim or demand against the GRANTOR.

Nothing in this "As Is" provision will be construed to modify or negate the GRANTOR'S obligations under the "Covenant Pursuant to Section 120(h)(3)(A)(ii) and (B) of the Comprehensive Environmental Response, Compensation, and Liability Act of 1980 (42 U.S.C. § 9620(h)(3)(A)(ii) and (B))" or any other statutory obligations.

3. HOLD HARMLESS

To the extent authorized by law, the GRANTEE, its successors and assigns, covenant and agree to indemnify and hold harmless the GRANTOR, its officers, agents, and employees from (1) any and all claims, damages, judgments, losses, and costs, including fines and penalties, arising out of the violation of the covenants, conditions, and restrictions in this Deed by the GRANTEE, its successors and assigns, and (2) any and all claims, damages, judgments, losses, and costs arising out of, or in any manner predicated upon, exposure to asbestos, lead-based paint, or other condition on any portion of the Property after the date of the conveyance herein.

The GRANTEE, for itself, its successors and assigns, covenants and agrees that the GRANTOR shall not be responsible for any costs associated with modification or termination of the covenants, conditions, and restrictions in this Deed, including without limitation, any costs associated with additional investigation or remediation of asbestos, lead-based paint, or other condition on the Property.

Nothing in this Hold Harmless provision will be construed to modify or negate the GRANTOR'S obligations under the "Covenant Pursuant to Section 120(h)(3)(A)(ii) and (B) of the Comprehensive Environmental Response, Compensation, and Liability Act of 1980 (42 U.S.C. § 9620(h)(3)(A)(ii) and (B))" or any other statutory obligations.

4. POST-TRANSFER DISCOVERY OF CONTAMINATION AND RELEASE

If an actual or threatened release of a hazardous substance is discovered on the Property after the date of the conveyance herein, the Grantee, its successors or assigns shall be responsible for such release or threatened release of such newly discovered hazardous substance unless the Grantee, or its successors or assigns is able to demonstrate that such release or threatened release of a hazardous substance was due to the Grantor's activities, use, or ownership of the Property. If the Grantee or its successors or assigns believe the newly discovered hazardous substance is due to the Grantor's activities, use, or ownership of the Property, the Grantee or its successors or assigns shall immediately secure the site and notify the Grantor of the existence of the hazardous substance and the Grantee or its successors or assigns shall not further disturb or allow the disturbance of such hazardous substance without the prior written permission of the Grantor.

The Grantee, for itself, its successors and assigns, as part of the consideration for the

conveyance of the Property, hereby releases the Grantor from any liability or responsibility for any claims arising solely out of the release or threatened release of any hazardous substance on the Property occurring after the date of the conveyance herein where such hazardous substance was placed on the Property by the Grantee, or its successors, assigns, employees, invitees, agents, contractors, or any person other than the Grantor after the date of the conveyance herein. This "Post-Transfer Discovery of Contamination and Release" provision shall not affect the Grantor's responsibilities to conduct response actions or corrective actions that are required by applicable laws, rules and regulations, or the Grantor's obligation under the "Covenant Pursuant to Sections 120(h)(3)(A)(ii) and (B) of the Comprehensive Environmental Response, Compensation, and Liability Act of 1980 (42 U.S.C. §§ 9620(h)(3)(A)(ii) and (B))."

5. ENVIRONMENTAL PROTECTION PROVISIONS

The Environmental Protection Provisions are in Exhibit C-1, more particularly described in Exhibit C-2 and shown on Exhibit C-3, which are attached hereto and made a part hereof. The GRANTEE shall neither transfer the Property, lease the Property, nor grant any interest, privile ge, or license whatsoever in connection with the Property or any portion thereof without the inclusion of the Environmental Protection Provisions contained herein, and shall require the inclusion of the Environmental Protection Provisions in all further deeds, easements, transfers, leases, or grant of any interest, privilege, or license.

6. ANTI-DEFICIENCY ACT

The GRANTOR's obligation to pay or reimburse any money under this Deed is subject to the availability of funds appropriated for this purpose to the Department of the Army, and nothing in this Deed shall be interpreted to require obligations or payments by the GRANTOR in violation of the Anti-Deficiency Act, 31 U.S.C. § 1341.

7. NO WAIVER

The failure of the GRANTOR to insist in any one or more instances upon complete performance of any obligation of the GRANTEE, its successors or assigns required by the covenants, conditions, and restrictions set forth in this Deed shall not be construed as a waiver or a relinquishment of the GRANTOR's right to future performance of any such obligation of the GRANTEE or its successors or assigns required by said covenants, conditions and restrictions, and such obligations of the GRANTEE, its successors and assigns shall continue in full force and effect.

8. NON-DISCRIMINATION

The GRANTEE covenants for itself, its successors, and assigns and every successor in interest to the property hereby conveyed, or any part thereof, that the said GRANTEE and such heirs, successors, and assigns shall not discriminate upon the basis of race, color, religion, age, gender, or national origin in the use, occupancy, sale, or lease of the property, or in their employment practices conducted thereon. This covenant shall not apply, however, to the lease or rental of a room or rooms within a family dwelling unit; nor shall it apply with respect to religion to premises used primarily for religious purposes. The United States of America shall be deemed a beneficiary of this covenant without regard to whether it remains the owner of any land or interest therein in the locality of the property hereby conveyed and shall have the sole right to enforce this covenant in any court of competent jurisdiction.

9. PROTECTION OF HISTORIC PROPERTY

The GRANTEE and GRANTOR entered into a Memorandum of Understanding, along with the Confederated Tribes of the Umatilla Indian Reservation, and the Counties of Morrow and Umatilla, Oregon, in February 2021, to maintain, protect, and preserve the Property in accordance with the stipulations of the Programmatic Agreement and its Amendment for the long-term protection and preservation of the historic properties on the Property.

10. REINVESTMENT COVENANT

The GRANTEE agrees to reinvest all proceeds received from the sale, lease, or equivalent use of the Property, or any portion thereof, received by the GRANTEE during the Reinvestment Period, which shall commence from the date this deed is signed by the GRANTEE and terminate at the expiration of seven (7) years after that date, to support the economic redevelopment of, or related to, that portion of the Property conveyed to the GRANTEE. The use of such proceeds to pay for or offset the costs of public investment on, or related to, the Property for the following purposes shall be considered a use to support the economic redevelopment of, or related to, the Property:

- a. Road construction;
- b. Transportation management facilities;
- c. Storm and sanitary sewer construction;
- d. Police and fire protection facilities and other public facilities;

- e. Utility construction;
- f. Building rehabilitation;
- g. Historic property preservation;
- h. Pollution prevention equipment or facilities;
- i. Demolition;
- j. Disposal of hazardous materials and hazardous waste generated by demolition;
- k. Landscaping, grading, and other site or public improvements;
- 1. Planning for or the marketing of the redevelopment and reuse of the Property;

Other expenditures that are directly related to those listed, above, may also be considered allowable uses of the proceeds. In order for such an expenditure to be considered an allowable use of the proceeds, it must be directly related to one or more of those listed above, and directly benefit the GRANTEE'S economic redevelopment and long-term job generation efforts for the Property. In any dispute on this issue, the GRANTEE shall bear the burden of proof. At any time, the GRANTEE may request the opinion of the Army as to whether a proposed expenditure would constitute an allowable use of the proceeds and the Army shall provide such written opinion within ninety (90) days of receipt of any such written request from the GRANTEE.

The Army may recoup from the GRANTEE such portion of the proceeds received by the GRANTEE from the sale, lease, or equivalent use of the Property during the Reinvestment Period as the Army determines appropriate if the GRANTEE does not expend or obligate the said portion of the proceeds for a purpose other than for consideration to the Army, or one of the twelve (12) categories of allowable investment specified above, or as otherwise determined allowable by the Army. Following such a determination by the Army or the resolution of a dispute related to such determination, and, upon demand, funds equal to any such amounts shall be remitted by the GRANTEE to the Army within ninety (90) calendar days from the date of any such demand.

Any proceeds held or controlled by the GRANTEE upon the expiration of the Reinvestment Period and which have not been expended or dedicated by GRANTEE for the

purposes described above, shall be remitted to the Army within sixty (60) calendar days of the expiration of the Reinvestment Period unless otherwise agreed by the Parties.

EXHIBITS:	A-1	Legal Description
	A-2	Property Map
	A-3 to A-7	Water Rights Certificates
	B-1	Legal Descriptions for Reserved Easement Tracts
	B-2	Maps of Reserved Easement Tracts
	C-1	Environmental Protection Provisions
	C-2	Legal Descriptions for Environmental Protection Provisions
	C-3	Maps for Environmental Protection Provisions

THIS DEED WITHOUT WARRANTY is not subject to 10 U.S.C. § 2662.

BEFORE SIGNING OR ACCEPTING THIS INSTRUMENT, THE PERSON TRANSFERRING FEE TITLE SHOULD INQUIRE ABOUT THE PERSON'S RIGHTS, IF ANY, UNDER ORS 195.300, 195.301 AND 195.305 TO 195.336 AND SECTIONS 5 TO 11, CHAPTER 424, OREGON LAWS 2007, SECTIONS 2 TO 9 AND 17, CHAPTER 855. OREGON LAWS 2009, AND SECTIONS 2 TO 7, CHAPTER 8, OREGON LAWS 2010. THIS INSTRUMENT DOES NOT ALLOW USE OF THE PROPERTY DESCRIBED IN THIS INSTRUMENT IN VIOLATION OF APPLICABLE LAND USE LAWS AND REGULATIONS. BEFORE SIGNING OR ACCEPTING THIS INSTRUMENT, THE PERSON ACQUIRING FEE TITLE TO THE PROPERTY SHOULD CHECK WITH THE APPROPRIATE CITY OR COUNTY PLANNING DEPARTMENT TO VERIFY THAT THE UNIT OF LAND BEING TRANSFERRED IS A LAWFULLY ESTABLISHED LOT OR PARCEL. AS DEFINED IN ORS 92.010 OR 215.010, TO VERIFY THE APPROVED USES OF THE LOT OR PARCEL, TO DETERMINE ANY LIMITS ON LAWSUITS AGAINST FARMING OR FOREST PRACTICES, AS DEFINED IN ORS 30.930, AND TO INQUIRE ABOUT THE RIGHTS OF NEIGHBORING PROPERTY OWNERS, IF ANY, UNDER ORS 195.300, 195.301 AND 195.305 TO 195.336 AND SECTIONS 5 TO 11, CHAPTER 424, OREGON LAWS 2007, SECTIONS 2 TO 9 AND 17, CHAPTER 855, OREGON LAWS 2009, AND SECTIONS 2 TO 7, CHAPTER 8, OREGON LAWS 2010.

IN WITNESS WHEREOF, the GRANTOR has caused this Deed to be executed in its name by

the Interim Director	of Real Estate, Hea	adquarters, U.S. Army Corps of Engineers, this day
of	2022.	
		UNITED STATES OF AMERICA
	Ву	y:
		PAULA S. JOHNSON-MUIC
		Interim Director of Real Estate Headquarters, U. S. Army Corps of Engineers
		Treadquarters, C. D. Thany Corps of Engineers
ACKNOWLEDGEM	1ENT	
STATE OF TEXAS		
COUNTY OF COLL) ss: .IN)	
Ι,		, a Notary Public, in and for the State of Texas, do hereby
certify that Paula S. J	ohnson-Muic, Inte	erim Director of Real Estate, Headquarters, U.S. Army
		oven through satisfactory evidence of identity to be the
=		e foregoing document, appeared in person and
_	_	ture on the document was voluntarily affixed by her for
therein stated.	stated and that she	had due authority to sign the document in the capacity
merem stated.	7 >	
		Notary Public
	oires the day , 2022.	of, 20 day of

ACCEPTANCE BY GRANTEE

The Columbia Development Authority, GRAN	TEE, hereby accepts this Deed Without Warranty for
itself, its successors and assigns, subject to all o	f the conditions, reservations, restrictions and terms
contained therein, this day of	2022.
, <u> </u>	
	Columbia Development Authority
	By:
	Title:
STATE OF OREGON)	
) ss:	
COUNTY OF)	
•	, 2022, before me the undersigned, a Notary Public for
the State of Oregon, personally appeared	who stated on oath that
	of the Columbia Development Authority and is authorized
to execute the within instrument and acknowled	ged said instrument as the free and voluntary act of the
Columbia Development Authority for the uses	and purposes mentioned therein.
IN WITNESS WHEREOF, I have here	unto set my hand and affixed my official seal the day and
year hereinabove first written.	
	Notary Public for the State of
	Residing at:
	Residing at: My Commission expires:

LIST OF EXISTING EASEMENTS

UMATILLA CHEMICAL DEPOT

MORROW AND UMATILLA COUNTIES

OREGON

This is a list of grants of easements for significant facilities supporting or passing through the Umatilla Chemical Depot. It is current as of February 2022.

DACA67-9-58-12, Easement for Electric Transmission Line, to Umatilla Electric Cooperative Association, Inc., term indefinite beginning 9 April 1958, Section 1 and 31, T5N, R26E, WM.

DACA67-2-03-72, Easement for Electric Power or Communication Facility, to Umatilla Electric Cooperative Association, term of 50 years from 1 October 2002 and ending 30 September 2052, over portions Sections 35 and 36, T5N, R27E, WM; and Section 1, T4N, R27E, WM.

DACA67-2-03-73, Easement for Electric Power or Communication Facility, to Umatilla Electric Cooperative Association, term of 50 years beginning 1 October 2002 and ending 30 September 2052, over portions Sections 12,13, 24, and 25, T4N, R27E, WM.

DACA67-2-97-302, Easement for Electric Power or Communication Facility, to Umatilla Electric Cooperative Association, term of 50 years beginning 26 September 1997 and ending September 25, 2047, over portions of Sections 1, 12, 13, and 24, T4N, R27E, WM.

DACA67-3-17-66, License for National Guard Purposes, to State of Oregon, for an indefinite term beginning 27 November 2017, for use of Buildings 115, 53, 36, 30, 6, 77, M1 SIMNET, rifle range, tank commander's proficiency course and the Mobile Conduct of Fire Trainer Pad and associated lands.

DACA67-9-03-71, Consent to Cross U.S. Government Easement, to Umatilla Electric Cooperative, indefinite term beginning 8 October 2002, for construction of 115 KV electric transmission line over Tracts 26E and 27E in Sections 35 and 36, T5N, R27E, WM and Section 1, T4N, R27E, WM.

DACA67-2-83-72, Easement for Communication Facility, to Pacific Northwest Bell Telephone company/US West Communications, term of 50 years beginning 27 May 1983 and ending 26 May 2033, for buried cable lines in Section 25, T4N, R27E, WM, and Section 26, T4N, R27E, WN.

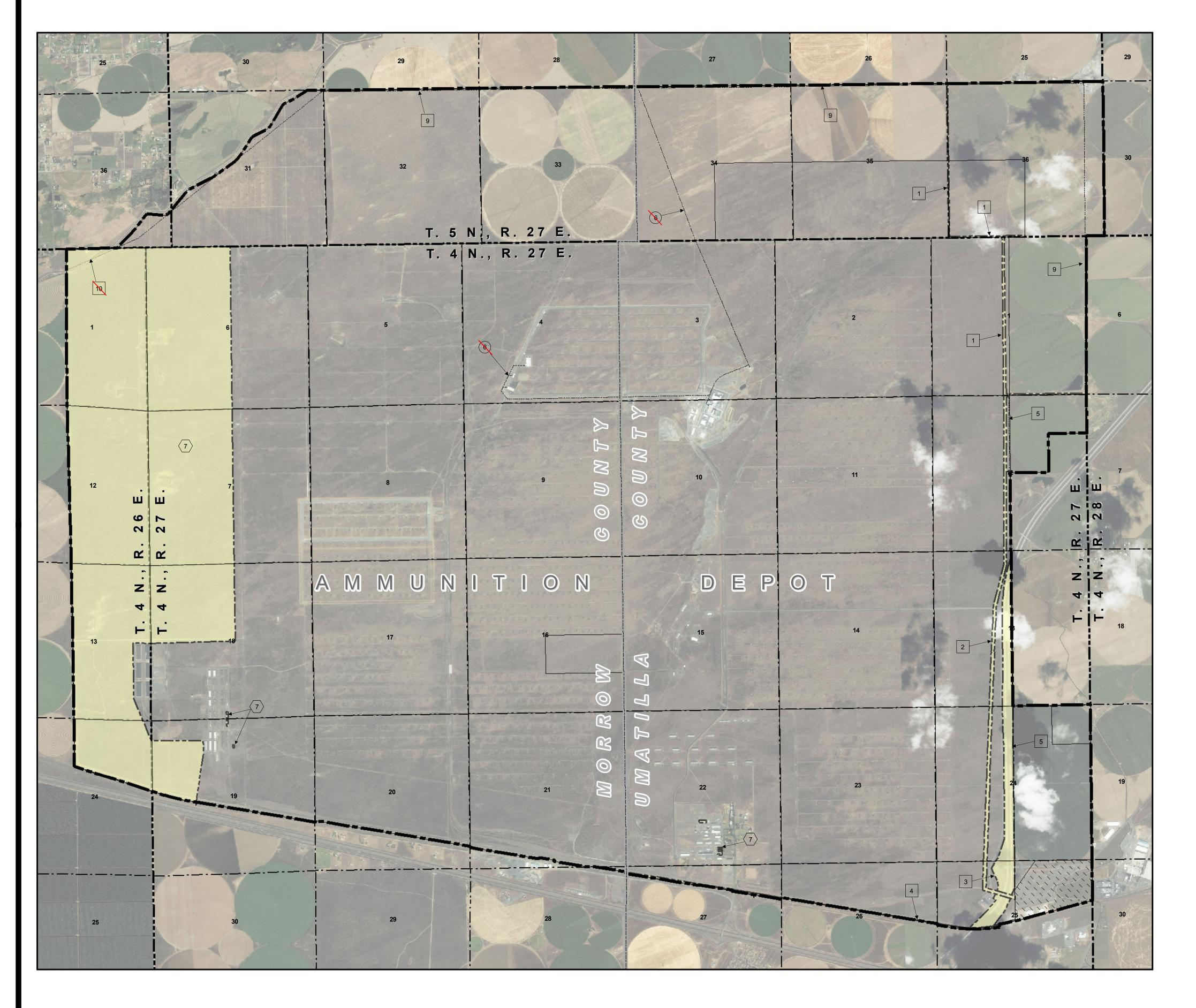
DACA67-2-82-137, Easement and Relinquishment of Access rights for a Section of the National System of Interstates and Defense Highways, to State of Oregon, term indefinite beginning 16 January 1984, for right of way expansion of I-82 on east boundary of UMCD.

DACA67-1-20-40, BRAC Lease to Columbia Development Authority (CDA) for 5,530.64 acres in Wildlife Area for solar exploration, igloo storage, and farming for a 5-year term beginning 27 November 2019 or until conveyed. Two subleases have been granted by the Lessor for farming and igloo storage. This lease will be terminated when the lands are conveyed to the CDA.

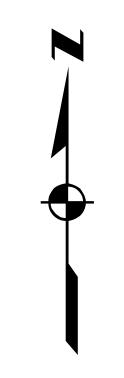
There have been and remain encroachments on the northwest corner of UCD, along the west boundary, and in the northeast corner from the adjacent farm operations.

The listed documents verifying specific known use of UCD by others are reflected on a map titled U.S. Army Umatilla Chemical Depot Index To Outgrants.

CORPS OF ENGINEERS



OUTGRANT REGISTER								
CURRENT OUTGRANTS - EASEMENT, LEASES, LICENSES, PERMIT, CONSENTS								
UNIT	TERM	CONTRACT NUMBER.	GRANTEE	TYPE OF INST.	PURPOSE	ACRES		
1	1 OCT 2002 - 30 SEP 2052	DACA67-2-03-72	UMATILLA ELECTRIC COOPERATIVE ASSOC.	EASEMENT	R/W FOR CONSTUCTION, OPERATION & MAINTANCE OF AN ELECTRICAL DISTRIBUTION LINE	18.53		
2	1 OCT 2002 - 30 SEP 2052	DACA67-2-03-73	UMATILLA ELECTRIC COOPERATIVE ASSOC.	EASEMENT	R/W FOR CONSTUCTION, OPERATION & MAINTANCE OF AN ELECTRICAL DISTRIBUTION LINE	42.05		
3	16 JAN 1984 - INDEFINITE	DACA67-2-82-137	STATE OF OREGON, DEPT. OF TRANS.	EASEMENT	R/W CONTROLLED-ACESS HIGHWAY, AS A PART OF NATIONAL SYSTEM OF INTERSTATE & DEFENSE HWYS.	108.00		
4	27 MAY 1983 - 26 MAY 2033	DACA67-2-83-72	US WEST COMMUNICATION, INC	EASEMENT	R/W FOR BURIED CABLE	2.19		
5	26 SEP 1997 - 25 SEP 2047	DACA67-2-97-302	UMATILLA ELECTRIC COOPERATIVE ASSOC.	EASEMENT	R/W FOR CONSTUCTION, OPERATION & MAINTANCE OF AN ELECTRICAL DISTRIBUTION LINE	7.28		
6	29 OCT 1998 - 28 OCT 2000	DACA67-9-99-62	CASCADE NATURAL GAS	ROE	ROE TO CONSTRUCT GAS LINE			
7	1 JAN 2008 - 31 DEC 2017	DACA67-3-08-109	STATE OF OREGON	LICENSE	TO USE & OCCUPY FOR TRAINING AND SUPPORT OF OREGON NATIONAL GUARD, BLDG. 115 & COMPOUND, 53, 36, 30, MOBIL FIRE TRAIN/PAD AND 2,060 ACRES ± OF LANDS			
8	1 AUG 1975 - 31 JUL 2000	DACA67-1-76-121	US WEST COMMUNICATION, INC	LEASE	USE OF BLDG NO 2			
9	9 APR 1958 - INDEFINITE	DACA67-9-58-12	UMATILLA ELECTRIC COOPERATIVE ASSOC.	EASEMENT	EASEMENT AND CONSENT TO EASEMENT R/W FOR ELECTRICIAL TRANSMISSION LINE	105.00		
10	9 APR 1958 - 8 APR 2008	DACA67-2-58-11	UMATILLA ELECTRIC COOPERATIVE ASSOC.	EASEMENT	RW FOR ELECTRICIAL DISTRIBUTION LINE	2.75		
11	23 DEC 1993 - 22 DEC 1998	DACA67-2-94-88	LAMB-WESTON, INC	EASEMENT	A RW FOR UNDERGROUD WATER PIPES			
12	15 MAY 1995 - 14 MAY 2001	DACA67-3-95-128	THE AMERICAN RED CROSS	LICENSE	APPROX. 17,176 SQ FT OF STORAGE SPACE IN IGLOOS 953-956, 941-943, & 945			
13	7 NOV 1994 - 6 NOV 1999	DACA67-3-95-39	OREGON STATE POLICE OFFICE OF EMERGENCY MANAGEMENT	LICENSE	TO BE LOCATED IN BLDG. 32			
14	16 JUL 1993 - 15 JUL 1998	DACA67-2-98-168	US WEST COMMUNICATION, INC	EASEMENT	UNDERGROUND COMMUNICATION LINE			
15	8 OCT 2002 - INDEFINITE	DACA67-9-03-71	UMATILLA ELECTRIC COOPERATIVE ASSOC.	EASEMENT	CONSENT TO CROSS			



T. 4&5 N., R. 26 E., W.M. T. 4&5 N., R. 27 E., W.M.

LEGEND

TYPE OF INSTRUMENT EASEMENT	RESERVATION LINE	
PERMIT	TYPE OF INSTRUMENT	
PERMIT P	EASEMENT	E
LICENSE (LI)	LEASE	LE
	PERMIT	P
DOE & CONCENT	LICENSE	(LI)
ROE & CONSENT	ROE & CONSENT	

Attachment U.1.7.

					ı			
							DEPARTMENT OF U.S. ARMY ENGINEER D	
		27	7-Jun-94	Added Unit No. 19.	DS	CORPS OF ENGINEERS NORTH PACIFIC DIVISION		
		7-	Dec-93	Added Unit No. 18.	DS		,,,,,,,,,,,,,,,,,,,,,,,,,,,,,,,,,,,,,,,	2111.0.611
		23	-Sep-93	Added the termination date to Unit No. 12.	DS	DRAWN BY J.E.F. TRACED BY		REAL ESTATE
		6-	-May-93	Terminated 31 Jul 93 for Unit No. 4.	DS	CHECKED BY	LUS ARMYUMA	ATILLA CHEMICAL DEPOT
19-Sep-13	CREATED NEW OUTGRANT MAP & UPDATED REGISTER	JEF 18	8-Mar-93	Added Outgrant Register No. 17.	DS	SUBMITTED BY:		
10-Oct-96	Name changed per Permanent Order No. 284-7 dtd. 10 Oct 96,	SDM 6-	-Dec-89	Added supersession note to Unit No. 2.	DS		INDEX I	OUTGRANTS
8-Dec-98	Added Unit No. 23.	DS 11	I-Oct-89	Added Outgrant Register No. 14.	DS	CHIEF, CADASTRAL SECTION	MILITA	ARY RESERVATION
8-Dec-98	Added the termination dates to Unit Nos 12, 20 & 22.	DS 18	8-Aug-89	Added the termination date to Outgrant Register entry No. 13.	DS	RECOMMENDED BY:		
8-Dec-98	Added Unit No. 22.	DS 10)-Apr-89	Added supersession note to Unit No. 10.	DS		APPROVED BY:	_{DATE:} 6 MAY 1947
20-Oct-95	Added Unit No. 21.	DS 3-	-Nov-87	Terminated 22 Feb 1987 for Outgrant Register entry No. 7.	DS	CHIEF, REAL ESTATE DIVISION		COLONEL, CORPS OF ENGINEERS, DISTRICT COMMANDER
11-Jul-95	Added Unit No. 20.	DS 18	3-Mar-87	Revised outgrant locations or configurations for outgrant nos. 4, 6, 8, 9 & T-112 and addition of Bldgs of S-102 & S-103 and changed designation fr. T to S.	DS	US ARMY CORPS OF ENGINEERS, V	VA DC 20314	SCALE IN FEET 0 487.5 975 1,950 2,925 3,900 Feet
25-Oct-94	Terminated 19 Aug 94 for Unit No. 17.	DS 13	8-Nov-85	Revised Outgrant Register for DACA67-3-84-92, deletion of Bldgs of T-111	DS			Feet
DATE	REVISIONS (READ UP)	BY [DATE	REVISIONS (READ UP)	BY	INSTALLATION OR PROJECT NO SHEET 1 OF 1 DRAWING NO. SE-		SHEET 1 OF 1 DRAWING NO. SE-RE-720i
FILE: Umatilla Outgrant.mxd DATE: 10 Jan 2011					(ER 405-1-11 AND EP 405-	1-2)	ENG FORM 1456-A	

ROAD, NOISE, SAFETY AND UTILITY RIGHTS-OF-WAY (TO BE RESERVED EASEMENTS), 2,646.01 ACRES

SUMMARY-INTEREST, TRACT NUMBER, AND ACREAGE

RIGHTS-OF-WAY IN PERPETUITY

Roads, 60 feet wide:

Tract 102E-3, 0.49 acre, Ordnance Road/Cedar Street, non-exclusive use, paved, located off of I-84

Tract 102E-11, 0.09 acre, Irrigon-Ordnance Road, non-exclusive use, paved, located in the NW corner of UCD.

Railroads, 100 feet wide: (All located SW of cantonment area)

Tract 103E-1, 12.23 acres, Track No 752, Tract 103E-2, 0.53 acre, Track No 753, Tract 103E-3, 0.56 acre, Track No 754.

Electrical Lines, 20 feet wide:

Tract 105E-3, 0.10 acre, located in south adjacent to main access road. Tract 105E-12, 0.11 acre, located east of cantonment, NS line from EW main line,

Telephone Lines, 20 feet wide:

Tract107E-1, Parcels 1 and 2, 0.15 acre, located adjacent to main entrance.

Safety:

Right-of-Way Ptn Tract 111E (Parcel), 11.40 Acres Right-of-Way Ptn Tract 111E (Canal), 8.22 Acres Right-of-Way Ptn Tract 111E (Roads), 44.12 Acres Right-of-Way Tract 112E, 640.61 Acres

Total Safety Rights-of-Way: 704.35 Acres

Noise:

Tract 114E 1,796.18 Acres

Water Right with Priority and Reservation

Water Certificate 91003

RIGHTS-OF-WAY FOR A TERM OF 7 YEARS

Roads, 60 feet wide:

Tract 102E-1, 9.59 acres, Juniper Road, paved, located in SW.

Tract 102E-2, 0.79 acres, H Block, Road F, unpaved.

Tract 102E-4, 28.42 acres, South and West Patrol Roads, partial paved.

Tract 102E-5, 3.17 acre, Third Street and F Avenue, partial paved.

Tract 102E-6, 6.92 acres, Sixth Street and N Avenue, partial paved.

Tract 102E-7, 2.71 acres, M Avenue, partial paved.

Tract 102E-8, 12.30 acres, Rim and Badger Roads, paved. Located south of demil site.

Tract 102E-9, 0.69 acre, K Block Road, paved,

Tract 102E-10, 6.36 acres, Greasewood Road, paved, located SW of demil site,

Electrical Lines, 20 feet wide:

Tract 105E-1, Parcels 1, 2, and 3, 9.76 acres, located in south,

Tract 105E-2, Parcels 1, 2, and 3, 4.95 acres, located in SW,

Tract 105E-4, 0.10 acre, located SW of cantonment, NS line from EW line.

Tract 105E-5, 0.11 acre, located SW of cantonment, NS line from EW line.

Tract 105E-6, 3.19 acres, located between F and H Blocks, NS line from EW line.

Tract 105E-7, 1.23 acres, connection thru Red Cross area,

Tract 105E-10, 1.51 acres, located east of cantonment,

Tract 105E-11, 1.01 acres, located east of cantonment,

Tract 105E-13, 0.10 acre, located east of main road, NS line from EW main line.

Water Lines, 20 feet wide:

Tract 101E-1, 7.94 acres, located in SW,

Tract 101E-2, 0.34 acre, includes pipeline, located just N of cantonment area,

Tract 113E-1, 0.15 acre, water tower, structure No 141, located in SW,

Tract 113E-2, 0.15 acre, pump house, structure No 161, located in SW,

Tract 113E-3, 0.15 acre, pump house, structure No 160 and Communication vault, located in SW,

Tract 113E-4, 0.11 acre, pump house, structures No 133 and 135, located in SW.

Water Rights:

Right to withdraw water in amount of 996 gpm or 2.22 cfs authorized under Certificates 33765 and 33988 at Wells 4 and 5.

Sanitary Sewer and Storm Drain Lines, 20 feet wide:

Tract 104E, 2.45 acres, located in south.

Telephone Lines, 20 feet wide:

Tract 107E-3, 6.98 acres, located from 100/200 area east,

Tract 107E-4, 3.96 acres, located from 100 area east,

Tract 107E-6, Parcels 1, 2, 3, and 4, 4.42 acres, located from K Block to demil site and south.

Tract 107E-7, Parcels 1 and 2, 1.23 acres, located east of Rim Road South thru Red Cross area.

Tract 107E-8, Parcels 1, 2, and 3, 10.43 acres, located in 100 Area on South Patrol Road.

IRRIGATION CANAL RIGHT-OF-WAY (TO BE RESERVED EASEMENT FOR BUREAU OF RECLAMATION), 8.22 ACRES

Tract D2, located in Government Lots 1&2, 8.22 acres, located in Section 1, T4N, R26E, WM.

(Updated to 15 July 2022)

RIGHTS OF WAY-ESTATES AND TRACT NUMBERS

The following rights-of-way estates are assigned to the National Guard Bureau. These rights-of-way will be reserved as easements to the Army in a Deed to the Columbia Development Authority when the lands under the rights-of-way are conveyed in 2022. After that deed is recorded these reserved easements will be reassigned to the NGB by a revised DD Form1354.

Perpetual Road Rights of Way:

A perpetual and assignable right-of-way in, on, over, and across Tract Nos. 102E-3 and 102E-11 for the location, construction, operation, maintenance, alteration, and replacement of roads and appurtenances thereto; together with the right to trim, cut, fell, and remove therefrom all trees, underbrush, obstructions, and other vegetation, structures, or obstacles within the limits of the right-of-way; subject, however, to existing easements for public roads and highways, public utilities, railroads, and pipelines.

Perpetual Railroad Rights of Way:

A perpetual and assignable non-exclusive right-of-way in, on, over, and across Tract Nos. 103E-1, 103E-2 and 103E-3 for the location, construction, operation, maintenance, alteration, and replacement of a railroad and appurtenances thereto; together with the right to trim, cut, fell, and remove therefrom all trees, underbrush, obstructions, and other vegetation, structures, or obstacles within the limits of the right-of-way; subject, however, to existing easements for public roads and highways, public utilities, railroads and pipelines.

Perpetual Electrical Power Transmission Line Rights of Way:

A perpetual and assignable right-of-way in, on, over, and across Tract Nos. 105E-3 and 105E-12 for the location, construction, operation, maintenance, alteration, repair, and patrol of electrical power transmission lines, above and below the ground; together with the right to trim, cut, fell, and remove therefrom all trees, underbrush, obstructions, and other vegetation, structures, or obstacles within the limits of the right-of-way; subject, however, to existing easements for public roads and highways, public utilities, railroads, and pipelines.

Perpetual Telecommunication Line Right-of-way:

A perpetual and assignable right-of-way in, on, over, and across Tract No.107E-1 for the

location, construction, operation, maintenance, alteration, repair, and patrol of telecommunication lines, above and below the ground; together with the right to trim, cut, fell, and remove therefrom all trees, underbrush, obstructions, and other vegetation, structures, or obstacles within the limits of the right-of-way; subject, however, to existing easements for public roads and highways, public utilities, railroads, and pipelines.

Perpetual Safety Rights-of-Way:

A perpetual and assignable right-of-way for the establishment, maintenance, operation and use for a safety area in, on, over and across Tracts Nos. 111E, and 112E, consisting of the right to prohibit human habitation; the right to remove buildings presently or hereafter being used for human habitation; the right to prohibit gatherings of more than twenty-five (25) persons; the right to post signs indicating the nature and extent of the Government's control; and the right of ingress and egress over and across said land for the purpose of exercising the rights set forth herein; subject, however, to existing easements for public roads and highways, public utilities, railroads and pipelines.

Perpetual Noise Emission Right-of-way:

A perpetual and assignable right-of-way for the emission of noise at or above 104db, in, on, over and across Tract No. 114E in connection with the construction, operation and maintenance of a firing range on appurtenant lands of the United States, reserving, however, to the landowners, their heirs and assigns, all such rights and privileges as may be used without interfering with or abridging the rights and easement hereby acquired; subject, however, to existing easements for public roads and highways, public utilities, railroads and pipelines.

Perpetual 500' Height Restriction Easement:

A perpetual and assignable right-of-way for the establishment, maintenance, operation and use for a height restriction in, on, over and across Tract No. 115E, consisting of the right to cut to the ground level and to remove trees, bushes, shrubs, and any other perennial growth or undergrowth infringing upon or extending into or above 500 ft. above the ground surface; to cut to the ground level and to remove trees, bushes, shrubs, and any other perennial growth or undergrowth which could in the future infringe upon or extend into or above 500 ft. above the ground surface; to remove, raze, or destroy those portions of buildings, other structures (including mobile objects), and land infringing on or extending into or above 500 ft. above the ground surface; to prohibit the future construction of buildings or other structures (including mobile objects) from infringing on or extending into or above 500 ft above ground surface; and the right of ingress and egress over and across said land for the purpose of exercising the rights set forth herein; reserving, however, to the landowners, their heirs and assigns, all such rights and privileges as may be used without interfering with or abridging the rights and easement hereby acquired; subject, however, to existing easements for public roads and highways, public utilities, railroads and pipelines.

Temporary Road Rights of Way:

A temporary and assignable right-of-way for a term of seven (7) years in, on, over, and across Tract Nos. 102E-1, 102E-2, 102E-4, 102E-5, 102E-6, 102E-7, 102E-8, 102E-9, 102E-10, for the location, construction, operation, maintenance, alteration, and replacement of roads and appurtenances thereto; together with the right to trim, cut, fell, and remove therefrom all trees, underbrush, obstructions, and other vegetation, structures, or obstacles within the limits of the right-of-way, reserving, however, to the landowners, their heirs and assigns, the right to cross over or under the right-of-way as access to their adjoining land, subject, however, to existing easements for public roads and highways, public utilities, railroads, and pipelines. Upon termination of this right-of-way, all roads and appurtenances may be removed or abandoned in place.

Temporary Electrical Power Transmission Line Rights of Way:

A temporary and assignable right-of-way for a term of seven (7) years in, on, over, and across Tracts Nos. 105E-1, 105E-2, 105E-4, 105E-5, 105E-6, 105E-7, 105E-10, 105E-11, and 105E-13 for the location, construction, operation, maintenance, alteration, repair, and patrol of electrical power transmission lines, above and below the ground; together with the right to trim, cut, fell, and remove therefrom all trees, underbrush, obstructions, and other vegetation, structures, or obstacles within the limits of the right-of-way; reserving, however, to the landowners, their heirs and assigns, all such rights and privileges as may be used without interfering with or abridging the rights and easement hereby acquired; subject, however, to existing easements for public roads and highways, public utilities, railroads, and pipelines. Upon termination of this right-of-way, all fixtures and facilities may be removed or abandoned in place.

Temporary Water Pipeline Right-of-way and Temporary Water Rights Use:

A temporary and assignable right-of-way for a term of seven (7) years in, on, over, and across Tract Nos. 101E-1, 101E-2, 113E-1, 113E-2, 113E-3 and 113E-4, for the location, construction, operation, maintenance, alteration, repair, and patrol of water pipelines and appurtenances, including but not limited to a water tower and pumps and pump houses, above and below the ground; together with the right to withdraw water in the amount of 996 gpm for a seven (7) year term from Well numbers 4 and/or 5 in accordance with Water Rights Certificates 33765 and/or 33988; and together with the right to trim, cut, fell, and remove therefrom all trees, underbrush, obstructions, and other vegetation, structures, or obstacles within the limits of the right-of-way; reserving, however, to the landowners, their heirs and assigns, all such rights and privileges as may be used without interfering with or abridging the rights and easement hereby acquired; subject, however, to existing easements for public roads and highways, public utilities, railroads, and pipelines. Upon termination of this right-of-way, all fixtures and facilities may be removed by the Grantor or abandoned in place.

Temporary Sanitary Sewer and Storm Drain Pipeline Right-of-way:

A temporary and assignable right-of-way for a term of seven (7) years in, on, over, and

across Tract No. 104E for the location, construction, operation, maintenance, alteration, repair, and patrol of sanitary sewer and storm drain pipelines, above and below the ground; together with the right to trim, cut, fell, and remove therefrom all trees, underbrush, obstructions, and other vegetation, structures, or obstacles within the limits of the right-of-way; reserving, however, to the landowners, their heirs and assigns, all such rights and privileges as may be used without interfering with or abridging the rights and easement hereby acquired; subject, however, to existing easements for public roads and highways, public utilities, railroads, and pipelines. Upon termination of this right-of-way, all fixtures and facilities may be removed or abandoned in place.

Temporary Telecommunication Line Right-of-Way:

A temporary and assignable right-of-way for a term of seven (7) years, in, on, over, and across Tracts Nos. 107E-3, 107E-4, 107E-6, 107E-7 and 107E-8 for the location, construction, operation, maintenance, alteration, repair, and patrol of telecommunication lines, above and below the ground; together with the right to trim, cut, fell, and remove therefrom all trees, underbrush, obstructions, and other vegetation, structures, or obstacles within the limits of the right-of-way; reserving, however, to the landowners, their heirs and assigns, all such rights and privileges as may be used without interfering with or abridging the rights and easement hereby acquired; subject, however, to existing easements for public roads and highways, public utilities, railroads, and pipelines. Upon termination of this right-of-way, all fixtures and facilities may be removed or abandoned in place.

This right-of-way will be reserved as an easement to the Bureau of Reclamation in a Deed to the Columbia Development Authority when the lands under the right-of-way are conveyed in 2022.

Perpetual Irrigation Canal Right-of-Way

A perpetual and assignable right-of-way in, on, over, and across Tract D2 for the maintenance, operation and use of an irrigation canal; together with the right to trim, cut, fell, and remove therefrom all trees, underbrush, obstructions, and other vegetation, structures, or obstacles within the limits of the right-of-way; reserving, however, to the landowners, their heirs and assigns, all such rights and privileges as may be used without interfering with or abridging the rights and easement hereby acquired; subject, however, to existing easements for public roads and highways, public utilities, railroads, and pipelines.

TRACT D2 LEGAL DESCRIPTION

A tract of land situated in Governments Lots 1 & 2 of Section 1, T.4N., R.26E., W.M., Morrow County, Oregon, being more particularly described as follows;

Beginning at the aluminum monument designated D-6, said monument being on the north line of said Section 1, and being N89°03'12"E, 239.04 ft. from the S1/4 corner of Section 36, T.5N., R.26E.;

Thence N89°03'12"E along the said north line of Section 1, 568.32 ft. to a 5/8 pin with a 1-1/2" aluminum cap designated D2-7;

Thence S42°19'39"W, 94.15 ft. to a 5/8 pin with a 1-1/2" aluminum cap designated D2-6;

Thence S73°38'15"W, 516.28 ft. to a 5/8 pin with a 1-1/2" aluminum cap designated D2-5;

Thence S52°44'10"W, 275.06 ft. to a 5/8 pin with a 1-1/2" aluminum cap designated D2-4;

Thence S38°31'04"W, 356.38 ft. to a 5/8 pin with a 1-1/2" aluminum cap designated D2-3;

Thence S58°28'38"W, 526.23 ft. to a 5/8 pin with a 1-1/2" aluminum cap designated D2-2;

Thence S84°17'55"W, 281.73 ft. to a 5/8 pin with a 1-1/2" aluminum cap designated D2-1;

Thence N00°16'19"W, 200.90 ft. to a 5/8 pin with a 1-1/2" aluminum cap designated D-1;

Thence N84°17'55"E, 216.87 ft. to a 5/8 pin with a 1-1/2" aluminum cap designated D-2;

Thence N58°28'38"E, 445.20 ft. to a 5/8 pin with a 1-1/2" aluminum cap designated D-3;

Thence N38°31'04"E, 346.14 ft. to a 5/8 pin with a 1-1/2" aluminum cap designated D-4;

Thence N52°44'10"E, 336.89 ft. to a 5/8 pin with a 1-1/2" aluminum cap designated D-5;

Thence N73°38'15"E, 85.74 to the POINT OF BEGINNING.

Containing 8.22 Acres

All according to:

Morrow County Map of Survey #2016-1752D Umatilla County Map of Survey #16-018-C Refer to Sheet 9, Detail 9-2 of said Survey.

REGISTERED PROFESSIONAL LAND SURVEYOR

JULY 13, 1999 KENNETH H. DELANO JR. 49865

RENEWS: 1/1/2018

CDA Umatilla Depot Survey Tract D2 Legal Description Page 1 of 1 The preceding legal descriptions are partially based on a surveys done by Ferguson Survey & Engineering for the Oregon Military Department, titled **"Camp Rees License Boundary"**. Filed in both Morrow County as Map of Survey #2014-1712C and in Umatilla County as Map of Survey #14-119-B, and a survey done for Columbia Development Authority, titled **"Umatilla Depot Survey"**. Filed in both Morrow County as Map of Survey #2016-1752D and in Umatilla County as Map of Survey #16-018-C:

WATER INFRASTRUCTURE:

All lines are 20.00 feet in width, 10.00 feet on each side of the following described centerlines, sidelines to be lengthened and shortened, more particularly describe as:

Tract 101E-1:

Commencing at the West Corner of Section 21, T. 4 N., R. 27 E., W.M., thence N40°02'20"W, 254.45 ft. to a point on the boundary of Camp Rees as identified on a survey filed in both Morrow County (2014-1712C) and in Umatilla County (14-119-B), titled "Camp Rees License Boundary", said point also being the **Point of Beginning**;

```
Thence N81°05′55″W, 638.41 ft.;
Thence N81°06′39″W 2,181.72 ft.;
Thence N81°47′28″W, 2,156.88 ft.;
Thence N74°56′23″W, 721.85 ft.;
Thence N76°25′14″W, 478.39 ft.;
Thence N58°26′19″W, 1,609.00 ft.;
Thence N85°04′14″W, 73.29 ft.;
Thence S89°34′44″W, 270.56 ft.;
Thence N89°54′29″W, 28.99 ft. to Point "A1";
Thence N89°54′30″W, 24.23 ft. to Point "A2";
Thence N89°54′29″W, 138.99 ft. to Point "A3";
Thence S00°42′00″E, 746.98 ft.;
Thence S86°30′45″W, 119.16 ft.;
Thence S89°03′35″W, 51.56 ft. to Point "A4";
Thence continuing S89°03′35″W, 163.60 ft. to its Point of Terminus.
```

Continued:

Beginning at **Point "A1**, as described above; Thence S01°31′53″W, 23.06 ft. to its **Point of Terminus**.

Continued:

```
Beginning at Point "A2, as described above;
Thence N00°10′12″W, 43.65 ft.;
Thence S89°57′44″W, 139.29ft. to Point "A5";
Thence S00°34′01″E, 43.33 ft. to Point "A3" and its Point of Terminus.
```

Continued:

Beginning at **Point "A4**, as described above; Thence S00°16'46"E, 21.79 ft. to its **Point of Terminus**.

Continued:

```
Beginning at Point "A5, as described above;
```

```
Thence N00°40'04"W, 703.03 ft.;
Thence N00°40'29"W, 707.51 ft.;
```

Thence N01°05'59"W, 697.06 ft.;

Thence S89°05'22"W, 382.81 ft.:

Thence S89°54'55"W, 373.33 ft. to **Point "A6"**;

Thence S89°24'42"W, 1,826.42 ft. to its **Point of Terminus**.

Continued:

Beginning at Point "A6, as described above;

Thence S00°06'20"W, 708.20 ft.;

Thence S02°17'05"E, 342.09 ft.;

Thence S87°43'35"W, 342.09 ft. to **Point "A7"**;

Thence S89°09'16"W, 255.94 ft. to **Point "A8"**;

Thence S89°38'29"W, 1,324.70 ft. to its **Point of Terminus**.

Continued:

Beginning at **Point "A7**, as described above;

Thence N03°07'48"W, 44.77 ft. to its **Point of Terminus**.

Continued:

Beginning at Point "A8, as described above;

Thence N00°00'15"W, 46.05 ft. to its **Point of Terminus**.

Contains 7.94 Acres.

Tract 101E-2:

Commencing at the Center of Section 22, T. 4 N., R. 27 E., W.M., thence S51°02'42"W, 592.48 ft. to a point on the boundary of Camp Rees being the **Point of Beginning**;

Thence N06°10'13"W, 73.80 ft.;

Thence N03°32'17"W, 661.05 ft., more or less, to its **Point of Terminus**.

Contains 0.34 Acres.

ROADS:

All roads are 60.00 feet in width, 30.00 feet on each side of the following described centerlines, sidelines to be lengthened and shortened, more particularly describe as:

Tract 102E-1 (Juniper Road):

Commencing at the Southeast Corner of Section 20, T. 4 N., R. 27 E., W.M., thence N38°43'53"W 1,228.61 ft. to the **Point of Beginning**;

Thence N44'23"W, 5,252.78 ft. to **Point "B"**, said point being at its intersection with H Block, Road F;

Thence N44'45"W, 1,738.40 ft., more or less, to a point on the boundary of Camp Rees and the **Point of Terminus**.

Contains 9.59 Acres.

Tract 102E-2 (H Block, Road F):

Beginning at **Point "B"**, as described above, Thence N89°19'12"E, 590.73 ft. more or less, to a point on the boundary of Camp Rees and the **Point of Terminus**.

Contains 0.79 Acres.

Tract 102E-3 (Ordnance Road (aka Cedar Street)):

Commencing at the Southeast Corner of Section 22, T. 4 N., R. 27 E., W.M., thence S59°40'33"W 1,835.18 ft. to a point on joint boundary of Umatilla Chemical Depot and the Union Pacific Railroad Co. Right-of-Way, also being the **Point of Beginning**;

Thence N47'59"W, 357.00 ft., more or less, to a point on the boundary of Camp Rees and the **Point of Terminus**.

Contains 0.49 Acres.

Tract 102E-4 (South and West Patrol Roads):

Commencing at the Southeast corner of Section 21, T. 4 N., R. 27 E., W.M., thence S85°59'29"E 1,642.14 ft. to a point on the boundary of Camp Rees being the **Point of Beginning**;

Thence S39'37"E, 160.58 ft. to the beginning of a 105 ft. radius curve to the right;

Thence along said 105.00 ft. radius curve right, 183.41 ft. (the long chord of which bears S49°22'49"W, 160.97 ft.);

Thence N80°34'44"W, 7,687.40 ft. to its intersection with Juniper Road; Thence N80°34'19"W, 3,419.58 ft.;

Thence N80°36'30"W, 3,447.56 ft. to the beginning of a 120 ft. radius curve to the right;

Thence along said 120.00 ft. radius curve right, 167.40 ft. (the long chord of which bears N40°38'37"W, 154.40 ft.);

Thence N40'43"W, 2,557.44 ft. to **Point "C"**, said point also being the intersection with Third Street;

Thence N45'40"W, 3,043.21 ft., more or less, to a point on the boundary of Camp Rees and the **Point of Terminus**.

Contains 28.42 Acres.

Tract 102E-5 (Third Street and F Avenue):

Beginning at Point "C", as described above;

Thence S79°26'00"W, 110.06 ft. to the beginning of a 630 ft. radius curve to the right;

Thence along said 630 ft. radius curve right, 109.36 ft. (the long chord of which bears S84°24'21"W, 109.22 ft.);

Thence S89°22'44"W, 220.59 ft. to the beginning of a 400 ft. radius curve to the right;

Thence along said 400 ft. radius curve right, 85.35 ft. (the long chord of which bears N84°30'32"W, 85.19 ft.);

Thence N78°23'46"W, 49.12 ft. to the beginning of a 400 ft. radius curve to the left;

Thence along said 400 ft. radius curve left, 86.56 ft. (the long chord of which bears N84°35'45"W, 86.40 ft.);

Thence S89°12'16"W, 608.36 ft.;

Thence N34'53"W, 1,052.10 ft. to **Point "D"**, said point also being **Point of Terminus**.

Contains 3.17 Acres.

Tract 102E-6 (Sixth Street and N Avenue):

Beginning at **Point "D"**, as described above;

Thence S89°14'35"W, 1,863.03 ft. to **Point "E"**, said point being at its intersection with M Ave.;

Thence S89°23'08"W, 643.06 ft.;

Thence N40'09"W, 1,900.95 ft.;

Thence N89°21'49"E, 643.61 ft. to its **Point of Terminus**.

Contains 6.92 Acres.

Tract 102E-7 (M Avenue):

Beginning at Point "E", as described above;

Thence N39'09"W, 1,901.20 ft.;

Thence N25'46"W, 98.00 ft., more or less, to a point on the boundary of Camp Rees and the **Point of Terminus**.

Contains 2.71 Acres.

Tract 102E-8 (Rim and Badger Roads):

Commencing at the Northeast corner of Section 15, T. 4 N., R. 27 E., W.M., thence S41°15'49"E 2,675.23 ft. to a point on the boundary of Camp Rees being the **Point of Beginning**;

Thence N44'18"W, 2,168.03 ft.;

Thence N46'39"W, 1,093.64 ft. to the beginning of a 385.97 ft. radius curve to the left;

Thence along said 385.97 ft. radius curve left, 287.40 ft. (the long chord of which bears N22°06'33"W, 280.80 ft.), to a 353.46 ft. curve to the right;

Thence along said 353.46 ft. radius curve right, 316.67 ft. (the long chord of which bears N17°46'28"W, 306.18 ft.);

Thence N07°53'31"E, 240.19 ft. to the beginning of a 1,106.36 ft. radius curve to the left;

Thence along said 1,106.36 ft. radius curve left, 890.47 ft. (the long chord of which bears N15°09'57"W, 866.63 ft.);

Thence N38°13'25"W, 1,099.57 ft.;

Thence N38°17'08"W, 915.39 ft. to the beginning of a 571.58 ft. radius curve to the left;

Thence along said 571.58 ft. radius curve left, 523.94 ft. (the long chord of which bears N64°32'45"W, 505.79 ft.);

Thence S89°11'39"W, 1,425.37 ft., more or less, to a point on the boundary of Camp Rees and the **Point of Terminus**.

Contains 12.30 Acres.

Tract 102E-9 (K Block Road):

Commencing at the Northwest corner of Section 10, T. 4 N., R. 27 E., W.M., thence S24°48'14"E 592.97 ft. to a point of intersection between Badger Road and K Block Road, said point being the **Point of Beginning**;

Thence N35'49"W, 514.04 ft., more or less, to a point on the boundary of Camp Rees and the **Point of Terminus**.

Contains 0.69 Acres.

Tract 102E-10 (Greasewood Road):

Commencing at the Northwest corner of Section 10, T. 4 N., R. 27 E., W.M., thence S67°45'37"E 1,383.82 ft. to a point of intersection between Badger Road and Greasewood Road, said point being the **Point of Beginning**;

Thence S30'38"E, 524.02 ft.;

Thence S58'13"E, 421.58 ft.;

Thence S42'34"E, 883.34 ft.;

Thence S45'27"E, 869.35 ft. to the beginning of a 603.94 ft. radius curve to the right;

Thence along said 603.94 ft. radius curve right, 564.18 ft. (the long chord of which bears \$26°07'44"W, 543.89 ft.);

Thence S52°26'47"W, 1,033.73 ft. to the beginning of a 550.24 ft. radius curve to the left;

Thence along said 550.24 ft. radius curve left, 328.25 ft. (the long chord of which bears S35°21'23"W, 323.40 ft.), more or less, to a point on the boundary of Camp Rees and the **Point of Terminus**.

Contains 6.36 Acres.

Tract 102E-11 (Irrigon-Ordnance Road):

Commencing at the North Corner of Section 6, T. 4 N., R. 27 E., W.M., thence N89°05'20"E, 368.01 ft. to a point of curvature and the **Point of Beginning**;

Thence along an 876.70 ft. radius curve right, 62.66 ft. (the long chord of which bears S17°38'25"E, 62.66 ft., more or less, to a point on the boundary of Camp Rees and the **Point of Terminus**.

Contains 0.09 Acres.

RAILROADS:

All lines are 100.00 feet in width, 50.00 feet on each side of the following described centerlines, sidelines to be lengthened and shortened, more particularly describe as:

Tract 103E-1 (Track No. 752):

Beginning at the point of intersection of the proposed centerline of Track #752 and the northerly right of way of the Union Pacific Railroad, said point being 542.14 ft. south and 1,854.63 ft. east of the Northwest corner of Section 27, T. 4 N., R. 27 E., W.M.;

Thence along the centerline of the proposed Track #752 as follow:

Thence along a 610.01 ft. radius curve right, 61.61 ft. (the long chord of which bears N56°32'30"W, 61.58 ft.);

Thence N53°27'54"W, 179.20 ft.;

Thence along a 573.69 ft. radius curve left, 270.57 ft. (the long chord of which bears N66°58'35"W, 268.07 ft.);

Thence N80°29'16"W, 115.87 ft.;

Thence N74°14'53"W, 517.35 ft.;

Thence N74°15'27"W, 136.80 ft.;

Thence along a 740.00 ft. radius curve left, 81.65 ft. (the long chord of which bears N77°24'31"W, 81.61 ft.);

Thence N80°34'10"W, 954.65 ft.;

Thence along a 740.00 ft. radius curve left, 88.46 ft. (the long chord of which bears N83°59'39"W, 88.41 ft.);

Thence N87°25'08"W, 318.12 ft.;

Thence along a 740.00 ft. radius curve right, 88.46 ft. (the long chord of which bears N83°59'39"W, 88.41 ft.);

Thence N80°34'10"W, 281.33 ft.;

Thence along a 740.00 ft. radius curve right, 80.43 ft. (the long chord of which bears N77°27'20"W, 80.39 ft.);

Thence N74°20'30"W, 182.82 ft.;

Thence along a 5,729.58 ft. radius curve right, 85.20 ft. (the long chord of which bears N73°54'57"W, 85.20 ft.);

Thence N73°29'23"W, 1,720.78 ft.;

Thence along a 740.00 ft. radius curve left, 93.06 ft. (the long chord of which bears N77°05'33"W, 93.00 ft.);

Thence N80°41'42"W, 156.75 ft. to a point being 778.73 ft. north and 3355.41 ft. west of the Southeast corner of Section 21, T. 4 N., R. 27 E., W.M., being the **Terminus** of Track #752.

Contains 12.23 Acres.

Tract 103E-2 (Track No. 753):

Beginning at the point of intersection of the proposed centerline of Track #752 and proposed Track #753, said point being 114.33 ft. north and 387.48 ft. east of the Southwest corner of Section 22, T. 4 N., R. 27 E., W.M.;

Thence along the centerline of the proposed Track #753 as follow:

Thence N69°02'34"W, 127.18 ft.;

Thence along a 740.00 ft. radius curve right, 362.65 ft. (the long chord of which bears N55°00'13"W, 359.03 ft.) to a point on the Camp Rees License Boundary, said point being N79°37'07'W, 3,435.37 ft. from Monument #1.

Contains 0.53 Acres.

Tract 103E-3 (Track No. 754):

Beginning at the point of intersection of the proposed centerline of Track #752 and proposed Track #754, said point being 92.95 ft. north and 650.05 ft. west of the Southeast corner of Section 21, T. 4 N., R. 27 E., W.M.;

Thence along the centerline of the proposed Track #754 as follow:

Thence N87°22'34"E, 122.15 ft.;

Thence along a 760.00 ft. radius curve left, 391.73 ft. (the long chord of which bears N72°36'37"E, 387.41 ft.) to a point on the Camp Rees License Boundary, said point being S79°37'07'E, 5,402.91 ft. from Monument #2.

Contains 0.56 Acres.

SANITARY SEWER & STORM DRAIN:

A strip 20.00 feet in width, 10.00 feet on each side of the following described centerlines, sidelines to be lengthened and shortened, more particularly describe as:

NOTE: The utility schematics indicate that the sanitary sewer piping and storm drain piping are running adjacent to each other.

Tract 104E:

Commencing at the South corner of Section 22, T. 4 N., R. 27 E., W.M., thence S22°07'56"W 339.28 ft. to a point on the boundary of Camp Rees being the **Point of Beginning**;

Thence S89°11'45"W, 122.45 ft. to a manhole;

```
Thence S89°08'26"W, 347.88 ft. to a manhole;
      Thence S89°28'05"W, 339.88 ft. to a manhole;
      Thence N73°50'49"W, 384.45 ft. to a manhole;
      Thence N75°01'28"W, 349.93 ft. to a manhole;
      Thence N75°57'04"W, 382.69 ft. to a manhole;
      Thence S52°21'23"W, 107.19 ft. to a manhole;
      Thence N80°51'23"W, 305.83 ft. to a manhole;
      Thence N80°37'24"W, 264.52 ft. to a manhole;
      Thence N80°37'25"W, 356.28 ft. to a manhole;
      Thence N25°22'42"W, 71.60 ft. to a manhole;
      Thence N79°39'13"W, 345.04 ft. to a manhole;
      Thence N80°01'13"W, 364.65 ft. to a manhole;
      Thence N80°42'09"W, 378.29 ft. to a manhole;
      Thence N79°39'40"W, 358.20 ft. to a manhole, also being Point "F";
      Thence N00°55'54"E, departing from the storm drain, 115.53 ft. to the Camp
Rees License Boundary.
```

Storm Drain continued:

```
Commencing at Point "F" described above, thence N75°10'26"W, 392.76 ft.; Thence N68°57'58"W, 168.94 ft.; Thence N71°33'54"W, 61.38 ft.; Thence N46°35'28"W, 44.21 ft.; Thence N31°14'42"W, 12.00 ft. to the Camp Rees License Boundary and the Point of Terminus.
```

Contains 2.45 Acres.

ELECTRICAL LINES:

All lines are 20.00 feet in width, 10.00 feet on each side of the following described centerlines, sidelines to be lengthened and shortened, more particularly describe as:

Tract 105E-1:

Parcel 1:

Commencing at the Southeast Corner of Section 22, T. 4 N., R. 27 E., W.M., thence $S57^{\circ}32'15"W$ 923.55 ft. to the **Point of Beginning**;

Thence S44°16'45"W, 45.98 ft.;

Thence S50°05'43"W, 114.27 ft. to **Point "G"**;

Thence N11'59"W, 21.92 ft.;

Thence N39°16'34"W, 49.37 ft.,

Thence S89°04'43"W, 8.18 ft., more or less, to a point on the boundary of Camp Rees and the **Point of Terminus**.

Parcel 2:

Beginning at **Point "G"**, as described above; Thence S87°17'45"W, 194.32 ft.;

Thence S62°02'15"W, 419.66 ft.;

```
Thence N80°34'34"W, 10,077.19 ft.;
Thence N81°53'21"W, 322.66 ft.;
Thence N80°33'48"W, 4,177.81 ft.;
Thence N80°35'43"W, 2,569.01 ft.;
Thence N45'40"W, 1,817.97 ft.;
Thence S89°10'38"W, 347.84 ft. to Point "H";
Thence N33'34"W, 684.84 ft. to Point "I";
Thence N86°21'26"E, 143.87 ft.;
Thence N56°01'29"E, 15.03 ft.;
Thence N1°47'47"E, 20.62 ft., more or less, to the Point of Terminus.
```

Parcel 3:

Beginning at Point "I", as described above;

Thence N33'34"W, 156.16 ft.;

Thence S76°55'43"E, 134.09 ft., more or less, to the **Point of Terminus**.

Contains 9.76 Acres.

Tract 105E-2:

Parcel 1:

```
Beginning at Point "H", as described above;
```

Thence S89°10'38"W, 418.98 ft.;

Thence N41'01"W, 1,811.60 ft.;

Thence S89°14'51"W, 533.80 ft. to **Point "J"**;

Thence N28°25'21"W, 111.51 ft., more or less, to the **Point of Terminus**.

Parcel 2:

Beginning at Point "J", as described above;

Thence S89°14'51"W, 1,691.98 ft. to **Point "K"**;

Thence continuing S89°14'51"W, 588.38 ft.;

Thence N43'18"W, 1,961.70 ft.;

Thence N59'34"E, 66.29 ft., more or less, to a point on the boundary of Camp Rees and the **Point of Terminus**.

Parcel 3:

Beginning at Point "K", as described above;

Thence N37'25"W, 1,960.14 ft.;

Thence S89°23'55"W, 591.74 ft.;

Thence S89°21'14"W, 1,014.45 ft.;

Thence N33'52"E, 67.32 ft., more or less, to a point on the boundary of Camp Rees and the **Point of Terminus**.

Contains 4.95 Acres.

Tract 105E-3:

Commencing at the Southeast Corner of Section 22, T. 4 N., R. 27 E., W.M., thence S64°33'57"W 1,813.77 ft. to the **Point of Beginning**;

Thence N58'12"W, 219.04 ft., more or less, to a point on the boundary of Camp Rees and the **Point of Terminus**.

Contains 0.10 Acres.

Tract 105E-4:

Commencing at the South Corner of Section 22, T. 4 N., R. 27 E., W.M., thence S38°46'41"E 848.55 ft. to the **Point of Beginning**;

Thence N04°53'36"E, 223.77 ft., more or less, to a point on the boundary of Camp Rees and the **Point of Terminus**.

Contains 0.10 Acres.

Tract 105E-5:

Commencing at the South Corner of Section 22, T. 4 N., R. 27 E., W.M., thence S33°02'00"W 617.23 ft. to the **Point of Beginning**;

Thence N50'43"W, 242.08 ft., more or less, to a point on the boundary of Camp Rees and the **Point of Terminus**.

Contains 0.11 Acres.

Tract 105E-6:

Commencing at the Southeast Corner of Section 20, T. 4 N., R. 27 E., W.M., thence N39°30'41"W 1,297.01 ft. to the **Point of Beginning**;

Thence N47'41"W, 6,948.23 ft., more or less, to a point on the boundary of Camp Rees and the **Point of Terminus**.

Contains 3.19 Acres.

Tract 105E-7:

Parcel 1:

Commencing at the Center of Section 22, T. 4 N., R. 27 E., W.M., thence S03°40'09"E, 367.41 ft. to a point on the boundary of Camp Rees being the **Point of Beginning**;

Thence N44'41"W, 1,451.10 ft. to **Point "L"**;

Thence continuing N44'41"W, 722.88 ft., more or less, to a point on the boundary of Camp Rees and the **Point of Terminus**.

Parcel 2:

Beginning at **Point "L"**, as described above;

Thence S89°05'28"W, 514.66 ft., more or less, to a point on the boundary of Camp Rees and the **Point of Terminus**.

Contains 1.23 Acres.

Tract 105E-10:

Commencing at the Southeast Corner of Section 22, T. 4 N., R. 27 E., W.M., thence S31°55'01"W 1,270.00 ft. to the **Point of Beginning**;

Thence N10°25'04"E, 57.10 ft.; Thence N01°42'18"W, 68.45 ft.; Thence N06°55'18"W, 94.00 ft.; Thence N09°33'55"W, 317.61 ft.; Thence N45°26'07"W, 72.96 ft.; Thence N24°58'30"W, 16.84 ft.; Thence N46'54"W, 644.07 ft.; Thence N04°39'53"W, 648.98 ft.; Thence N02°03'21"W, 648.46 ft.; Thence N01°10'56"W, 647.94 ft.;

Thence S89°58'04"W, 82.62 ft., more or less, to a point on the boundary of Camp Rees and the **Point of Terminus**.

Contains 1.51 Acres.

Tract 105E-11:

Commencing at the Southeast Corner of Section 22, T. 4 N., R. 27 E., W.M., thence S31°55'01"W 1,270.00 ft.; thence N10°25'04"E, 57.10 ft.; thence N01°42'18"W, 68.45 ft.; thence N06°55'18"W, 94.00 ft.; thence N09°33'55"W, 317.61 ft.; thence N45°26'07"W, 72.96 ft.; thence N24°58'30"W, 16.84 ft. to the **Point of Beginning**;

Thence N40°24'18"W, 178.34 ft.; Thence N56'57"W, 712.60 ft.; Thence N31'14"W, 606.59 ft.; Thence N46'25"W, 658.91 ft.;

Thence S88°26'10"W, 33.89 ft., more or less, to a point on the boundary of Camp Rees and the **Point of Terminus**.

Contains 1.01 Acres.

Tract 105E-12:

Commencing at the South Corner of Section 22, T. 4 N., R. 27 E., W.M., thence S65°32'35"W 1,014.53 ft. to the **Point of Beginning**;

Thence N45'50"W, 252.15 ft., more or less, to a point on the boundary of Camp Rees and the **Point of Terminus**.

Contains 0.11 Acres.

Tract 105E-13:

Commencing at the Southeast Corner of Section 22, T. 4 N., R. 27 E., W.M., thence S62°55'14"W 1,742.65 ft. to the **Point of Beginning**;

Thence N30'21"W, 217.20 ft., more or less, to a point on the boundary of Camp Rees and the **Point of Terminus**.

Contains 0.10 Acres.

TELEPHONE/FIBER OPTIC LINES

All lines are 20.00 feet in width, 10.00 feet on each side of the following described centerlines, sidelines to be lengthened and shortened, more particularly describe as:

Tract 107E-1:

Commencing at the Southeast Corner of Section 22, T. 4 N., R. 27 E., W.M., thence S59°41′55″W 1,772.89 ft. to the **Point of Beginning**;

Thence N0°36'11"W, 19.67 ft. to **Point "M"**

Thence N0°36'08"W, 295.17 ft., more or less, to a point on the boundary of Camp Rees and the **Point of Terminus**.

Contains 0.15 Acres.

Tract 107E-3:

Commencing at the West Corner of Section 21, T. 4 N., R. 27 E., W.M., thence N43°01'17"W, 239.51 ft. to a point on the boundary of Camp Rees being the **Point of Beginning**;

```
Thence N80°58'31"W, 7,591.27 ft.;
Thence S88°34'23"W, 196.99 ft.;
Thence N56°42'48"W, 196.99 ft.;
Thence S81°47'13"W, 37.35 ft.;
Thence S02°30'09"E, 52.02 ft.;
Thence S89°14'00"W, 122.69 ft.;
Thence S28°27'40"W, 43.34 ft.;
Thence S89°46'36"W, 301.65 ft.;
Thence N12'46"W, 1,759.21 ft.;
Thence S89°14'51"W, 2,296.05 ft.;
Thence N37'25"W, 1,960.14 ft.;
Thence S89°23'55"W, 591.74 ft.;
```

Thence N59'35"E, 66.29 ft., more or less, to a point on the boundary of Camp Rees and the **Point of Terminus**.

Contains 6.98 Acres.

Tract 107E-4:

Commencing at the West Corner of Section 21, T. 4 N., R. 27 E., W.M., thence N39°25'16"W, 257.87 ft. to a point on the boundary of Camp Rees being the **Point of Beginning**;

```
Thence N80°55'24"W, 7,543.98 ft.;
Thence S88°34'13"W, 249.13 ft.;
Thence N56°57'53"W, 191.80 ft.;
```

Thence N10'19"W, 639.69 ft., more or less, to a point on the boundary of Camp Rees and the **Point of Terminus**.

Contains 3.96 Acres.

Tract 107E-6:

Parcel 1:

Commencing at the Northeast Corner of Section 15, T. 4 N., R. 27 E., W.M., thence S68°52'34"W 2,037.63 ft. to a point on the boundary of Camp Rees being the **Point of Beginning**;

```
Thence N01°02'22"W, 2,139.88 ft.;
Thence N30°02'03"W, 200.97 ft.;
```

Thence N05°33'02"E, 603.58 ft. to the beginning of a 1,014.69 ft. radius curve to the left;

Thence along said 1,014.69 ft. radius curve left, 732.65 ft. (the long chord of which bears N18°46'20"W, 716.83 ft.);

```
Thence N38°11'58"W, 1,269.99 ft. to Point "N";
```

```
Thence N39°40'34"W, 264.97 ft.;
```

Thence N20°08'11"E, 124.82 ft.;

Thence N38°39'35"W, 141.74 ft.;

Thence N33°25'W, 302.63 ft.;

Thence N45°59'16"W, 106.82 ft.;
Thence N50°00'47"W, 158.05 ft, to **Point**

Thence N50°00'47"W, 158.05 ft. to **Point "O"**;

Thence N61°14'34"W, 121.79 ft.;

Thence N67°55'55"W, 103.97 ft.;

Thence N76°10′17″W, 87.16 ft.;

Thence N78°03'21"W, 69.21 ft.;

Thence N74°24'26"W, 58.13 ft.; Thence N70°13'27"W, 54.59 ft. to **Point "P"**;

Thence N73°31'58"W, 169.11 ft.;

Thence N72°27'54"W, 393.271 ft.;

Thence N73°42'35"W, 297.08 ft.; Thence N75°23'40"W, 182.46 ft., more or

Thence N75°23'40"W, 182.46 ft., more or less, to a point on the boundary of Camp Rees and the **Point of Terminus**.

Parcel 2:

Beginning at Point "N", as described above;

Thence N20°33'22"E, 321.30 ft. to **Point "Q"**;

Thence N84°33'41"W, 49.13 ft.;

Thence N42°06'31"W, 273.80 ft.;

Thence N52°35'19"W, 578.67 ft., more or less, to **Point "O"** and the **Point of Terminus**.

Parcel 3:

Beginning at Point "P", as described above;

Thence N70°13'25"W, 68.56 ft.;

Thence N59°02'11"W, 98.70 ft.;

Thence N55°38'14"W, 369.10 ft.;

Thence N73°52'21"W, 112.50 ft.;

Thence N80°19'36"W, 232.47 ft.;

Thence N87°23'46"W, 74.07 ft. to **Point "R"**;

Thence S82°20'08"W, 135.59 ft., more or less, to a point on the boundary of Camp Rees and the **Point of Terminus**.

Contains 4.42 Acres.

Tract 107E-7:

Parcel 1:

Commencing at the Center of Section 22, T. 4 N., R. 27 E., W.M., thence S27°26'09"E, 410.86 ft. to a point on the boundary of Camp Rees being the **Point of Beginning**;

```
Thence N32°28'17"W, 1,255.90 ft. to Point "S";
Thence N12°22'51"W, 146.80 ft.;
Thence N01°32'23"W, 28.89 ft.;
Thence N02°44'13"W, 139.00 ft.;
Thence N03°42'30"E, 150.31 ft.;
Thence N19°05'37"E, 114.64 ft.;
Thence N28°37'47"E, 163.77 ft.;
Thence N44°30'35"E, 1,670.65 ft.;
Thence N31°21'40"E, 91.40 ft.;
Thence N11°52'22"E, 59.09 ft.;
```

Thence N61°49'02"W, 18.44 ft., more or less, to a point on the boundary of Camp Rees and the **Point of Terminus**.

Parcel 2:

Beginning at **Point "S"**, as described above;

Thence S11°30'28"W, 123.53 ft., more or less, to a point on the boundary of Camp Rees and the **Point of Terminus**.

Contains 1.23 Acres.

Tract 107E-8:

Parcel 1:

Commencing at the Southeast Corner of Section 22, T. 4 N., R. 27 E., W.M., thence S61°13'44"W, 1,746.90 ft. to a point of intersection with Tract 107E-1, as described above and the **Point of Beginning**;

```
Thence N80°43′56″W, 1,954.09 ft.;
Thence N80°42′45″W, 6,037.68 ft.;
Thence N80°08′27″W, 1,413.91 ft.;
Thence N80°42′11″W, 7,832.25 ft.;
Thence N23°54′04″W, 220.96 ft.;
Thence N58°03′21″W, 63.69 ft. to the beginning of a 600.00 ft. radius curve to oth:
```

the right;

Thence along said 600 00 ft radius curve right 505 24 ft (the long chard of

```
Thence along said 600.00 ft. radius curve right, 505.24 ft. (the long chord of which bears N33°55′55″W, 490.45 ft.);
Thence N09°48′30″W, 270.94 ft.;
Thence N06°50′04″W, 878.11 ft.;
Thence N46°53′34″W, 83.98 ft.;
Thence N11°37′07″W, 4.73 ft.;
Thence N41′01″W, 855.63 ft. to Point "T";
```

```
Thence N89°17'33"E, 420.92 ft.;
Thence S12'41"E, 13.79 ft. to Point "U";
Thence S12'37"E, 156.22 ft.;
Thence N86°21'26"E, 144.82 ft.;
Thence N07°20'08"E, 27.50 ft., more or less, to the Point of Terminus.
```

Parcel 2:

```
Beginning at Point "T", as described above;
```

Thence S89°09'52"E, 241.91 ft.;
Thence S74°33'13"W, 127.10 ft.;
Thence N10°23'10"W, 1,002.70 ft.;
Thence N28°25'21"W, 111.51 ft.;
Thence S88°19'25"W, 260.84 ft., more or less, to the **Point of Terminus**.

Parcel 3:

Beginning at Point "U", as described above;

Thence S77°25'17"E, 89.35 ft.;

Thence S05°11'38"E, 9.15 ft., more or less, to the **Point of Terminus**.

Contains 10.43 Acres.

RESTRICTIVE SAFETY EASEMENTS:

Tract 111E: (Formerly a portion of Tracts 4, 10, 11 & Parcels 8, 9 & 10 of Tract D-1 Umatilla Chemical Depot)

Beginning at a U.S. Army Corps of Engineers (USACE) brass cap monument designated 11-1D, said monument also being the south quarter corner of said section 13;

Thence N00°53'11"W along the north-south center of section line of Section 13, 2,646.06 ft. to the G.L.O. brass cap monument designated A-3 marking the said N1/4 of Section 13;

Thence N01°31'38"W along the north-south center of section line of Section 12, T. 4 N., R. 26 E., 5,378.50 ft. to the G.L.O. brass cap monument designated A-4, marking the N1/4 corner of said Section 12;

Thence N00°16′19"W along the north-south center of section line of Section 1, T. 4 N., R. 26 E., 5,346.96 ft. to a 5/8 pin with a 1-1/2" aluminum cap designated 10-2, marking the N1/4 corner of said Section 1;

Thence N88°57'44"E, 925.86 to a G.L.O. brass cap monument marking the S1/4 corner of Section 36, T. 5 N., R. 27 E., W.M.;

Thence along the south line of said Section 36, N89°03'12"E, 2,679.83 ft. to a brass cap monument marking the SE corner of said Section 36, T. 5 N., R. 27 E.;

Thence N89°05'20"E, 5,238.81 ft. to the brass cap monument marking the SE corner of Section 31, T. 5 N., R. 27 E.;

Thence N89°23'45"E, 2,650.98 ft. to the G.L.O. brass cap monument marking the said S1/4 corner of Section 32;

Thence N89°26'21"E, 2,652.38 ft. to the G.L.O. brass cap monument marking the said SE corner of Section 32;

Thence N89°19'15"E, 3,311.48 ft. to the USACE brass cap monument designated A-9F;

Thence S23°45'24"W, 65.90 ft. to "Camp Rees Monument #15", said monument being 60.00 ft. south of the Township Line between T. 4 N. and T. 5 N., R. 27 E., W.M., when measure perpendicular to said line;

Thence S89°19'14.7"W, parallel to and 60.00 south of the said Township Line, 3,284.279 ft. to "Camp Rees Monument #14";

Thence S89°26'20.5"W, parallel to and 60.00 south of the said Township Line, 2,652.417 ft. to "Camp Rees Monument #13";

Thence S89°23'45.1"W, parallel to and 60.00 south of the said Township Line, 2,650.797 ft. to "Camp Rees Monument #12";

Thence S89°05'19.5"W, parallel to and 60.00 south of the Township Line, 5,238.635 ft. to "Camp Rees Monument #11";

Thence S89°03'12.4"W, parallel to and 60.00 south of said township line, 1,776.749 to "Camp Rees Monument #10";

Thence S58°28'38.2"W, 2,069.802 to "Camp Rees Monument #9", said monument being 60.00 ft. east of the North – South center of Section line of Section 13, T. 4 N., R. 26 E., W.M., when measure perpendicular to said line;

Thence S00°16'19.3"E, parallel to and 60.00 east of the North – South center of Section line of Section 1, T.4N., R.26E., W.M., 4,235.533 ft. to "Camp Rees Monument #8";

Thence S01°31'37.8"E, parallel to and 60.00 east of the North – South center of Section line of Section 12, T.4N., R.26E., W.M., 5,378.179 ft. to "Camp Rees Monument #7":

Thence S00°53'11.3"E, parallel to and 60.00 east of said center of Section line, 2,646.395 ft. to "Camp Rees Monument #6";

Thence S89°07'00"W, 60.00 ft. to the **Point of Beginning.**

Containing 63.74 acres, more or less.

Tract 112E: (Formerly Tr. D-3, Par. 2, Umatilla Chemical Depot)

All of Section 32, Township 5 North, Range 27 East, Willamette Meridian, in Morrow County, Oregon.

Containing 640.61 acres, more or less.

BUILDING USE AREAS:

The following areas are centered on the structures they are listed with:

Tract 113E-1: (0.15 Ac.)

80'x 80' - Water Tower, Structure No. 141;

Tract 113E-2: (0.15 Ac.)

80'x 80' - Pump House, Structure No. 161;

Tract 113E-3: (0.15 Ac.)

80'x 80' - Pump House, Structure No. 160 & Comms. Vault;

Tract 113E-4: (0.11 Ac.)

NOISE EASEMENT:

Tract 114E:

Commencing at the point of intersection of the north-south center of section line of Section 24, T. 4 N., R. 26 E., and the north line of the Union Pacific Railroad Right of Way, said point being marked with a U.S. Army Corps of Engineers (USACE) brass cap monument designated A-1, and being S00°43'06"E, 1,546.95 ft. from the N1/4 corner of said Section 24;

Thence N00°43'06"W along the said north-south center of section line of Section 24, 1,546.95 ft. to the monument marking the said N1/4 corner of Section 24;

Thence N00°53'11"W along the north-south center of section line of Section 13, T. 4 N., R. 26 E., 2,648.76 ft. to USACE brass cap designated 11-1D;

Thence N89°07'00"E, 60.00 ft. to the aluminum monument designated Camp Rees #6;

Thence N89°24'48"E on the Camp Rees Boundary, 5,777.32 ft. to a 5/8 pin with a 1-1/2" aluminum cap designated B-1;

Thence continuing N89°24'48"E along the Camp Rees Boundary, 41.18 ft. to the aluminum monument designated Camp Rees #5;

Thence N00°39'50"W along the Camp Rees Boundary, 61.64 ft. to the aluminum monument designated Camp Rees #4;

Thence N89°15'18"E along the Camp Rees Boundary, 6,816.17 ft. to a 5/8 pin with a 1-1/2" aluminum cap designated B-6;

Thence continuing N89°15'18"E along the Camp Rees Boundary, 588.69 ft. to the aluminum monument designated Camp Rees #3;

Thence S00°48'47"E along the Camp Rees Boundary, 6,689.16 ft. to the aluminum monument designated Camp Rees #2;

Thence continuing S00°48'47"E, leaving the Camp Rees Boundary, 464.33 ft. to the north right of way line of the Union Pacific Railroad; said point being 161.11 ft., N80°34'32.2"W of railroad station 628+96.65 as identified on said survey;

Thence along the said north right of way of the Union Pacific Railroad as follows:

Thence N80°34'32"W, 5,180.48 ft. to a point 100.00 ft. northerly of railroad centerline station 682+40.18, said point also being on west line of Section 20, T.4N., R.27E.;

Thence S00°38'34"E, 50.78 ft. to a point 50.00 ft. northerly of railroad centerline station 682+31.30, said point also being on west line of said Section 20;

Thence N80°34'32"W, 4,001.60 ft. to a point 50.00 ft. northerly of railroad centerline station TS 722+32.90, being the point of curve of an 108.22 ft. long offset spiral curve;

Thence along the said offset spiral curve (the chord of which bears N80°29'07"W, 108.22 ft.), 108.22 ft. to a point 50.00 ft. northerly of railroad centerline station SC 723+41.36, being the point of curve of an 11,410.47 ft. radius curve;

Thence along the said 11,410.47 ft. radius curve (the chord of which bears N76°25'01"W, 1,547.22 ft.), 1,548.40 ft. to a point 50.00 ft. northerly of railroad

centerline station 738+96.55, said point also being on the east line of Section 24, T. 4 N, R. 27 E.;

Thence N00°38′15″W, 52.62 ft. to a point 100.00 ft. northerly of railroad centerline station 739+13.05, said point also being on the east line of said Section 24; Thence along an offset spiral curve (the chord of which bears N72°16′19″W, 106.10 ft.), 106.10 ft. to a point 100.00 ft. northerly of railroad centerline station 740+19.82;

Thence N72°11'03"W, 2,679.55 ft. to the **POINT OF BEGINNING**;

Containing 1,796.18 Acres, more or less.

Aggregate Total of 2,646.01 Acres.



Camp Umatilla National Guard Training Center Utility & Access Tracts Tract 101E-1 (7.94 Ac.)



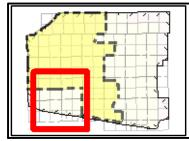




Exhibit B

-- Access

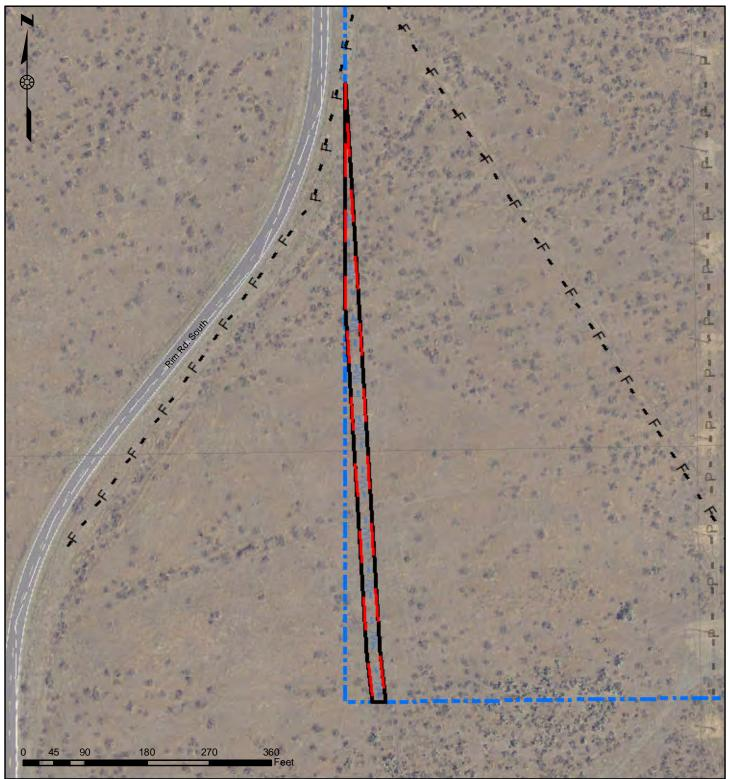
-G **-** Gas

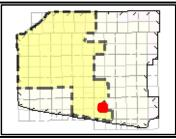
-T - Telephone → Railroad Bldg. Areas -F - Fiber Optic -S - Sewer

Water -P - Electrical



Camp Umatilla National Guard Training Center Utility & Access Tracts Tract 101E-2 (0.34 Ac.)







Water

Exhibit B

Access

-G **-** Gas

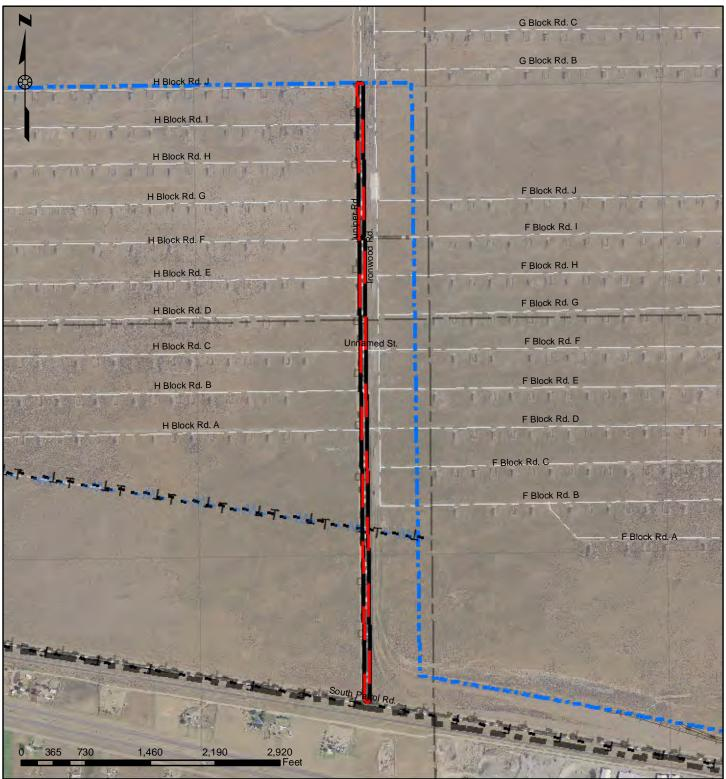
Telephone —— Railroad

Bldg. Areas -F - Fiber Optic -S - Sewer

Electrical



Camp Umatilla National Guard Training Center Utility & Access Tracts Tract 102E-1 (9.59 Ac.)



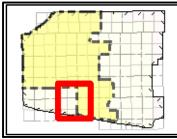




Exhibit B

-- Access

-G - Gas

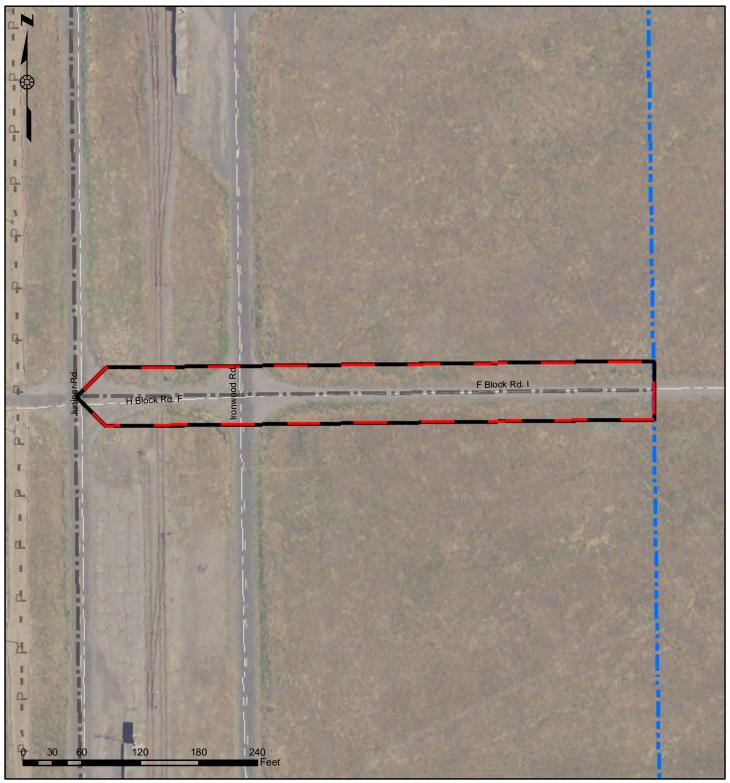
-T **-** Telephone ——— Railroad

Bldg. Areas -F - Fiber Optic -S - Sewer

→W = Water -P - Electrical



Camp Umatilla National Guard Training Center Utility & Access Tracts Tract 102E-2 (0.79 Ac.)



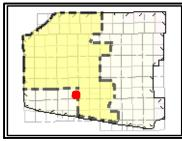




Exhibit B

-- Access

-G - Gas

-T **-** Telephone → Railroad

Bldg. Areas -F - Fiber Optic -S - Sewer

→W - Water -P - Electrical



Camp Umatilla National Guard Training Center Utility & Access Tracts Tract 102E-3 (0.49 Ac.)



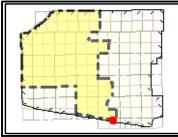




Exhibit B

-- Access

-G **-** Gas

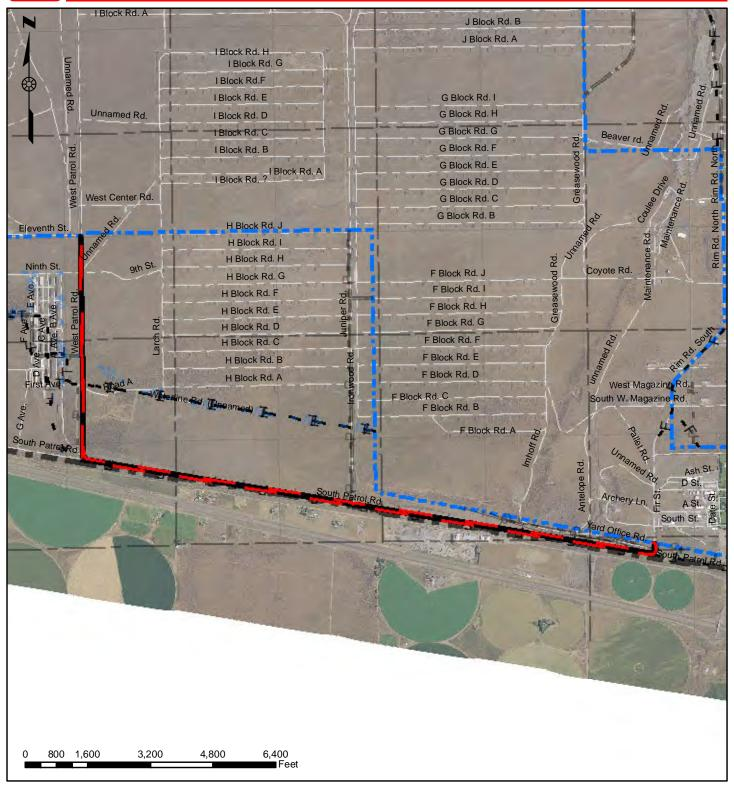
-T **-** Telephone → Railroad

Bldg. Areas -F - Fiber Optic -S - Sewer

→W - Water



Camp Umatilla National Guard Training Center Utility & Access Tracts Tract 102E-4 (28.42 Ac.)



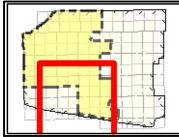




Exhibit B

-- Access

-G **-** Gas

■T ■ Telephone → → Railroad

Bldg. Areas

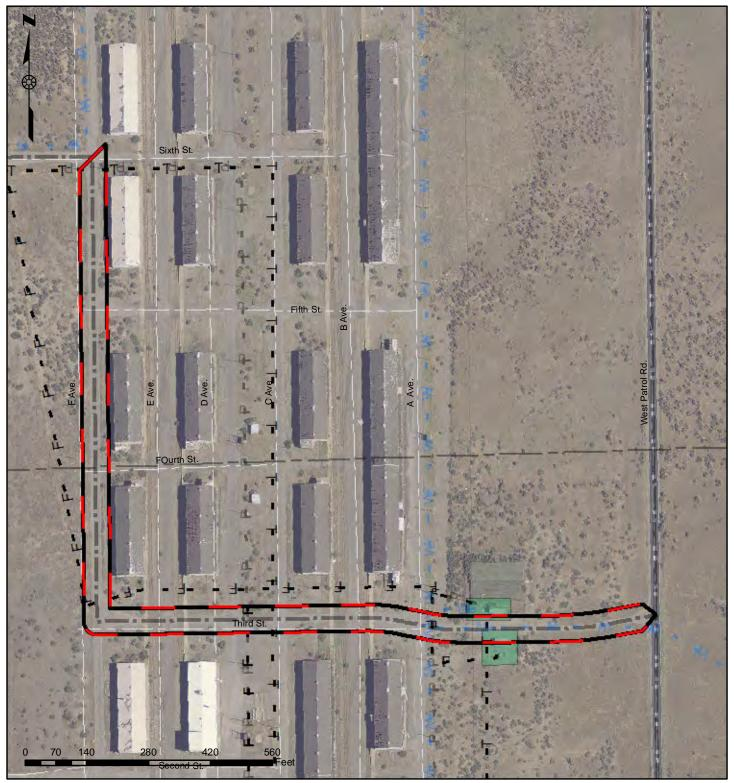
Bldg. Areas -F - Fiber Optic -S - Sewer

herein. The USACE, its officers, agents, employees, or servants had assume no liability of any mature for any errors, omissions, or any errors, omissions, or the service of the service o

-W - Water -P - Electrical



Camp Umatilla National Guard Training Center Utility & Access Tracts Tract 102E-5 (3.17 Ac.)



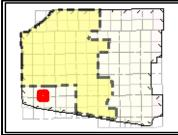




Exhibit B

Access

-G - Gas

Telephone ----- Railroad

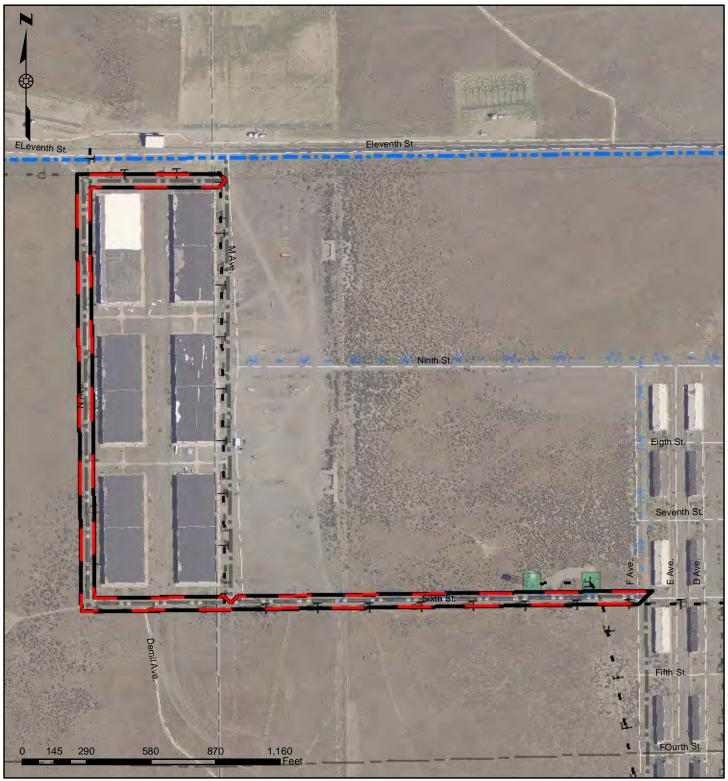
Bldg. Areas -F -

Fiber Optic -S - Sewer

Water Electrical



Camp Umatilla National Guard Training Center Utility & Access Tracts Tract 102E-6 (6.92 Ac.)



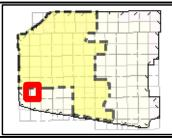




Exhibit B

Access

-G **-** Gas

-T - Telephone → Railroad

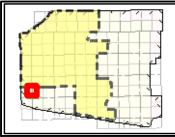
Bldg. Areas -F - Fiber Optic -S - Sewer

Water -P - Electrical



Camp Umatilla National Guard Training Center Utility & Access Tracts Tract 102E-7 (2.71 Ac.)





Boundary UCD

Exhibit B Access

-G **-** Gas

-T - Telephone → Railroad

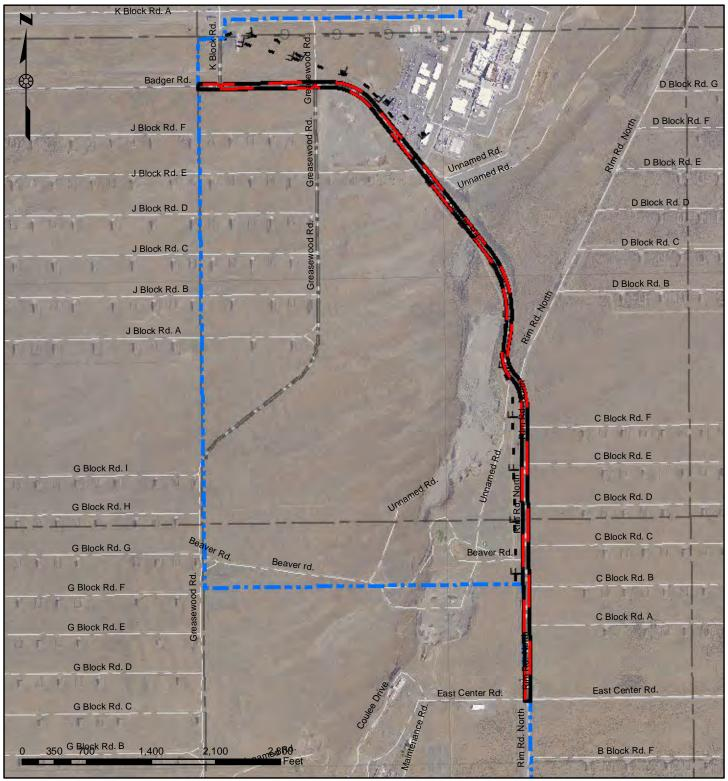
Water

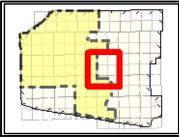
Bldg. Areas -F - Fiber Optic -S - Sewer

-P - Electrical



Camp Umatilla National Guard Training Center Utility & Access Tracts Tract 102E-8 (12.3 Ac.)







Water

Exhibit B

-- Access

-P - Electrical

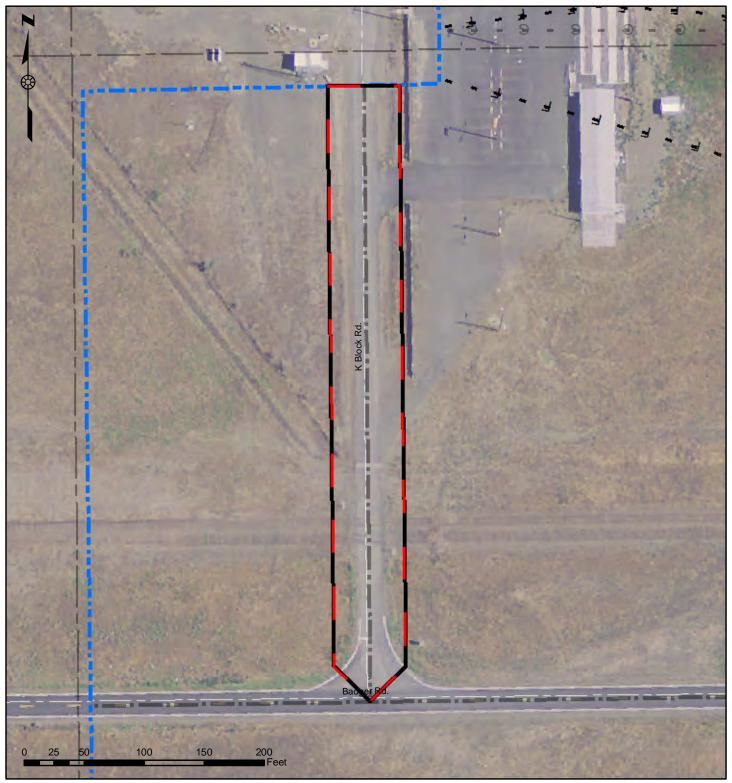
-G **-** Gas

-T - Telephone → Railroad

Bldg. Areas -F - Fiber Optic -S - Sewer



Camp Umatilla National Guard Training Center Utility & Access Tracts Tract 102E-9 (0.69 Ac.)



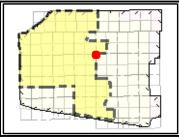




Exhibit B

-- Access

-G **-** Gas

■T ■ Telephone → → Railroad

Bldg. Areas -F - Fiber Optic -S - Sewer

→W - Water

-P - Electrical

Exhibit D-3



Camp Umatilla National Guard Training Center Utility & Access Tracts Tract 102E-10 (6.36 Ac.)



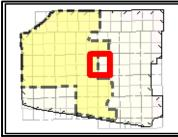




Exhibit B

-- Access

-G **-** Gas

-T - Telephone ----- Railroad


Water

Bldg. Areas -F - Fiber Optic -S - Sewer

-P - Electrical



Camp Umatilla National Guard Training Center Utility & Access Tracts Tract 102E-11 (0.09 Ac.)



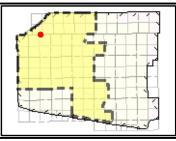




Exhibit B

-- Access

-G **-** Gas

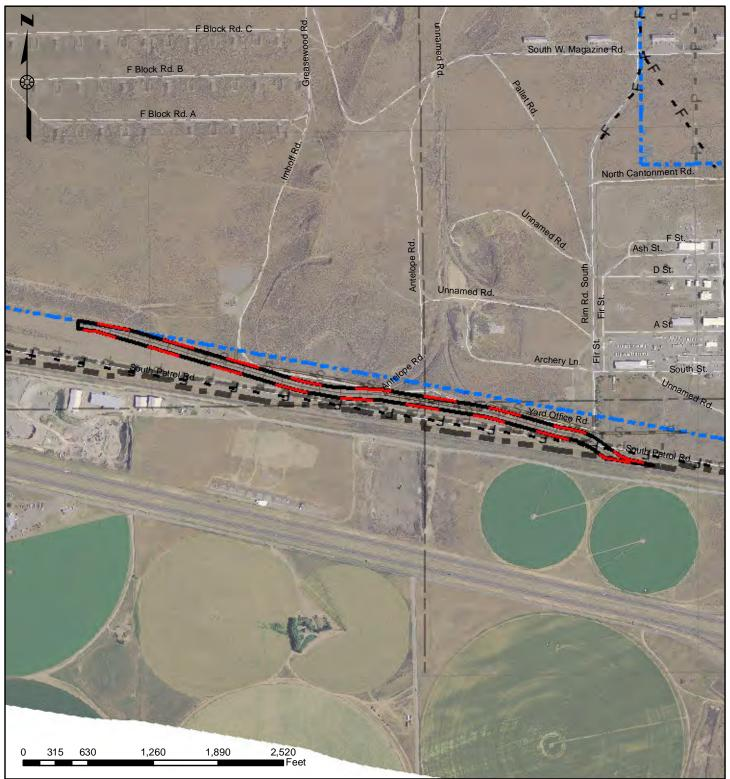
■T ■ Telephone → Railroad

Bldg. Areas -F - Fiber Optic -S - Sewer

→W - Water -P - Electrical



Camp Umatilla National Guard Training Center Utility & Access Tracts Tract 103E-1 (12.23 Ac.)



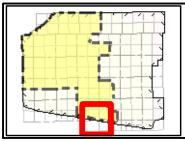




Exhibit B

-- Access

-G - Gas


-T - Telephone ----- Railroad

Bldg. Areas -F - Fiber Optic -S - Sewer

→W = Water -P - Electrical



Camp Umatilla National Guard Training Center Utility & Access Tracts Tract 103E-2 (0.53 Ac.)



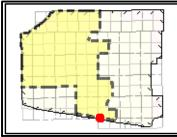




Exhibit B

-- Access

-G **-** Gas

-T **-** Telephone → Railroad


Water

Bldg. Areas -F - Fiber Optic -S - Sewer

-P - Electrical



Camp Umatilla National Guard Training Center Utility & Access Tracts Tract 103E-3 (0.56 Ac.)



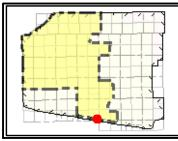




Exhibit B

-- Access

-G **-** Gas

-T **-** Telephone → Railroad

Bldg. Areas -F - Fiber Optic -S - Sewer

Water -P - Electrical



Camp Umatilla National Guard Training Center Utility & Access Tracts Tract 104E (2.45 Ac.)



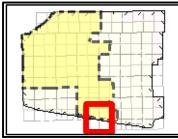




Exhibit B

-- Access

-G - Gas

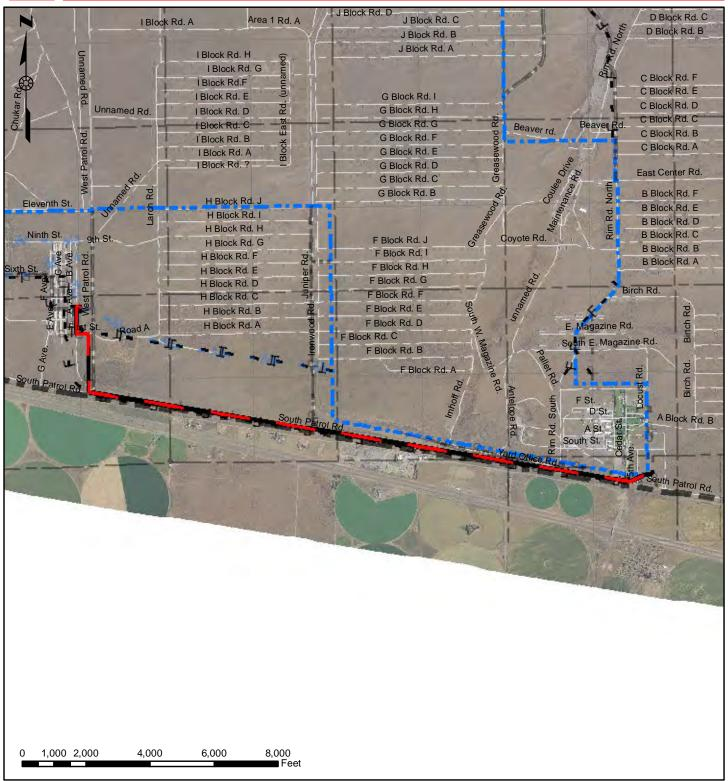
-T = Telephone → Railroad

Bldg. Areas -F - Fiber Optic -S - Sewer

Water -P - Electrical



Camp Umatilla National Guard Training Center Utility & Access Tracts Tract 105E-1 (9.76 Ac.)



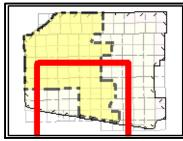




Exhibit B

Access

-G **-** Gas

Telephone ——— Railroad

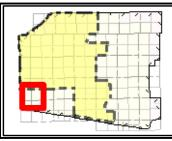
Fiber Optic -S - Sewer Bldg. Areas -F -

Water Electrical



Camp Umatilla National Guard Training Center Utility & Access Tracts Tract 105E-2 (4.95 Ac.)







Water

Exhibit B

-- Access

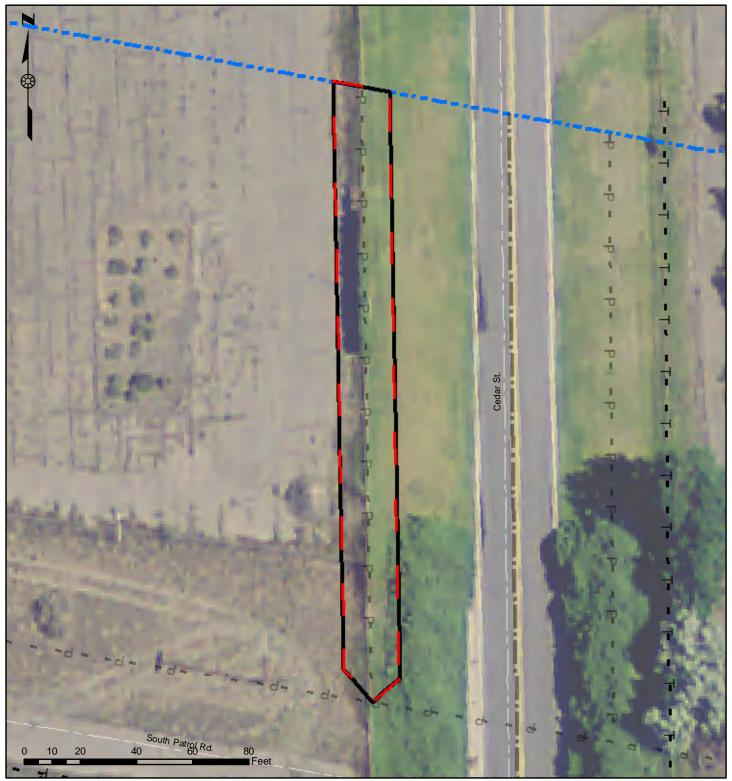
-P - Electrical

-G - Gas

-T - Telephone → Railroad



Camp Umatilla National Guard Training Center Utility & Access Tracts Tract 105E-3 (0.1 Ac.)



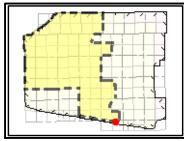




Exhibit B

-- Access

-G **-** Gas

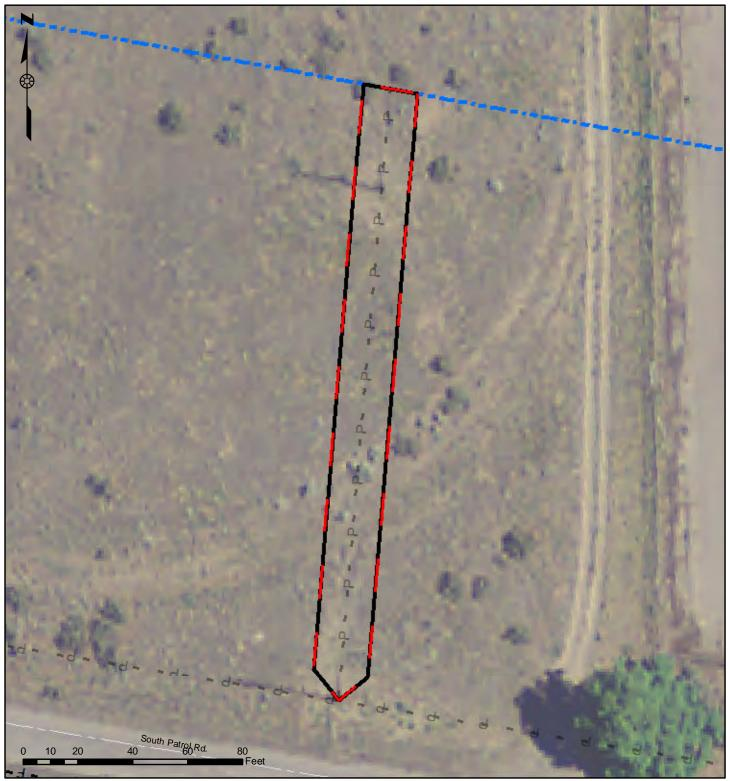
-T - Telephone → Railroad

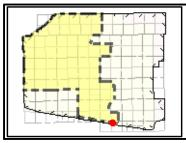
Bldg. Areas -F - Fiber Optic -S - Sewer

Water -P - Electrical



Camp Umatilla National Guard Training Center Utility & Access Tracts Tract 105E-4 (0.1 Ac.)







→W - Water

Exhibit B

-- Access -G

-G **-** Gas

Access O Gas

-T **-** Telephone → Railroad

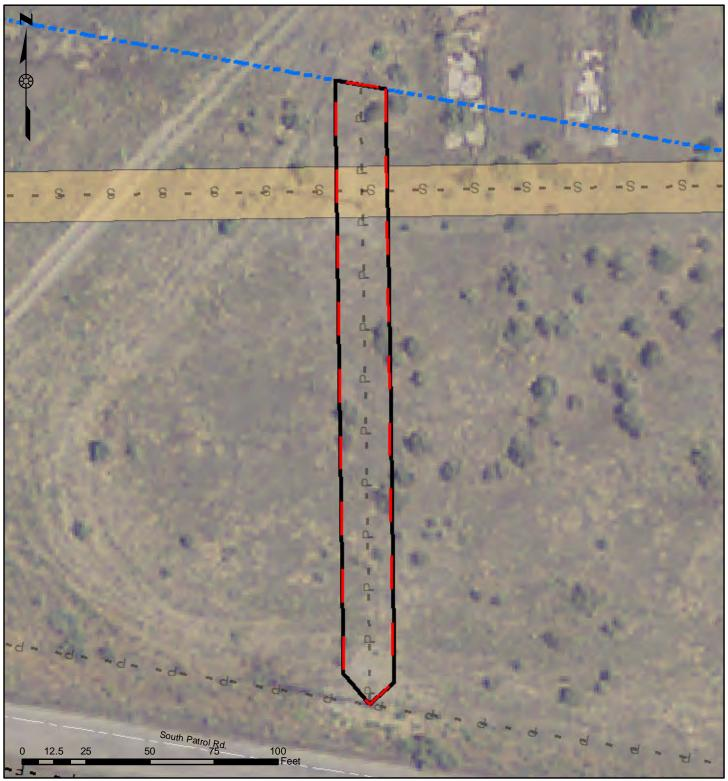
Bldg. Areas -F - Fiber Optic -S - Sewer

-P - Electrical

DISCLAMER - While the United States Army Corp of Engineers, the the United States Army Corp of Engineers of the Property of the maps and associated days, its should be specified not expected the USACE) has made a masonable while specified noted that USACE makes no warranty, representation or paranty, either express or implied, as to the content, sequence, occuracy, immérises or completeres of any of the data provided errein. The USACE, its officers, agents, employees, or servant small assume no liability for any decisions made or actions taken or not already to the case of the USACE, its officers, agents, employees or servants shall assume no liability for any decisions made or actions taken or not already the user of the maps and associated data in relaince again any information or data furnished here. By uning these maps any distribution or data furnished here. By uning these maps and associated data or actions taken or not already the country of the distribution of the user of the maps and associated and agrees to be useful to the country of the countr



Camp Umatilla National Guard Training Center Utility & Access Tracts Tract 105E-5 (0.11 Ac.)



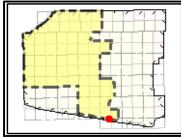




Exhibit B

-- Access

-P - Electrical

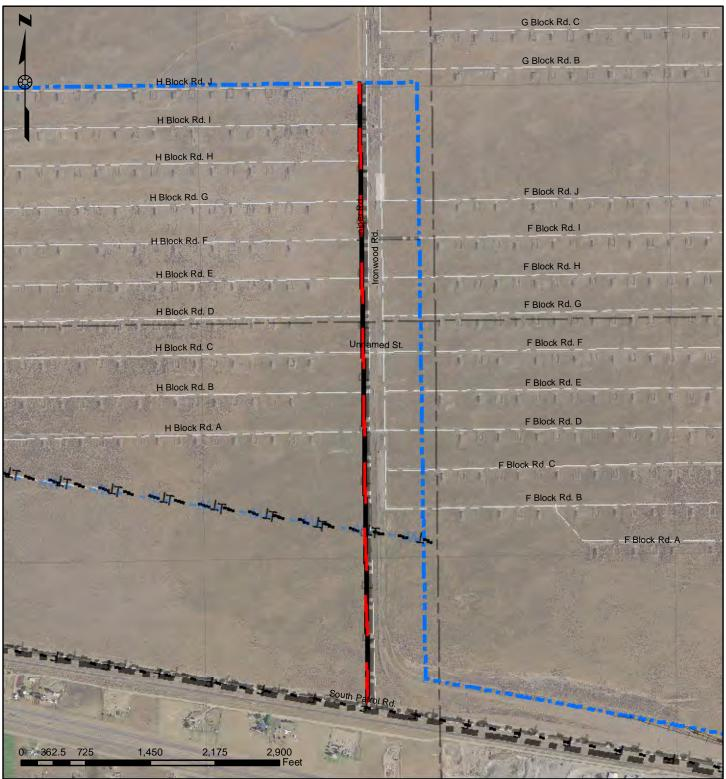
-G **-** Gas

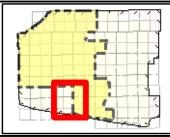
-T **-** Telephone → Railroad

Water



Camp Umatilla National Guard Training Center Utility & Access Tracts Tract 105E-6 (3.19 Ac.)







→W = Water

Exhibit B

-- Access

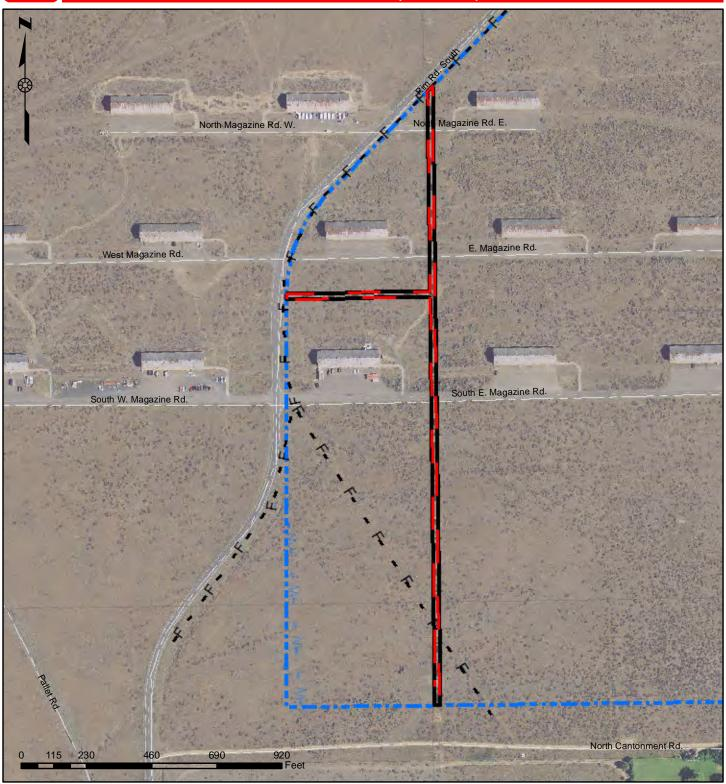
-P - Electrical

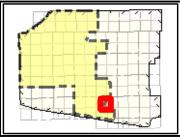
-G - Gas

-T - Telephone ----- Railroad



Camp Umatilla National Guard Training Center Utility & Access Tracts Tract 105E-7 (1.23 Ac.)







-W - Water

Exhibit B

-- Access

-P - Electrical

-G **-** Gas

-T - Telephone ----- Railroad



Camp Umatilla National Guard Training Center Utility & Access Tracts Tract 105E-10 (1.51 Ac.)



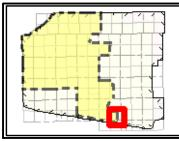




Exhibit B
--- Access

-G **-** Gas

■T ■ Telephone → Railroad

Bldg. A

Bldg. Areas -F - Fiber Optic -S - Sewer

Water -P = Electrical

DISCLABER - While the United States Army Corp of Engineers, hereinfalter interfers to USACE) has made a hearonable effort to insure the accuracy of the maps and associated data, its should be regularly as the second of the post of the second of second second of second se



Camp Umatilla National Guard Training Center Utility & Access Tracts Tract 105E-11 (1.01 Ac.)



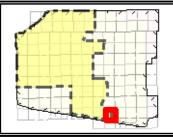




Exhibit B

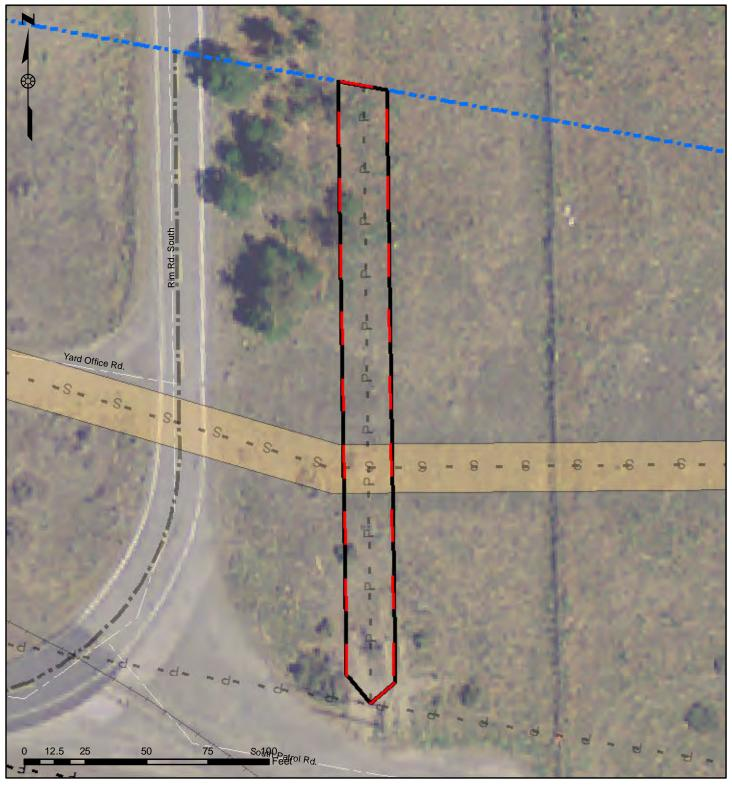
Access

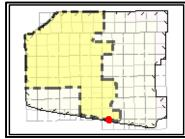
-G **-** Gas

■ Telephone → → Railroad



Camp Umatilla National Guard Training Center Utility & Access Tracts Tract 105E-12 (0.11 Ac.)







-W - Water

Exhibit B

-- Access

-G **-** Gas

-T - Telephone ----- Railroad

Bldg. Areas -F - Fiber Optic -S - Sewer

-P - Electrical



Camp Umatilla National Guard Training Center Utility & Access Tracts Tract 105E-13 (0.1 Ac.)



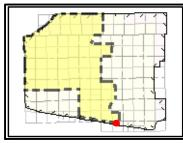




Exhibit B

-- Access

-G **-** Gas

-T **-** Telephone → Railroad

Bldg. Area

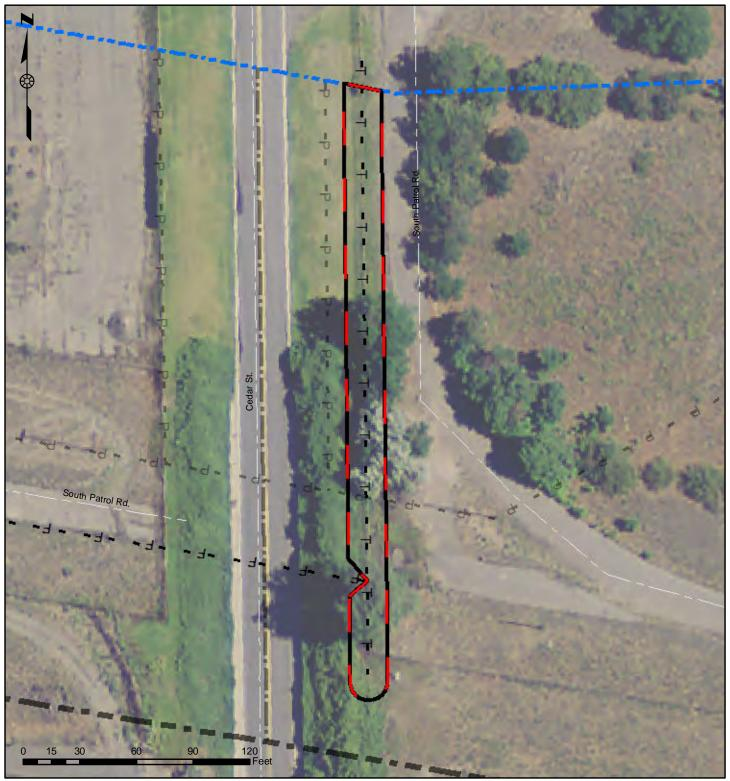
Bldg. Areas **-**F **-** Fiber Optic **-**S **-** Sewer

Water -P - Electrical

DISCLABER - While the United States Army Corp of Engineers, hereinfalter interfers to USACE) has made a meanable effort to insure the accuracy of the maps and associated das, its should be expected to the second of the second of the second of the second of the properties of the second of the second of the second of the properties of the second of the second of the second of particular the USACE, its officers, agents, employees or servants therein. The USACE, its officers, agents, employees or servants assume no liability for any decisions made or actions taken or assume no liability for any decisions made or actions taken or taken by the user of the maps and associated data in reliance pound any information or data furnished net. By using these maps any properties of the second of s



Camp Umatilla National Guard Training Center Utility & Access Tracts Tract 107E-1 (0.15 Ac.)



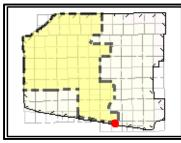




Exhibit B

-- Access

-G **-** Gas

-T **-** Telephone → Railroad

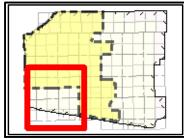
Bldg. Areas -F - Fiber Optic -S - Sewer

Water -P - Electrical



Camp Umatilla National Guard Training Center Utility & Access Tracts Tract 107E-3 (6.98 Ac.)







Water

Exhibit B

-- Access

-P - Electrical

-G **-** Gas

-T - Telephone ----- Railroad



Camp Umatilla National Guard Training Center Utility & Access Tracts Tract 107E-4 (3.96 Ac.)



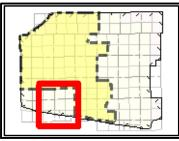




Exhibit B

-- Access

-G **-** Gas

■T ■ Telephone → Railroad

Bldg. Area

Bldg. Areas -F - Fiber Optic -S - Sewer

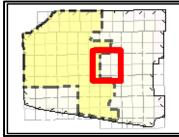
■ Water ■P ■ Electrical

DISCLABER - While the United States Army Corp of Engineers, hereinfalter interfers to USACE) has made a meanable effort to insure the accuracy of the maps and associated das, its should be expected to the second of the second of the second of the second of the properties of the second of the second of the second of the properties of the second of the second of the second of particular the USACE, its officers, agents, employees or servants therein. The USACE, its officers, agents, employees or servants assume no liability for any decisions made or actions taken or assume no liability for any decisions made or actions taken or taken by the user of the maps and associated data in reliance pound any information or data furnished net. By using these maps any properties of the second of s



Camp Umatilla National Guard Training Center Utility & Access Tracts Tract 107E-6 (4.42 Ac.)







Water

Exhibit B

-- Access

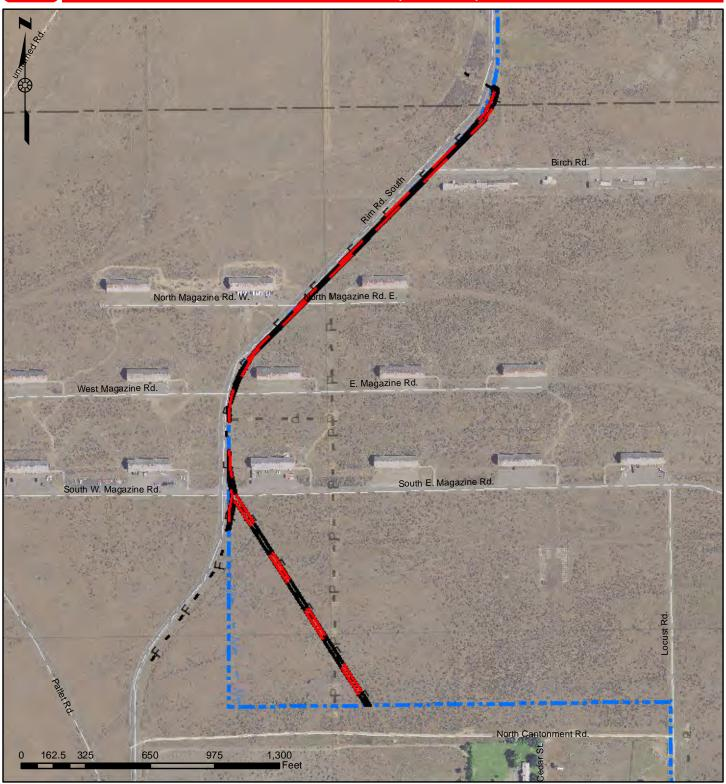
-P - Electrical

-G - Gas

-T - Telephone → Railroad



Camp Umatilla National Guard Training Center Utility & Access Tracts Tract 107E-7 (1.23 Ac.)



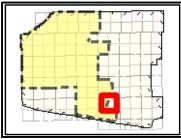




Exhibit B

-- Access

-G - Gas

-T - Telephone ----- Railroad

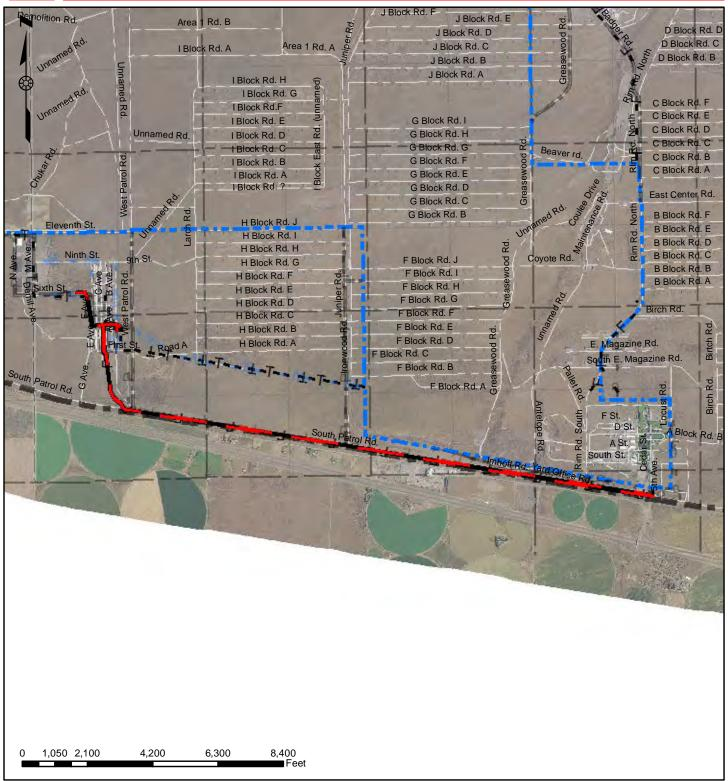
Water

Bldg. Areas -F - Fiber Optic -S - Sewer

-P - Electrical



Camp Umatilla National Guard Training Center Utility & Access Tracts Tract 107E-8 (10.43 Ac.)



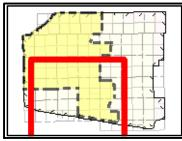




Exhibit B

-- Access

-G **-** Gas

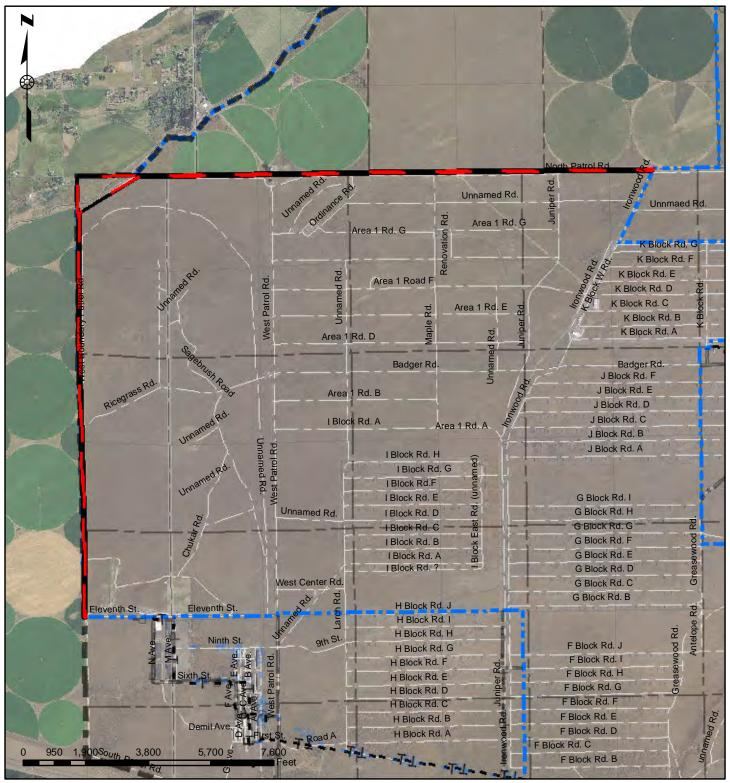
Telephone —— Railroad

Bldg. Areas =F = Fiber Optic =S = Sewer

Water Electrical



Camp Umatilla National Guard Training Center Utility & Access Tracts Tract 111E (63.74 Ac.)



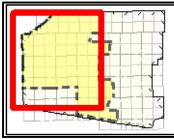




Exhibit B

Access

-G **-** Gas


Telephone Railroad

Fiber Optic -S - Sewer Bldg. Areas -F -

> Water Electrical



Camp Umatilla National Guard Training Center Utility & Access Tracts Tract 112E (640.61 Ac.)



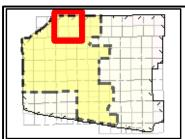


Exhibit B Boundary

UCD

→W - Water

-- Access


-P - Electrical

-G **-** Gas

■T ■ Telephone → → Railroad



Camp Umatilla National Guard Training Center Utility & Access Tracts Tract 113E-1 (0.15 Ac.)



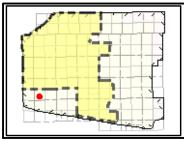




Exhibit B

-- Access

-G **-** Gas


■T ■ Telephone → → Railroad

Bldg. Areas -F - Fiber Optic -S - Sewer

→W - Water -P - Electrical



Camp Umatilla National Guard Training Center Utility & Access Tracts Tract 113E-2 (0.15 Ac.)



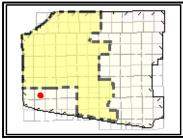




Exhibit B

-- Access

-G **-** Gas

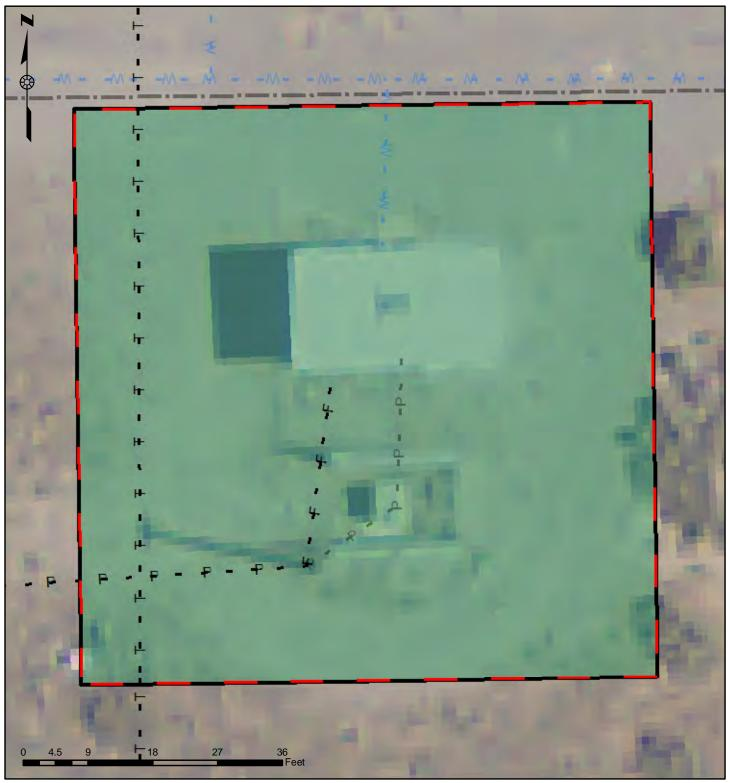
■T ■ Telephone → Railroad

Bldg. Areas -F - Fiber Optic -S - Sewer

→W - Water -P - Electrical



Camp Umatilla National Guard Training Center Utility & Access Tracts Tract 113E-3 (0.15 Ac.)



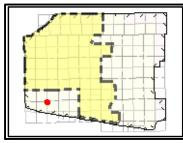




Exhibit B

--- Access -(

-G **-** Gas


Access O Gas

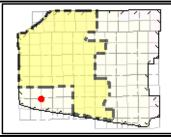
-W - Water -P - Electrical

DISCLABER - While the United States Army Corp of Engineers, hereinfalter interfers to USACE) has made a meanable effort to insure the accuracy of the maps and associated das, its should be expected to the second of the second of the second of the second of the properties of the second of the second of the second of the properties of the second of the second of the second of particular the USACE, its officers, agents, employees or servants therein. The USACE, its officers, agents, employees or servants assume no liability for any decisions made or actions taken or assume no liability for any decisions made or actions taken or taken by the user of the maps and associated data in reliance pound any information or data furnished net. By using these maps any properties of the second of s



Camp Umatilla National Guard Training Center Utility & Access Tracts Tract 113E-4 (0.11 Ac.)







Water

Exhibit B

-- Access

-P - Electrical

-G **-** Gas

-G - Gas

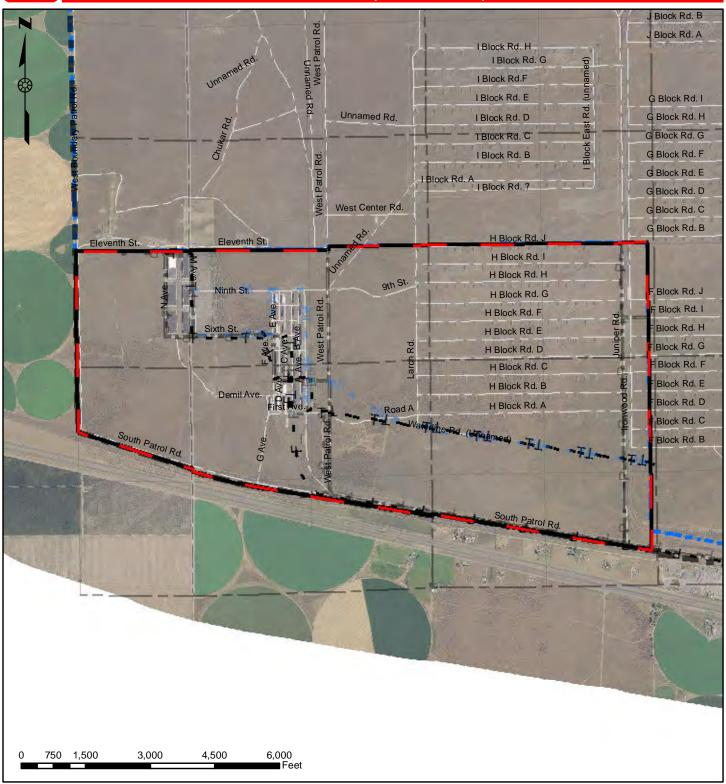
-T - Telephone → Railroad

Bldg. Areas -F - Fiber Optic -S - Sewer

(nelembaris referred to USACE) has make a reasonable entrol to the many the accuracy of the maps and associated das, its should be many the accuracy of the maps and associated das, its should be possible, which are supported to the property of the property of the possible of the property of the property of the property of the possible of the property of the property of the property of the maccuracies in the reformation provided regardless of how caused the property of the property of the property of the maccuracies in the reformation provided regardless of how caused seasome no liability for any decisions made or actions taken or to the property of pro



Camp Umatilla National Guard Training Center Utility & Access Tracts Tract 114E (1796.18 Ac.)



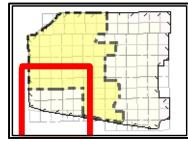




Exhibit B

-- Access

s **-**G - Gas

■T ■ Telephone → → Railroad

Bldg. Areas -F - Fiber Optic -S - Sewer

W - Water -P - Electrical

DISCLABER - While the United States Army Corp of Engineers, hereinfalter interfers to USACE) has made a meanable effort to insure the accuracy of the maps and associated das, its should be expected to the second of the second of the second of the second of the properties of the second of the second of the second of the properties of the second of the second of the second of particular the USACE, its officers, agents, employees or servants therein. The USACE, its officers, agents, employees or servants assume no liability for any decisions made or actions taken or assume no liability for any decisions made or actions taken or taken by the user of the maps and associated data in reliance pound any information or data furnished net. By using these maps any properties of the second of s

PENDING MAP FOR BOR CANAL

ROAD, NOISE, SAFETY AND UTILITY RIGHTS-OF-WAY (TO BE RESERVED EASEMENTS), 2,646.01 ACRES

SUMMARY-INTEREST, TRACT NUMBER, AND ACREAGE

RIGHTS-OF-WAY IN PERPETUITY

Roads, 60 feet wide:

Tract 102E-3, 0.49 acre, Ordnance Road/Cedar Street, non-exclusive use, paved, located off of I-84

Tract 102E-11, 0.09 acre, Irrigon-Ordnance Road, non-exclusive use, paved, located in the NW corner of UCD.

Railroads, 100 feet wide: (All located SW of cantonment area)

Tract 103E-1, 12.23 acres, Track No 752, Tract 103E-2, 0.53 acre, Track No 753, Tract 103E-3, 0.56 acre, Track No 754.

Electrical Lines, 20 feet wide:

Tract 105E-3, 0.10 acre, located in south adjacent to main access road. Tract 105E-12, 0.11 acre, located east of cantonment, NS line from EW main line,

Telephone Lines, 20 feet wide:

Tract107E-1, Parcels 1 and 2, 0.15 acre, located adjacent to main entrance.

Safety:

Right-of-Way Ptn Tract 111E (Parcel), 11.40 Acres Right-of-Way Ptn Tract 111E (Canal), 8.22 Acres Right-of-Way Ptn Tract 111E (Roads), 44.12 Acres Right-of-Way Tract 112E, 640.61 Acres

Total Safety Rights-of-Way: 704.35 Acres

Noise:

Tract 114E 1,796.18 Acres

Water Right with Priority and Reservation

Water Certificate 91003

RIGHTS-OF-WAY FOR A TERM OF 7 YEARS

Roads, 60 feet wide:

Tract 102E-1, 9.59 acres, Juniper Road, paved, located in SW.

Tract 102E-2, 0.79 acres, H Block, Road F, unpaved.

Tract 102E-4, 28.42 acres, South and West Patrol Roads, partial paved.

Tract 102E-5, 3.17 acre, Third Street and F Avenue, partial paved.

Tract 102E-6, 6.92 acres, Sixth Street and N Avenue, partial paved.

Tract 102E-7, 2.71 acres, M Avenue, partial paved.

Tract 102E-8, 12.30 acres, Rim and Badger Roads, paved. Located south of demil site.

Tract 102E-9, 0.69 acre, K Block Road, paved,

Tract 102E-10, 6.36 acres, Greasewood Road, paved, located SW of demil site,

Electrical Lines, 20 feet wide:

Tract 105E-1, Parcels 1, 2, and 3, 9.76 acres, located in south,

Tract 105E-2, Parcels 1, 2, and 3, 4.95 acres, located in SW,

Tract 105E-4, 0.10 acre, located SW of cantonment, NS line from EW line.

Tract 105E-5, 0.11 acre, located SW of cantonment, NS line from EW line.

Tract 105E-6, 3.19 acres, located between F and H Blocks, NS line from EW line.

Tract 105E-7, 1.23 acres, connection thru Red Cross area,

Tract 105E-10, 1.51 acres, located east of cantonment,

Tract 105E-11, 1.01 acres, located east of cantonment,

Tract 105E-13, 0.10 acre, located east of main road, NS line from EW main line.

Water Lines, 20 feet wide:

Tract 101E-1, 7.94 acres, located in SW,

Tract 101E-2, 0.34 acre, includes pipeline, located just N of cantonment area,

Tract 113E-1, 0.15 acre, water tower, structure No 141, located in SW,

Tract 113E-2, 0.15 acre, pump house, structure No 161, located in SW,

Tract 113E-3, 0.15 acre, pump house, structure No 160 and Communication vault, located in SW,

Tract 113E-4, 0.11 acre, pump house, structures No 133 and 135, located in SW.

Water Rights:

Right to withdraw water in amount of 996 gpm or 2.22 cfs authorized under Certificates 33765 and 33988 at Wells 4 and 5.

Sanitary Sewer and Storm Drain Lines, 20 feet wide:

Tract 104E, 2.45 acres, located in south.

Telephone Lines, 20 feet wide:

Tract 107E-3, 6.98 acres, located from 100/200 area east,

Tract 107E-4, 3.96 acres, located from 100 area east,

Tract 107E-6, Parcels 1, 2, 3, and 4, 4.42 acres, located from K Block to demil site and south.

Tract 107E-7, Parcels 1 and 2, 1.23 acres, located east of Rim Road South thru Red Cross area.

Tract 107E-8, Parcels 1, 2, and 3, 10.43 acres, located in 100 Area on South Patrol Road.

IRRIGATION CANAL RIGHT-OF-WAY (TO BE RESERVED EASEMENT FOR BUREAU OF RECLAMATION), 8.22 ACRES

Tract D2, located in Government Lots 1&2, 8.22 acres, located in Section 1, T4N, R26E, WM.

(Updated to 19 July 2022)

RIGHTS OF WAY- ESTATES AND TRACT NUMBERS

The following rights-of-way estates are assigned to the National Guard Bureau. These rights-of-way will be reserved as easements to the Army in a Deed to the Columbia Development Authority when the lands under the rights-of-way are conveyed in 2022. After that deed is recorded these reserved easements will be reassigned to the NGB by a revised DD Form1354.

Perpetual Road Rights of Way:

A perpetual and assignable right-of-way in, on, over, and across Tract Nos. 102E-3 and 102E-11 for the location, construction, operation, maintenance, alteration, and replacement of roads and appurtenances thereto; together with the right to trim, cut, fell, and remove therefrom all trees, underbrush, obstructions, and other vegetation, structures, or obstacles within the limits of the right-of-way; reserving, however, to the landowner, its heirs, successors, and assigns, all such rights and privileges as may be used without interfering with or abridging the rights and easement hereby acquired, including the right to cross over or under the right-of-way as access to their adjoining land; subject, however, to existing easements for public roads and highways, public utilities, railroads, and pipelines.

Perpetual Railroad Rights of Way:

A perpetual and assignable non-exclusive right-of-way in, on, over, and across Tract Nos. 103E-1, 103E-2 and 103E-3 for the location, construction, operation, maintenance, alteration, and replacement of a railroad and appurtenances thereto; together with the right to trim, cut, fell, and remove therefrom all trees, underbrush, obstructions, and other vegetation, structures, or obstacles within the limits of the right-of-way; reserving, however, to the landowner, its heirs, successors, and assigns, all such rights and privileges as may be used without interfering with or abridging the rights and easement hereby acquired, including the right to cross over or under the right-of-way as access to their adjoining land; subject, however, to existing easements for public roads and highways, public utilities, railroads and pipelines.

Perpetual Electrical Power Transmission Line Rights of Way:

A perpetual and assignable right-of-way in, on, over, and across Tract Nos. 105E-3 and 105E-12 for the location, construction, operation, maintenance, alteration, repair, and patrol of electrical power transmission lines, above and below the ground; together with the right to trim, cut, fell, and remove therefrom all trees, underbrush, obstructions, and other

vegetation, structures, or obstacles within the limits of the right-of-way; reserving, however, to the landowner, its heirs, successors, and assigns, all such rights and privileges as may be used without interfering with or abridging the rights and easement hereby acquired, including the right to cross over or under the right-of-way as access to their adjoining land; subject, however, to existing easements for public roads and highways, public utilities, railroads, and pipelines.

Perpetual Telecommunication Line Right-of-way:

A perpetual and assignable right-of-way in, on, over, and across Tract No.107E-1 for the location, construction, operation, maintenance, alteration, repair, and patrol of telecommunication lines, above and below the ground; together with the right to trim, cut, fell, and remove therefrom all trees, underbrush, obstructions, and other vegetation, structures, or obstacles within the limits of the right-of-way; reserving, however, to the landowner, its heirs, successors, and assigns, all such rights and privileges as may be used without interfering with or abridging the rights and easement hereby acquired, including the right to cross over or under the right-of-way as access to their adjoining land; subject, however, to existing easements for public roads and highways, public utilities, railroads, and pipelines.

Perpetual Safety Rights-of-Way:

A perpetual and assignable right-of-way for the establishment, maintenance, operation and use for a safety area in, on, over and across Tracts Nos. 111E, and 112E, consisting of the right to prohibit human habitation; the right to remove buildings presently or hereafter being used for human habitation; the right to prohibit gatherings of more than twenty-five (25) persons; the right to post signs indicating the nature and extent of the Government's control; and the right of ingress and egress over and across said land for the purpose of exercising the rights set forth herein; reserving, however, to the landowner, its heirs, successors, and assigns, all such rights and privileges as may be used without interfering with or abridging the rights and easement hereby acquired, including the right to cross over or under the right-of-way as access to their adjoining land; subject, however, to existing easements for public roads and highways, public utilities, railroads and pipelines.

Perpetual Noise Emission Right-of-way:

A perpetual and assignable right-of-way for the emission of noise at or above 104db, in, on, over and across Tract No. 114E in connection with the construction, operation and maintenance of a firing range on appurtenant lands of the United States, reserving, however, to the landowners, their heirs, successors, and assigns, all such rights and privileges as may be used without interfering with or abridging the rights and easement hereby acquired; subject, however, to existing easements for public roads and highways, public utilities, railroads and pipelines.

Perpetual 500' Height Restriction Easement:

A perpetual and assignable right-of-way for the establishment, maintenance, operation and use for a height restriction in, on, over and across Tract No. 115E, consisting of the right to cut to the

ground level and to remove trees, bushes, shrubs, and any other perennial growth or undergrowth infringing upon or extending into or above 500 ft. above the ground surface; to cut to the ground level and to remove trees, bushes, shrubs, and any other perennial growth or undergrowth which could in the future infringe upon or extend into or above 500 ft. above the ground surface; to remove, raze, or destroy those portions of buildings, other structures (including mobile objects), and land infringing on or extending into or above 500 ft. above the ground surface; to prohibit the future construction of buildings or other structures (including mobile objects) from infringing on or extending into or above 500 ft above ground surface; and the right of ingress and egress over and across said land for the purpose of exercising the rights set forth herein; reserving, however, to the landowners, their heirs, successors, and assigns, all such rights and privileges as may be used without interfering with or abridging the rights and easement hereby acquired; subject, however, to existing easements for public roads and highways, public utilities, railroads and pipelines.

Temporary Road Rights of Way:

A temporary and assignable right-of-way for a term of seven (7) years in, on, over, and across Tract Nos. 102E-1, 102E-2, 102E-4, 102E-5, 102E-6, 102E-7, 102E-8, 102E-9, 102E-10, for the location, construction, operation, maintenance, alteration, and replacement of roads and appurtenances thereto; together with the right to trim, cut, fell, and remove therefrom all trees, underbrush, obstructions, and other vegetation, structures, or obstacles within the limits of the right-of-way, reserving, however, to the landowners, their heirs, successors, and assigns, the right to cross over or under the right-of-way as access to their adjoining land, subject, however, to existing easements for public roads and highways, public utilities, railroads, and pipelines. Upon termination of this right-of-way, all roads and appurtenances may be removed or abandoned in place.

Temporary Electrical Power Transmission Line Rights of Way:

A temporary and assignable right-of-way for a term of seven (7) years in, on, over, and across Tracts Nos. 105E-1, 105E-2, 105E-4, 105E-5, 105E-6, 105E-7, 105E-10, 105E-11, and 105E-13 for the location, construction, operation, maintenance, alteration, repair, and patrol of electrical power transmission lines, above and below the ground; together with the right to trim, cut, fell, and remove therefrom all trees, underbrush, obstructions, and other vegetation, structures, or obstacles within the limits of the right-of-way; reserving, however, to the landowners, their heirs, successors, and assigns, all such rights and privileges as may be used without interfering with or abridging the rights and easement hereby acquired; subject, however, to existing easements for public roads and highways, public utilities, railroads, and pipelines. Upon termination of this right-of-way, all fixtures and facilities may be removed or abandoned in place.

Temporary Water Pipeline Right-of-way and Temporary Water Rights Use:

A temporary and assignable right-of-way for a term of seven (7) years in, on, over, and

across Tract Nos. 101E-1, 101E-2, 113E-1, 113E-2, 113E-3 and 113E-4, for the location, construction, operation, maintenance, alteration, repair, and patrol of water pipelines and appurtenances, including but not limited to a water tower and pumps and pump houses, above and below the ground; together with the right to withdraw water in the amount of 996 gpm for a seven (7) year term from Well numbers 4 and/or 5 in accordance with Water Rights Certificates 33765 and/or 33988; and together with the right to trim, cut, fell, and remove therefrom all trees, underbrush, obstructions, and other vegetation, structures, or obstacles within the limits of the right-of-way; reserving, however, to the landowners, their heirs, successors, and assigns, all such rights and privileges as may be used without interfering with or abridging the rights and easement hereby acquired; subject, however, to existing easements for public roads and highways, public utilities, railroads, and pipelines. Upon termination of this right-of-way, all fixtures and facilities may be removed by the Grantor or abandoned in place.

Temporary Sanitary Sewer and Storm Drain Pipeline Right-of-way:

A temporary and assignable right-of-way for a term of seven (7) years in, on, over, and across Tract No. 104E for the location, construction, operation, maintenance, alteration, repair, and patrol of sanitary sewer and storm drain pipelines, above and below the ground; together with the right to trim, cut, fell, and remove therefrom all trees, underbrush, obstructions, and other vegetation, structures, or obstacles within the limits of the right-of-way; reserving, however, to the landowners, their heirs, successors, and assigns, all such rights and privileges as may be used without interfering with or abridging the rights and easement hereby acquired; subject, however, to existing easements for public roads and highways, public utilities, railroads, and pipelines. Upon termination of this right-of-way, all fixtures and facilities may be removed or abandoned in place.

Temporary Telecommunication Line Right-of-Way:

A temporary and assignable right-of-way for a term of seven (7) years, in, on, over, and across Tracts Nos. 107E-3, 107E-4, 107E-6, 107E-7 and 107E-8 for the location, construction, operation, maintenance, alteration, repair, and patrol of telecommunication lines, above and below the ground; together with the right to trim, cut, fell, and remove therefrom all trees, underbrush, obstructions, and other vegetation, structures, or obstacles within the limits of the right-of-way; reserving, however, to the landowners, their heirs, successors, and assigns, all such rights and privileges as may be used without interfering with or abridging the rights and easement hereby acquired; subject, however, to existing easements for public roads and highways, public utilities, railroads, and pipelines. Upon termination of this right-of-way, all fixtures and facilities may be removed or abandoned in place.

This right-of-way will be reserved as an easement to the Bureau of Reclamation in a Deed to the Columbia Development Authority when the lands under the right-of-way are conveyed in 2022.

Perpetual Irrigation Canal Right-of-Way

A perpetual and assignable right-of-way in, on, over, and across Tract D2 for the maintenance, operation and use of an irrigation canal; together with the right to trim, cut, fell, and remove therefrom all trees, underbrush, obstructions, and other vegetation, structures, or obstacles within the limits of the right-of-way; reserving, however, to the landowners, their heirs, successors, and assigns, all such rights and privileges as may be used without interfering with or abridging the rights and easement hereby acquired; subject, however, to existing easements for public roads and highways, public utilities, railroads, and pipelines.

MEMORANDUM OF AGREEMENT BETWEEN

OREGON MILITARY DEPARTMENT ("OMD") AND COLUMBIA DEVELOPMENT AUTHORITY (CDA)

- 1. PARTIES. THIS MEMORANDUM OF AGREEMENT, dated 25 July 2016 is by and between the OREGON MILITARY DEPARTMENT (hereafter referred to as OMD) and the COLUMBIA DEVELOPMENT AUTHORITY (CDA) (hereafter referred to as CDA). The OMD's supervising representative for this agreement is the OMD's Adjutant General Deputy Director. The CDA authorized representative for this agreement is the CDA Executive Director.
- 2. <u>PURPOSE</u>. This MOA formalizes an agreement between the parties concerning the division of water rights at the former Umatilla Army Depot. Both parties were directed by the U.S. Army Base Realignment and Closure Office (BRAC) to enter into an agreement for how water rights supporting this site are to be assigned to the parties.
- 3. <u>BACKGROUND</u>. The United States Army, by and through its Base Realignment and Closure (BRAC) Office, accepted in 2011 the proposal submitted by the Local Reuse Authority (LRA) for reutilization of the federal lands declared excess. Within that accepted proposal, the Oregon Army National Guard (ORARNG) was to receive a federal license for 7,500 acres, retained in the federal register, as training lands. Umatilla County, Morrow County and the Confederated Tribes of the Umatilla Indian Reservation will also be future property owners, or have in interest in former Depot lands.

Enclosure1 is a map showing the location of the water infrastructure. Of note are well locations. Current water infrastructure use does not match with future property ownership (boundaries). Example: Wells 4 and 5 are on future Morrow County property, and are the primary potable water source for the ORARNG. Wells on future ORARNG property do not have infrastructure connecting them to the buildings / location where the water use is needed. The Oregon Military Department (OMD) contracted a Water Study in 2012. This study defined requirements based on soldier population, patterns of use, and planned build out of infrastructure to facilitate training of up to 1,200 soldiers.

In May 2016 the BRAC Office directed OMD and the CDA to come to a joint agreement recommending division of water rights. The OMD and CDA did conduct meetings and have arrived at an amicable solution. We believe that this solution provides adequate water to meet the ORARNG training mission, and that with some constructed build-out for water storage will allow the OMD to meet the 3,000 GPM for 3 hour pumping requirement for compliance with fire code. ARNG and CDA's to discuss and come to an amicable solution to determine the percentage of water rights for each entity.

4. DIVISION OF WATER RIGHTS.

The following represents the agreement for disposition of water rights by well:

Well	Water Rights	Type Water Right	Conveyance To
Well 4	1.11 cfs/498 gpm	Fire Protection	CDA
Well 5	1.11 cfs/498 gpm	Fire Protection	CDA
Well 7	2.26 cfs/1014 gpm	Fire Protection/Manufacturing	CDA
Well 7	1.72 cfs/772 gpm	Fire Protection	CDA
Well 3	0.02 cfs/10 gpm	Fire Protection	Army
Well 1	2.0 cfs/898 gpm	Fire Protection	CDA / Army
Well 1	0.34 cfs/153 gpm	Irrigation	Army
Well 2	0.78 cfs/350 gpm	Domestic	Army
Well 6	0.5 cfs/224 gpm	Domestic	Army

Following the negotiating between the ORARNG and the CDA, it was agreed that an equal split of the fire protection water rights in Well 1 could still allow for the military mission to be met. This results in 27% of the water being retained by the Army for the military mission and the remaining 73% to be transferred to the CDA through the BRAC disposal process.

- 5. SEVERABILITY. The Army and the National Guard Bureau (NGB) has expressed interest in the net water rights to be retained for the site from a water resource and security position. The Oregon Water Resources Department has also provided input for the transfer criteria, the aguifers, and states water rights interests. These positions are separate and aside from the negotiations between the ORARNG and CDA. Both Office of Secretary of Defense (OSD) and Army water rights retention policy were considered.
- 6. GOVERNING LAW. This Agreement shall be governed and construed to be in accordance with the water rights Oregon Law as directed through the Oregon Water Rights Division.
- 7. MERGER. This agreement constitutes the entire agreement between the parties. There are no understandings, agreements, or representations, oral or written, not specified herein regarding this agreement. No amendment, consent, or waiver of terms of this agreement shall bind either party unless in writing and signed by all parties. Any such amendment, consent or waiver, shall be effective only in the specific instance and for the specific purpose given. OMD and USCG by the signatures below of its authorized representatives acknowledge having read and understood this agreement and agree to be bound by its terms and conditions.

IN WITNESS WHEREOF the parties hereto have caused this Agreement to be executed by their duly authorized officers as of the dates shown

Alest.	1	2//2
Muchael	0	VCI
Michael E. Stence	el	, ,
Major Conoral		

Major General The Adjutant General

GREGORY V. SMITH **Executive Director**

Columbia Development Authority

Umatilla Chemical Depot Well Locations

Address: 78798 Ordinance Rd Hemiston. OR 97838 Umatilla Chemical Depot Future Planning & Existing Use Map Walker Rd **Oregon National Guard** NAD 83 UTM ZONE 11 N Projection: Transverse Mercator Jan. 2014 AGI KH Vells 6 & 7,

ENVIRONMENTAL PERMITS AT UMATILLA CHEMICAL DEPOT (UMCD)

APPLICABLE TO THE COLUMBIA DEVELOPMENT (CDA) PARCEL

May 13, 2020

Resource Conservation and Recovery Act (RCRA) Permit

The Umatilla Chemical Agent Disposal Facility (UMCDF) was a RCRA permitted Treatment, Storage, and Disposal Facility constructed and operated for the sole purpose of destroying the chemical agents stored at UMCD. The UMCDF has completed RCRA closure for both the facility and the storage igloos of permit ORQ 000 009 431. The applicable land use controls have been incorporated into the UMCD RCRA permit OR6 213 820 917.

The UMCD had RCRA permit OR6 213 820 917 for the storage of chemical agent and agent related waste in I-, J-, and K-Blocks and for non-agent waste storage in other locations throughout the depot. The Army has completed the RCRA closure process for the permitted units located on the Property and applicable land use controls (LUCs) have been incorporated into the permit. The Army is in the process of closing the RCRA permit. The LUCs will be established via an Easement and Equitable Servitude (EES) to be recorded on the property when it transfers out of federal ownership. The LUCs prohibit residential use, agricultural use, child care facilities and recreational uses where children may be present, and educational facilities for children/young adults.

Septic Systems Permits

The Oregon Water Pollution Control Facility Permit Number 101456 and National Pollution Discharge Elimination System (NPDES) 200-J are permits are for the individual septic systems throughout the installation, including the UMCDF. The systems in the CDA area have been winterized and/or abandoned. The Oregon Department of Environmental Quality approved the closure of the permits on April 4, 2019. Those septic tanks that have been abandoned have been filled in. The remaining winterized septic systems are UMCDF, E-38 gate, and Buildings 662 and 663. Future owners will need to apply for a new permit for these systems.

Drinking Water Permit

UMCD has two public drinking water systems. Both are non-transient/non-community systems. In both systems, water is obtained through groundwater wells and treated with gas chlorination. In 2017, 7,500 acres transferred to the National Guard Bureau with a subsequent lease to the Oregon Army National Guard (ORARNG). Both permits will remain with the ORARNG after transfer.

The Oregon Department of Human Services Drinking Water Program assigned Public Water System (PWS) Identification Number OR4101136 to the system that serves the UMCD administration area and includes wells 1, 2, 4, and 5. Water is piped from wells 4 and 5 in the southwest corner of UMCD to the administration area. Wells 1 and 2 are located in the administration area, but are currently not functioning.

PWS Identification Number OR4194664 refers to the water system that serves the northern

Commented [WCHCUHO(1]: Update may be appropriate prior to EDC MOA execution in 2022.

portion of UMCD and consists of wells 6 and 7. They support the buildings in K-Block, the northern part of the base, and the UMCDF.	



DEPARTMENT OF THE ARMY

OFFICE OF THE ASSISTANT SECRETARY OF THE ARMY INSTALLATIONS AND ENVIRONMENT 110 ARMY PENTAGON WASHINGTON, DC 20310-0110

Greg Smith
Columbia Development Authority, Executive Director
Two Marine Drive
P.O. Box 200
Boardman, Oregon, 97818

Dear Mr. Smith,

The purpose of this letter is to emphasize the requirements of preparing and submitting annual financial statements in accordance with current Economic Development Conveyance (EDC) legislation, as well as in accordance with Article 4 of the Agreement between the Army and the Columbia Development Authority ("CDA" and/or "LRA") for the less than fair market value conveyance of a 9,539.45 acre portion of the former Umatilla Chemical Depot (UMCD). The National Defense Authorization Act for FY 2010 provides for the transfer of real and personal property to a local redevelopment authority (LRA), below estimated fair market value in consideration for a share of revenues that the LRA receives from third party buyers or lessees from the sale or lease of the conveyed property. This legislation also requires all EDC recipients to reinvest proceeds received from the sale, lease or equivalent use of former military base assets into job-generation and economic redevelopment activities of or related to the Property.

Enclosure 1 lists the 12 allowable categories for reinvestment. In addition, activities that directly relate to the 12 categories may also be considered appropriate and allowable uses of proceeds.

For this approved EDC, the Department of Defense and the Army require that the CDA submit annual financial statements, certified by an independent Certified Public Accountant (CPA) that account for the reinvestment of proceeds generated from the EDC property into one or more of the allowable categories. The Army also requires a U.S. Army Audit Agency review and report of the CDA's annual financial statements. The Army requires the following from the CDA to fully evaluate whether proceeds were properly invested:

- Submit financial statements certified by an independent certified public accounting firm. The CPA's audit report should express an opinion on the CDA's financial position, results of its operations, and whether the financial statements were presented fairly in all material respects.
- Include in the statements (or as supplemental statements) a breakdown of the revenues and expenditures generated from the Property conveyed to the CDA under the EDC authority. Expenditures need to be broken down into the 12 categories to show where the proceeds were reinvested. In addition, the Army requires notes to the financial statements and supplemental schedules that further explain the sources of revenues, expenditures, and the CDA's plans for redeveloping the discounted EDC property.

For your consideration, **Enclosure 2** is a framework for financial statements that the Army finds acceptable. These examples are intended to provide only a framework for the minimum amount of data required for preparing financial statements. **Enclosure 3** is an example of notes to the financial statement explaining revenues, expenses, and future plans for the discounted EDC property. **Enclosure 4** is an example of a supplemental schedule detailing the sources of revenues. **Enclosure 5** contains the mailing addresses for the annual financial statements.

Your accounting reports must also include accurate statements of gross revenues received for Army review and verification of income. The Army will review your annual reports to include monthly totals of gross income for each source of income received by the District. Each source of revenue must be reported separately (i.e., agricultural leases, real property sales, land and building lease revenues, etc.), in line with the sources of income. These reports must be supported by transactional details that would be made available if requested by the Army. The Army will require annual reports of gross income for a period of seven (7) years following the date of Closing. Annual reporting of gross revenues by source of income must be included in the reporting required to show reinvestment of revenues and expenditures under the EDC legislation, as discussed in the prior paragraphs above, and must include payments to the Army (if any).

The Army requests your timely submission of all appropriate financial statements. If you have any questions or concerns, please contact Tom Lineer at: thomas.a.lineer. civ@army.mil or with Army G-9 at 703-371-6785.

Sincerely,

Carla K. Coulson
Deputy Assistant Secretary of the Army
(Installations, Housing, and Partnerships)

Enclosure 1 - Listing of 12 Allowable Categories

Allowable activities for reinvestment of proceeds ("the 12 Categories) are the following:

- 1. Road construction and public buildings.
- 2. Transportation management facilities.
- 3. Storm and sanitary sewer construction.
- 4. Police and fire protection facilities and other public facilities.
- 5. Utility construction.
- 6. Building rehabilitation.
- 7. Historic property preservation.
- 8. Pollution prevention equipment or facilities.
- 9. Demolition.
- 10. Disposal of hazardous materials generated by demolition.
- 11. Landscaping, grading, and other site or public improvements.
- 12. Planning for or the marketing of the development and reuse of the installation.

Enclosure 2 – Framework for Financial Statements

Below are examples of a Balance Sheet, Statement of Revenues and Expenditures, Changes in Fund Equity, and Statement of Cash Flows. These examples are intended to provide only a framework for the minimum amount of data required for preparing the financial statements. The lines items listed are not and were not intended to be all inclusive of the line items required for the statements. Local redevelopment authorities are in a better position to know what line items they should include to ensure the financial statements reasonably present, without material misstatement, their operations and financial position. DoD and the Army require certified statements to ensure that LRA's comply with Section 2715 of the 2010 National Defense Authorization Act.

Local Redevelopment Authority Balance Sheet Date (\$ in thousands)

(\$ in thousand	uə <i>j</i>			
Assets	EDC	Other	Grants	Total
Cash	(Operating	<u>(*)</u>		
Accounts receivable (Net of Allowance for Doubtful	Fund of			
Accounts)	Authority)			
Inventory				
Property, Plant and Equipment (Net of Depreciation)				
Other Assets				
Total Assets				
<u>Liabilities and Fund Equity</u>				
Liabilities				
Accounts Payable				
Contracts Payable				
Accrued Liabilities				
Deferred Revenue				
Other Liabilities				
Total Liabilities				
Fund Equity				
Investment in General Fixed Assets				
Unrestricted/Undesignated Equity				
Restricted/Designated Equity				
Total Fund Equity				
Total Liabilities and Fund Equity				
(*) Other includes sales and/or any other source of revenues,				
expenditures, and/or benefits that are derived from the disposal				
and/or other use of transferred Federal property, such as, subleases.				
The accompanying notes are an integral part of the financial				
statements. Notes should include, at a minimum, information about				
the methods used to calculate allowance for bad debts and				
depreciation and identify what or how parcels, if property was				
transferred in phases, are included in the statement				

Framework for Financial Statements (cont'd)

Statement of Revenues and Expenses

Local Redevelopment Authority Statement of Revenues and Expenses For the Period Ended [Date] (\$ in Thousands)

(φ III 1 III	jusanus)			
<u>Revenue</u>	EDC	Other (*)	Grants	Total
Sales Income Rent/Lease Income	(Operating			
Utility Income	Fund of			
Housing Income	<u>Authority)</u>			
Income from Sale of Property				
Interest Income				
Other Income				
Total Revenue				
Expenditures				
Road Construction				
Transportation management facilities				
Storm and sanitary sewer construction				
Police and fire protection facilities				
Utility construction				
Building rehabilitation				
Historic property preservation				
Pollution prevention equipment/facilities				
Demolition				
Disposal of hazardous materials				
Landscaping and other site improvements				
Planning and marketing				
Total Expenditures				
Net Revenues Less Expenditures				
-				
(*) Other includes sales and/or any other source of revenues,				
expenditures, and/or benefits that are derived from the				
disposal and/or other use of transferred Federal property, such as, subleases.				
as, subjects.				
The accompanying notes are an integral part of the financial				
statements. Notes should include, at minimum, information				
about the methods used to calculate allowance for bad debts and depreciation and identify what or how parcels, if property				
was transferred in phases, are included in the statements.				

Framework for Financial Statements (cont'd) Statement of Changes in Fund Equity

Local Redevelopment Authority Statement of Changes in Fund Equity For the Period Ended [Date] (\$ in Thousands)

(\$ III 1 IIOUS	sanus)			
Net Revenues Less Expenditures	EDC	Other	Grants	<u>Total</u>
Other Financing Sources (Uses)	(Operating	<u>(*)</u>		
Transfers in	Fund of			
Transfers out	<u>Authority)</u>			
Total Other Financing Sources (Uses) Net of				
Revenues and Other Sources Less Expenditures				
Changes in Fund Equity				
Fund Equity at Beginning of Period Fund Equity at				
End of Period				
(*) Other includes sales and/or any other source of revenues, expenditures, and/or benefits that are derived from the disposal and/or other use of transferred Federal property, such as, subleases.				
The accompanying notes are an integral part of the financial statements. Notes should include, at minimum, information about the methods used to calculate allowance for bad debts and depreciation and identify what or how parcels, if property was transferred in phases, are included in the statements.				

Framework for Financial Statements (cont'd) Statement of Cash Flows

Local Redevelopment Authority Statement of Cash Flows For the Period Ended [Date] (\$ in Thousands)

(\$ in Thous	sands)			
	EDC	Other	Grants	Total
	(Operating	(*)		
	Fund of	<u> </u>		
Cash at Beginning of Year	Authority)			XXX
	XXX			
Cash Flows from Operating Activities				
Cash received from:				
Leases				
Developer Fees				
Other				
Cash paid for:				
Wages				
Costs of Providing Services				
Net Cash Flow From Operations				
The state of the s				
Cash Flows from Investing Activities				
Cash received from:				
Sale of Property or Equipment				
Deposits received from developers				
Collection of Principal on Loans				
Cash paid for:				
Purchase of Property and Equipment				
Making loans to other entities				
Net Cash Flow from Investing Activities				
The Cash Flow from Investing Activities				
Cash Flows from Financing Activities				
Cash received from:				
Bond Proceeds				
Borrowing				
Cash paid for:				
Repayment of Loans				
Net Cash Flows from Financing Activities				
Net Increase in Cash				
The fact in Casi				XXX
Cash at End of Year	XXX			247474
Cush at Life of Teal	<u> </u>			XXX
(*) Other includes sales and/or any other source of revenues,	XXX			2424
expenditures, and/or benefits that are derived from the disposal	<u> </u>			
and/or other use of transferred Federal property, such as,				
subleases.				
The accompanying notes are an integral part of the financial				
statements. Notes should include, at minimum, information about		1		
the methods used to calculate allowance for bad debts and		1		
depreciation and identify what or how parcels, if property was		1		
transferred in phases, are included in the statements.			İ	

Enclosure 3 – Example of Explanations Included in Notes to Financial Statements

NOTE X – ARMY'S LESS THAN FAIR MARKET VALUE ECONOMIC DEVELOPMENT CONVEYANCE PROPERTY

The I I	RA Authority received acres of the former	for
conside	eration of \$XX,XXX.XX on XX Monthfor a less than fair market value ecomponent conveyance.	_
convey	e year ended XXXX, the LRA earned \$XX million in revenue from the use of the yed to it at less than fair market value by the Army. An example of a breakdown cases received is:	
	\$XX million net proceeds from the sale of one parcel of property to XXXXXX Cowhich plans to lease these buildings to industrial and office tenants.	ompany
	\$XX million deferred revenue from a deposit made by XXXXX Company on an	other

parcel of property, which plans to develop a retail shopping center on the site.

\$XX million net proceeds from an auction of personal and real property left by the Army as part of the property conveyed to the authority.

For the year ended XXXXX, the LRA incurred expenditures for:

Extending an interstate to provide access road.

Snow removal and grass cutting.

Advertising with XXXX newspaper or real estate firm.

Municipal services.

Salary and wages.

The LRA also issued a bond [or obtained a loan] of \$XX on XX month 2011 that has a 5-year term at 5 percent interest, compounded annually. Proceeds of this bond [loan] were used for XXX and will be used for XXX.

The LRA plans to redevelop the property conveyed to them at less than fair market value by the Army by building an industrial park. As of the XXXXXX, the LRA has sold (or leased) one of the parcel(s) and is in entering into agreements of sale for the other two parcels.

Enclosure 4 – Example of a Supplemental Schedule Detailing Sources of Revenue

Sale of Real Property

Local Redevelopment Authority Years Ended Fort Anywhere, Texas

Fort Anywhere, Texas			June 2010 and 2011		
	ABC College	XYZ Publishing	WE Mfg	EFG Mfg (1)	
Gen Prop Description	Child Dev. Center	Print Plant Bldg.18	Bldg 650	Bldg. 65 & 66	
Date orig. created	5/22/10	7/18/10	1/26/11	7/15/11	
Contract Amount Adjustment to Contract	\$250K	\$625K \$25K	\$1,150K	\$1,450K \$35K	
Collected in FY 2010	(\$150K)	(\$50K)			
Collected in FY 2011	\$0	(\$600K)	(\$1,150K)	(\$1,000K)	
Uncollected Balance	\$100K			\$485K	
Due to Authority FY FY	\$100K \$0	\$0	\$0	\$285K \$200K	
1.1	φυ	φυ	φυ	φ ∠ υυ ι χ	

Add any Notes Here

⁽¹⁾ Collection of future amounts could be accelerated

Enclosure 5 – Mailing Addresses for Annual Financial Statements

The District should mail its annual financial statements to the following.

To Army at:

Office of Assistant Chief of Staff for Installation Management Attn: BRAC Division (DAIM-ODB) c/o Gwen Bingham 600 Army Pentagon Washington, DC 20310-0600

With a copy to:

DAIM-ODB (BRAC Division) Attn: James E. Briggs, Program Manager Taylor Building/NC3, Room 5000 2530 Crystal Drive Arlington, VA 22202

With a copy to:

U.S. Army Corps of Engineers CENWS-RE Attn: Bruce Rhode Chief, Real Estate Division 4735 E. Marginal Way South Seattle, WA 98124-3755

DEPARTMENT OF THE ARMY

LEASE NO. DACA67-1-20-40

UNDER

BASE REALIGNMENT AND CLOSURE (BRAC) UMATILLA CHEMICAL DEPOT MORROW AND UMATILLA COUNTIES, OREGON

THIS LEASE, made on behalf of the United States, between the **SECRETARY OF THE ARMY** ("Lessor"), and the Columbia Development Authority ("Lessee").

WITNESSETH:

That the Secretary of the Army, by the authority of Title 10, United States Code, Section 2667, and for the consideration hereinafter set forth, hereby leases to the Lessee approximately 5,530.64 acres, including 1,604.33 acres for solar investigation, 40.62 acres for irrigated field crops, and 417.43 acres for igloo storage, as identified in EXHIBIT A with buildings and structures identified in EXHIBIT B.1 and shown on EXHIBIT B.2, attached hereto and made a part hereof, together with nonexclusive use of paved roads from Interstate 84, hereinafter referred to as the "Leased Premises", within the Umatilla Chemical Depot (the Depot), Oregon.

THIS LEASE is granted subject to the following conditions:

1. AUTHORIZED REPRESENTATIVES

The Secretary of the Army, the "Lessor", may act by and through the Real Estate Contracting Officer, Seattle District, or through other duly authorized representatives. Except as otherwise specifically provided, any reference herein to "Secretary of the Army", "Real Estate Contracting Officer", "Lessor" or "Chief, Real Estate Division" shall include their duly authorized representatives. Any reference to "Lessee" shall include their duly authorized representatives.

2. USE OF THE LEASED PREMISES

- a. The primary purpose for which the entire Leased Premises is to be used, in the absence of prior written approval of the Lessor for any other use, is conservation including preservation of the natural shrub-steppe desert landscape and the wildlife and wildlife habitat. In addition, there are specific limited purposes for which the Leased Premises may be used which include the following: (1) the storage of commercial goods and materials classified as non-hazardous by the Department of Transportation in igloos 914, 916, 917, 919, 947, 948, 950, 960, 979, 980 located within the "Igloo Lease Area" as shown on EXHIBIT A and identified in EXHIBIT B; (2) the conduct of boundary and topographic surveys and geotechnical and other engineering studies, within the "Solar Investigation Area" as shown on EXHIBIT A, necessary to determine the feasibility of a solar power generation plant; (3) the continued irrigated field crop use, excluding livestock, of the 40.62 acres as shown on EXHIBIT A; and (4) access to the Sub-Station noted on EXHIBIT A by existing roads for the purpose of determining equipment type and capacity. All uses are consistent with proposed Umatilla Depot Refuge Zone paragraphs 152.537, 152.538, and 152.539 as shown in EXHIBIT C:
- b. All uses of the Leased Premises are subject to many on-going Depot operations. Use of the igloos is exclusive to the Lessee. Environmental investigations for the purpose of determining the presence or absence of environmental contamination may be conducted within the "Solar Investigation Area" subject to the Lessor's approval, which shall not be unreasonably withheld. Site 39 is excluded from the Lease and Sites 11 and 39 are not to be accessed or driven on. No other uses other than conservation and passage on existing roads are allowed outside of the noted 4 areas. All aspects of use by the Lessee are subject to the conditions, restrictions, and notifications in the Environmental Protection Provisions at EXHIBIT D.
- c. The Lessor, in the Lessor's sole discretion, must approve any change to the use of the Leased Premises as set forth in condition a above. Prior to approval of any change in use requested by the Lessee, the Lessee shall furnish, at the Lessee's expense, any additional environmental analyses and documentation deemed necessary by the Lessor to comply with the National Environmental Policy Act of 1969, as amended, and implementing regulations, and other applicable environmental laws and regulations. In granting approval for the change in use, the Lessor reserves the right to impose such additional environmental protection provisions and restrictions as the Lessor deems appropriate.

3. TERM

The Leased Premises are leased for a term of five (5) years, beginning upon execution of the Lease by the Lessor, and ending five (5) years thereafter or until terminated under one or more of the conditions described in **Termination**, **Default**, **Relinquishment**, and **Remedies**, whichever is sooner.

4. TERMINATION, DEFAULT, RELINQUISHMENT, AND REMEDIES

a. Termination.

- (1) In the event of Lessor's decision to convey the Leased Premises or a portion thereof to the Lessee, this Lease shall terminate upon conveyance of the Leased Premises or a portion thereof to the Lessee with respect to that portion so conveyed.
- (2) In the event of Lessee's default, including but not limited to one or more of the events described in Paragraph b.
- (3) The Lessor may terminate this Lease and remove the Lessee, and any sublessees, in the event of a national emergency declared by the President or the Congress of the United States.
- b. Default. The following events shall be deemed to be events of default by the Lessee under this Lease:
- (1) Lessee fails to comply with any condition, provision, covenant, or warranty made under this Lease by Lessee and does not cure such failure within sixty (60) days after written notice thereof to Lessee, unless said failure to comply results from the violation of any federal, state, or local law or regulation, in which case the cure period and any extension thereof given by the federal, state, or local governmental agency authorized to enforce such law shall apply.
- (2) Lessee becomes insolvent, or makes a transfer in fraud of creditors, or makes an assignment for the benefit of creditors.
- (3) Lessee files a petition under any Section or Chapter of the United States Bankruptcy Code, as amended, or under any similar law or statute of the United States or any State thereof, or there is filed against the Lessee a petition for reorganization or for insolvency or a similar proceeding filed against Lessee.
- (4) A receiver or trustee is appointed for all, or substantially all, of the assets of the Lessee.
- (5) Lessee does or permits to be done anything which creates a lien upon the Leased Premises, unless such lien is discharged or otherwise satisfied by a bond or other appropriate mechanism, within sixty (60) days of its imposition.
- c. Sublessees. In accordance with Paragraph 10, **Transfers, Assignments,** and **Subleasing,** any sublease is subject to the conditions and terms of this Lease. Nevertheless, should default and non-compliance described in condition b. above stem from the activities of a sublessee, the Lessee is responsible for ensuring compliance,

either by corrective action itself or through the sublessee. If, in the sole discretion of the Lessor, the Lessee is making diligent, good faith efforts to obtain corrective action and compliance by the sublessee, then the Lessor's exercise of rights under condition c. will be limited to that part of the Leased Premises under the control of the sublessee.

- d. Remedies. Upon the occurrence of any of the aforesaid events of default. following applicable notice and cure periods and requirements, Lessor shall have the option to terminate this Lease, in which event Lessee shall immediately surrender the Leased Premises to Lessor, and if Lessee fails to do so, Lessor may, without prejudice to any other remedy which it may have for possession or arrearages in rent, enter upon and take possession of the Leased Premises and expel or remove Lessee and any other person who may be occupying said Leased Premises or any part thereof, without being liable for any claim of damages therefore; Lessee hereby agreeing to pay to Lessor on demand the amount of all loss and damage which Lessor may suffer by reason of such termination. Pursuit of any of the foregoing remedies shall not preclude pursuit of any other remedy herein provided, including closure of the Leased Premises or temporary suspension of activities under the Lease, or any other remedy provided by law or at equity, nor shall pursuit of any remedy herein provided constitute an election of remedies, thereby excluding the later election of an alternate remedy. Forbearance by Lessor to enforce one or more of the remedies herein provided upon an event of default shall not be deemed or construed to constitute a waiver of such default. Lessee agrees to pay to Lessor all costs and expenses incurred by Lessor in the enforcement of this Lease, including, without limitation, the reasonable fees of Lessor's attorneys when such attorneys are employed by Lessor to effect collection of any sums due hereunder or to enforce any right or remedy of Lessor.
- e. Relinquishment. This Lease may be terminated or relinquished by the Lessee by giving thirty (30) days prior written notice to the Commander, JBLM, in the manner prescribed in the Condition on **Notices**.

5. CONSIDERATION

- a. The consideration of this Lease is \$1.00 and the operation, caretaker, custody, security and maintenance of the Leased Premises by the Lessee for the benefit of the United States and the general public in accordance with the conditions herein set forth.
- b. All monies received by the Lessee from operations conducted on the Leased Premises, including, but not limited to, use fees and rental or other considerations received from its sublessees or licensees, shall be utilized by the Lessee for the protection, operation, maintenance, repair, and costs related to the protection and preservation of the Leased Premises. The Lessee shall provide an annual statement of receipts and expenditures to the Chief Real Estate Division and the Commander, JBLM. The Lessor shall have the right to perform audits or to require the Lessee to audit the records and accounts of the Lessee, sublessees or licensees, in accordance with

auditing standards and procedures promulgated by the American Institute of Certified Public Accountants or by the state, and furnish the Lessor with the results of such an audit.

6. NOTICES

All correspondence and notices given pursuant to this Lease shall be addressed, if to the Lessee, to Mr. Donald Chance, Executive Director, Columbia Development Authority, Two Marine Drive, P.O. Box 200, Boardman, OR 97818; and, if to the United States, to District Engineer, Attention: Chief Real Estate Division, Seattle District Corps of Engineers, CENWS-RE-RO, Post Office Box 3755, Seattle, Washington 98124, or as may from time to time otherwise be directed by the parties. The service of the notice shall be deemed complete upon the receipt of said notice, or the refusal thereof, by the applicable party.

7. SUPERVISION OF THE LEASED PREMISES

The use and occupation of the Premises incident to the exercise of the privileges and purposes hereby granted shall be subject to the day-to-day supervision of G-9 DAIN-ODB and approval by the Lessor and to such general rules and regulations as the Lessor may from time to time prescribe such as:

8. APPLICABLE LAWS AND REGULATIONS

- a. The Lessee and any sublessee shall comply with all applicable federal, state and local laws, ordinances, regulations and standards that are or may become applicable to their activities on the Leased Premises.
- b. The Lessee recognizes that all or portions of the Leased Premises are subject to a Federal Facility Agreement (FFA), Administrative Docket Number: 1088-06-19-120, and Resource Conservation and Recovery Act (RCRA) permits, OR6 213 820 917 and ORQ 000 009 431-01. Lessee and sublessees shall comply with the provisions of the agreement and permits. Tampering with, destroying, damaging, or modifying any security structures, barriers, warning signs, groundwater wells, or other environmental facilities or structures is strictly prohibited. Lessee shall immediately report to Lessor any such tampering, destruction, damage, or modification to Lessor and Lessee shall be responsible for reimbursing Lessor for all resulting costs to correct or repair damage caused by Lessee, its sublessees, employees, agents, or guests.
- c. Additional compliance conditions are included in Condition 23, **Environmental Protection**.

9. CONDITION OF THE LEASED PREMISES

- a. No warranties either expressed or implied are given with regard to the condition of the Leased Premises, including, without limitation, whether the Leased Premises does or does not contain asbestos or lead-based paint. The Lessee shall be deemed to have relied solely on its own judgment in assessing the overall condition of all or any portion of the Leased Premises, including, without limitation, any asbestos, lead-based paint, or other conditions on the Leased Premises. The failure of the Lessee to inspect, or to exercise due diligence to be fully informed as to the condition of all or any portion of the Leased Premises offered, will not constitute grounds for any claim or demand against the United States.
- b. The Lessee acknowledges that it has inspected the Leased Premises, knows its condition, and understands that the same is leased in an "as is" and "where is" condition, without any representations or warranties whatsoever and without obligation on the part of the United States to make any alterations, repairs, or additions thereto, except as may be specifically provided herein.
- c. Environmental Condition of Property. The Environmental Condition of Property (ECP) report and update reports prepared by the Army have been provided to the Lessee and Lessee is aware of and understands all aspects of these reports relative to the Leased Premises. The Lessor and the Lessee have jointly conducted an environmental survey of the Leased Premises to verify the observable environmental conditions, prior to Lease execution. Lessor and Lessee have made separate written records, including photographs, maps, and other documentary evidence, if appropriate. of observable property conditions which in their opinion vary from those documented in the ECP report and updates, which are included as EXHIBIT E.1 to this Lease. At the expiration, revocation, or termination of this Lease, the Lessor and the Lessee will jointly conduct an environmental condition close-out survey using the ECP Report, updates, and the documents in EXHIBIT E.1 to ascertain any changes in the environmental condition of the Leased Premises. If the Lessee refuses to participate in the close-out survey, then the Lessor will conduct the close-out survey and provide a copy to the Lessee. Environmentally significant changes will be documented as an update to the ECP Report, and the Lessee will be required to make suitable compensation to the Lessor to the extent the changed conditions are due to the Lessee's use and occupancy. The ECP Report, updates to the ECP report, and the documents provided in EXHIBIT E.1 will constitute the basis for settlement by the parties and determining any environmental restoration requirements to be completed by the Lessee in accordance with Condition 16, Restoration.
- d. Physical Condition of Property. The Lessor and the Lessee have jointly conducted an inventory and physical condition survey of the Leased Premises to ascertain the components and physical condition of the property, including vegetation, drainages, structures, utilities, and other appurtenances and fixtures on the Leased Premises. The inventory and physical condition survey is documented in the Condition

Survey report prepared by the Lessor, signed by the duly authorized representatives of both parties. These records are attached in EXHIBIT E.2 to this Lease. At the expiration or termination of this Lease, the Lessor and the Lessee will jointly conduct an inventory and physical condition close-out survey using the records in EXHIBIT E.2 to ascertain any changes in the physical condition of the Leased Premises. If the Lessee refuses to participate in the inventory and physical condition close-out survey, then the Lessor will conduct the close-out survey at the Lessee's expense and provide a copy to the Lessee. The findings of the inventory and physical condition close-out survey will constitute the basis for settlement by the parties for the restoration, in accordance with Condition 16, **Restoration**, of any leased property shown to be lost, damaged, or destroyed during the Lease term.

10. TRANSFERS, ASSIGNMENTS, AND SUBLEASING

- a. Successors. This Lease and the covenants and conditions herein contained shall be binding upon Lessee, its successors and assignees; and shall inure to the benefit of Lessee and to only such successors or assignees of the Lessee to whom Lessor has consented in writing. No transfers or assignments shall be valid unless the successor or assignees shall, by an instrument in a form sufficient for recording and acceptable to the Lessor, enter into an assumption agreement and assume all of the Lessee's obligations under this Lease. A duplicate original of that assumption agreement will be delivered to the Lessor, and the assignment shall not take effect until delivery is made.
- b. Sublease. The Lessee may sublease the Leased Premises so long as the Lessee remains primarily liable for performance of all the obligations of the Lessee hereunder. The Lessee shall neither transfer nor assign this Lease or any interest therein or any property on the Leased Premises, nor sublet the Leased Premises or any part thereof or any property thereon, nor grant any interest, privilege, or license whatsoever in connection with this Lease without the prior written consent of the Lessor, as set out in the condition on Notices. Such consent shall not be unreasonably withheld or delayed. The Lessee shall provide the Lessor a copy of every executed sublease hereunder. No sublease shall be valid unless approved by the Lessor and until such time as the Lessee has delivered to the Lessor a copy of the executed sublease. Every sublease shall contain the Environmental Protection Provisions set out in this Lease at EXHIBIT D and shall state that it is subject to the conditions and terms of this Lease and that, in case of any conflict between the instruments, this Lease will control. The Lessee shall provide each approved sublessee or licensee with a copy of this Lease.

11. COST OF UTILITIES

a. The Lessee shall pay the cost, as determined by the officer having jurisdiction over the Premises, of producing and/or supplying any utilities and other services furnished by the government or through government-owned facilities for the use of the

Lessee, including the Lessee's proportionate share of the cost of operation and maintenance of the government-owned facilities by which such utilities or services are produced or supplied. Payment to Lessor shall be made in a manner prescribed by the Lessors' Officer having such jurisdiction.

b. The Lessee has the option of obtaining utility services directly from local utility providers. The Lessor reserves the right to require the Lessee to install separate meters at its own expense for these services and require Lessee to obtain service in its own name. The Lessee shall pay for utilities on a prorated basis until meters are installed. The government shall be under no obligation to furnish utilities or services, however, prior to terminating services to Lessee, Lessee shall be provided with reasonable notice and opportunity to obtain and install utility services from a commercial provider.

12. PROTECTION OF PROPERTY

- a. The Lessee shall keep the Leased Premises in good order and in a clean, safe condition by and at the expense of the Lessee. The Lessee shall be responsible for any damage that may be caused to property of the United States by the activities of the Lessee and/or its sublessees or licensees under this Lease, and shall exercise due diligence in the protection of all property located on the Leased Premises against fire or damage from any and all other causes. Any property of the United States damaged or destroyed incident to the exercise of the privileges herein granted shall be promptly repaired or replaced by the Lessee to a condition satisfactory to said officer, or at the election of said officer, reimbursement made therefore by the Lessee in an amount necessary to restore or replace the property, except personal property, to a condition satisfactory to said officer.
- b. The Lessee shall be solely responsible for all maintenance and repairs necessary to maintain the Lease Premises in the same or better condition as at the inception of this Lease, reasonable wear and tear excepted. The Lessor shall not be required to furnish any services or facilities to Lessee or to make any repair or alteration in or to Leased Premises, except with respect to pre-existing conditions as may be necessary pursuant to environmental laws or regulations.
- c. Lessee shall provide or cause to be provided all security services necessary to assure security and safety within the Lease Premises. Any crimes or other offenses, including traffic offenses and crimes and offenses involving damage to or theft of Government property, shall be reported to the appropriate authorities for their investigation and disposition and to the Lessor as property owner.
- d. Lessee shall take or cause to be taken, all reasonable fire protection precautions at the Lease Premises.

8

13. INSURANCE

- a. At the commencement of this Lease, the Lessee will obtain from a reputable insurance company a contract of liability insurance. The insurance shall provide a minimum combined single limit of ONE AND ONE-HALF MILLION DOLLARS (\$1,500,000), whichever is greater, for any number of persons or claims arising from any one incident with respect to bodily injuries or death resulting there from, property damage, or both, suffered or alleged to have been suffered by any person or persons resulting from the operations of the Lessee under the terms and conditions of this Lease.
- b. The liability insurance policy shall insure the hazards of the Leased Premises and operations conducted in and on the Leased Premises, independent contractors, contractual liability (covering the indemnity included in this Lease agreement), and shall name the United States of America as an insured party. Each policy will provide that any losses shall be payable notwithstanding any act or failure to act or negligence of the Lessee or the United States of America or any other person; provide that the insurer will have no right of subrogation against the United States of America; and be reasonably satisfactory to the Lessor in all respects. Under no circumstances will the Lessee and any sublessee be entitled to assign to any third party rights of action that it may have against the United States of America arising out of this Lease.
- c. The Lessee shall require that the insurance company give the Commander, JBLM, and District Engineer, United States Army Corps of Engineers, Seattle District, thirty (30) days written notice of any cancellation or change in such insurance. The Commander, JBLM, and District Engineer may require closure of any or all of the Leased Premises during any period for which the Lessee does not have the required insurance coverage. The Lessee shall require its insurance company to furnish to the Commander, JBLM, and District Engineer, certificates of insurance evidencing the purchase of such insurance. The minimum amount of liability insurance coverage is subject to revision by the Commander, JBLM, and District Engineer every two (2) years or upon renewal or modification of this Lease.
- d. As to those structures and improvements on the Leased Premises constructed by or owned by the United States, for such periods as the Lessee is in possession of the Leased Premises pursuant to the terms and conditions of this Lease, the Lessee shall procure and maintain at the Lessee's cost a standard fire and extended coverage insurance policy or policies on the Leased Premises to the full insurable value thereof. The Lessee shall procure such insurance from a reputable company or companies. The insurance policy shall provide that in the event of loss thereunder, the proceeds of the policy or policies, at the election of the United States, shall be payable to the Lessee to be used solely for the repair, restoration or replacement of the property damaged or destroyed, and any balance of the proceeds not required for such repair, restoration or replacement shall be paid to the United States. If the United States does not elect by notice in writing to the insurer within sixty (60) days after the damage or

destruction occurs to have the proceeds paid to the Lessee for the purposes hereinabove set forth, then such proceeds shall be paid to the United States, provided however that the insurer, after payment of any proceeds to the Lessee in accordance with the provision of the policy or policies, shall have no obligation or liability with respect to the use or disposition of the proceeds by the Lessee. Nothing herein contained shall be construed as an obligation upon the United States to repair, restore or replace the Leased Premises or any part thereof should it be diminished in value, damaged, or destroyed.

e. The Lessee may require any sublessees, assignees, transferees, or successors, as joint and several responsible parties with the Lessee for those portions of the Leased Premises under their control, to maintain and carry at their expense portions of the insurance requirement.

14. RIGHT TO ENTER

- a. The United States, its officers, agents and employees, reserve a right to enter upon the Leased Premises at any time and for any purpose necessary or convenient in connection with government purposes; to make inspections, to make any other use of the lands as may be necessary in connection with government purposes, and the Lessee shall have no claim for damages on account thereof against the United States or any officer, agent, or employee thereof, except as may be authorized under the Federal Tort Claims Act or other applicable law.
- b. Additional rights to enter are reserved in Condition 23, **Environmental Protection.**

15. INDEMNITY AND HOLD HARMLESS

a. The Lessee and any sublessee agree to assume all risks of all loss or damage to property and injury or death to persons by reason of or incident to its possession and/or use of the Leased Premises or the activities conducted under this Lease. The Lessee and any sublessee expressly waive all claims against the United States of America for any such loss, damage, personal injury or death caused by or occurring as a consequence of such possession and/or use of the Leased Premises by the Lessee and any sublessee. The Lessee, to the extent authorized by applicable law, and any sublessee further agree to indemnify and hold harmless the Army, its officers, agents and employees, from and against all suits, claims, demands or actions, liabilities, judgments, costs and attorneys' fees arising out of, or in any manner predicated upon, personal injury, death, or property damage resulting from, related to, caused by, or arising out of the possession and/or use of the Leased Premises by the Lessee. The Lessor will give the Lessee notice of any claim against it covered by this indemnity as soon after learning of such claim as practicable.

- b. The Lessee and any sublessee shall indemnify and hold harmless the United States of America from any costs, expenses, liabilities, fines, or penalties resulting from discharges, releases, emissions, spills, storage, disposal, or any other action by the Lessee giving rise to any claim or action to determine if the United States of America has any potential liability, civil or criminal, or responsibility under federal, state or local environmental laws.
- c. Conditions a. and b. of this condition and the obligations of the Lessee hereunder shall survive the expiration or termination of the Lease and any conveyance of the Leased Premises. The Lessee's obligation hereunder shall apply whenever the United States of America incurs costs or liabilities for the Lessee's actions giving rise to liability under this section.
- d. The Lessee shall be responsible for any costs, expenses, liabilities, fines, or penalties under federal state or local environmental laws, resulting from discharges, release, emissions, spills, storage or disposal of hazardous substances resulting from Lessee's activities on the Leased Premises during the term of the Lease.
- e. Any sublessees, assignees, transferees, or successors shall be jointly and severally responsible with the Lessee for those portions of the Leased Premises under their control.

16. RESTORATION

On or before the expiration of this Lease or its termination by the Lessee, the Lessee shall vacate the Leased Premises, remove the property of the Lessee, and restore the Leased Premises to a condition satisfactory to said officer. If, however, this Lease is revoked, the Lessee shall vacate the Leased Premises, remove said property and restore the Leased Premises to the aforesaid condition within such time as the said officer may designate. In either event, if the Lessee shall fail or neglect to remove said property and restore the Leased Premises, then, at the option of the said officer, the property shall either become the property of the United States without compensation therefore, or the said officer may cause the property to be removed and no claim for damages against the United States or its officers or agents shall be created by or made on account of such removal and restoration work. The Lessee shall also pay the United States on demand any sum which may be expended by the United States after the expiration, revocation, or termination of this Lease in restoring the Leased Premises.

17. NON-DISCRIMINATION

a. The Lessee shall not discriminate against any person or persons or exclude them from participation in the Lessee's operations, programs, or activities conducted on the Leased Premises because of race, color, religion, sex, age, handicap, or national origin.

b. The Lessee, by acceptance of this Lease, is receiving a type of Federal assistance and, therefore, hereby gives assurance that it will comply with the provisions of Title VI of the Civil Rights Act of 1964, as amended (42U.S.C. § 2000d); the Age Discrimination Act of 1975 (42 U.S.C. § 6102); the Rehabilitation Act of 1973, as amended (29 U.S.C. § 794); and all requirements imposed by or pursuant to the Directive of the Department of Defense (32 CFR Part 300) issued as Department of Defense Directives 5500.11 and 1020.1, and Army Regulation 600-7. This assurance shall be binding on the Lessee, its agents, successors, transferees, sublessees, and assignees.

18. SUBJECT TO EASEMENTS

- a. This Lease is subject to all existing easements, or those subsequently granted as well as established access routes for roadways and utilities located, or to be located, on the Leased Premises, provided that the proposed grant of any new easement or route will be coordinated with the Lessee, and easements will not be granted which will, in the opinion of the District Engineer, interfere with the current use of the Leased Premises by the Lessee.
- b. This Lease is additionally subject to a license for the continued irrigated field crop use of the 40.62 acres as shown on EXHIBIT A, but only until harvest of the crop established at the time this Lease is executed.

19. SUBJECT TO MINERAL INTERESTS

This Lease is subject to all outstanding mineral interests. As to Federally-owned mineral interests, it is understood that they may be included in present or future mineral leases issued by the Bureau of Land Management (BLM) which has responsibility for mineral development on federal lands. The Lessor will provide lease stipulations to BLM for inclusion in said mineral leases that are designed to protect the Leased Premises from activities that would interfere with the Lessee's operations or would be contrary to local law.

20. PROHIBITED USES

- a. The Lessee or its sublessees shall not permit gambling on the Leased Premises, except for state lottery tickets in accordance with applicable state and local laws and regulations, or install or operate, or permit to be installed or operated thereon, any device which is illegal; or use the Leased Premises or permit it to be used for any illegal business or purpose. There shall not be conducted on or permitted upon the Leased Premises any activity which constitutes a nuisance.
- b. The Lessee or its sublessees shall not construct or place any structure, improvement, or advertising sign or allow or permit such construction or placement

without prior written approval of the Commander, JBLM and the Chief Real Estate Division.

- c. The Lessee or its sublessees shall not sell, store, or dispense, or permit the sale, storage, or dispensing of beer or other intoxicating liquors on the Leased Premises.
- d. The Lessee or its sublessees shall not construct or operate any mobile or temporary fuel storage or dispensing facility. Lessee or its sublessees shall not utilize the property for commercial vehicle parking except as necessary for the permitted uses described in Paragraph 2, **Use of the Leased Premises**.
- e. The Lessee or its sublessees shall not conduct any activities for the purposes of exploring for or developing fugacious minerals or mineral deposits.
- f. See additional Use Restrictions in the Environmental Protection Provisions at EXHIBIT D.

21. WASTE OF NATURAL RESOURCES

The Lessee shall cut no timber, conduct no mining operations, remove no sand, gravel, or kindred substances from the ground, commit no waste of any kind, nor in any manner substantially change the contour or condition of the Leased Premises except as authorized in writing by the Lessor.

22. DISPUTES CLAUSE

- a. Except as provided in the Contract Disputes Act of 1978 (41 U.S.C. 601-613) (the Act), all disputes arising under or relating to this Lease shall be resolved under this clause and the provisions of the Act.
- b. "Claim", as used in this clause, means a written demand or written assertion by the Lessee seeking, as a matter of right, the payment of money in a sum certain, the adjustment of interpretation of lease terms, or other relief arising under or relating to this Lease. A claim arising under this Lease, unlike a claim relating to this Lease, is a claim that can be resolved under a lease clause that provides for the relief sought by the Lessee. However, a written demand or written assertion by the Lessee seeking the payment of money exceeding \$100,000 is not a claim under the Act until certified as required by subparagraph c.(2) below.
- c. (1) A claim by the Lessee shall be made in writing and submitted to the District Engineer for a written decision. A claim by the Government against the Lessee shall be made in writing and shall have a written response by the Executive Director of the Lessee.

- (2) For Lessee claims exceeding \$100,000, the Lessee shall submit with the claim a certification that:
 - (i) the claim is made in good faith; and
 - (ii) supporting data are accurate and complete to the best of the Lessee's knowledge and belief and;
 - (iii) the amount requested accurately reflects the Lease adjustment for which the Lessee believes the Lessor is liable.
- (3) If the Lessee is an individual, the certificate shall be executed by that individual. If the Lessee is not an individual, the certification shall be executed by:
 - (i) a senior company official in charge of the Lessee's location involved; or
 - (ii) an officer or general partner of the Lessee having overall responsibility of the conduct of the Lessee's affairs.
- d. For Lessee claims of \$100,000 or less, the District Engineer must, if requested in writing by the Lessee, render a decision within 60 days of the request. For Lessee-certified claims over \$100,000, the District Engineer must, within 60 days, decide the claim or notify the Lessee of the date by which the decision will be made.
- e. The District Engineer's decision shall be final unless the Lessee appeals or files a suit as provided in the Act.
- f. At the time a claim by the Lessee is submitted to the District Engineer or a claim by the Government is presented to the Lessee, the parties, by mutual consent, may agree to use alternative means of dispute resolution. When using alternate dispute resolution procedures, any claim, regardless of amount, shall be accompanied by the certificate described in subcondition c.(2) of this condition, and be executed in accordance with subcondition c.(3) of this condition.
- g. The Government shall pay interest or the amount found due and unpaid by the Lessor from:
- (1) the date the District Engineer received the claim (properly certified if required), or
- (2) the date payment otherwise would be due, if that date is later, until the date of payment. Simple interest on claims shall be paid at the rate, fixed by the Secretary of the Treasury as provided in the Act, which is applicable to the period during

which the District Engineer receives the claim and then at the rate applicable for each six-month period as fixed by the Treasury Secretary during the pendency of the claim.

h. The Lessee shall proceed diligently with the performance of the Lease, pending final resolution of any request for relief, claim, or action arising under the Lease, and comply with any decision of the District Engineer.

23. ENVIRONMENTAL PROTECTION

- a. The Lessee will use all reasonable means available to protect the environment and natural resources, and where damage nonetheless occurs from activities of the Lessee or its sublessees, the Lessee shall be liable to remediate the environment and/or restore the damaged resources. The Lessee shall not disrupt, damage, obstruct, or impede environmental restoration work, operations, or facilities on the Leased Premises. The Lessee shall indemnify the Lessor, to the extent authorized by applicable law, for any costs incurred as a result of Lessee's breach of this provision.
- b. The Lessee and any sublessee shall be solely responsible for obtaining at its cost and expense any regulatory or environmental permits required for its operations under the Lease, independent of any existing permits. The Lessee or sublessee shall be required to obtain its own EPA Identification Number, if applicable.
- c. The Lessor's rights under this Lease specifically include the right of Government officials to inspect, upon reasonable notice, the Leased Premises for compliance with environmental, safety, and occupational health laws and regulations, whether or not the Government is responsible for enforcing them. Such inspections are without prejudice to the right of duly constituted enforcement officials to make such inspections. The Lessor normally will give the Lessee twenty-four (24) hours prior notice of its intention to enter the Leased Premises unless it determines the entry is required for safety, environmental operations, or security purposes. The Lessee shall have no claim on account of any such entry against the Lessor or any officer, agent, employee, or contractor thereof.
- d. Lessee or sublessees shall provide Lessor with notice of any environmental field activities no later than 10 business days prior to initiation of such activities. Lessee and sublessees shall allow the Lessor's agents and representative to be present during all such investigations provided that Lessor's agents comply with the same reasonable health and safety requirements applicable to those persons conducting the investigation. Upon written request by Lessor, Lessee or sublessees shall provide to Lessor, free of any charge, representative splits of requested samples acquired for the purpose of laboratory analyses.
- e. The Government, its officers, agents, employees, contractors, and subcontractors have the right, upon reasonable notice to the Lessee and any

sublessee, to enter upon the Leased Premises for the purposes enumerated in this condition:

- (1) to conduct investigations and surveys, including, where necessary, drilling, soil and water sampling, test pitting, testing soil borings, and other environmental investigations;
- (2) to inspect field activities of the Lessor and its employees, agents, contractors, and subcontractors for environmental compliance;
- (3) to construct, operate, maintain, or undertake any other response or remedial action, including, but not limited to, monitoring wells, soil removal, pumping wells, and treatment facilities.
- f. The Lessee shall prepare and maintain a Lessor-approved plan for responding to fuel and other chemical spills prior to commencement of operations on the Leased Premises. Such plan shall be independent of the Umatilla Chemical Depot Plan and, except for initial fire response and/or spill containment, shall not rely on use of installation personnel or equipment. Should the Lessor provide any personnel or equipment, whether for initial fire response and/or spill containment, or otherwise on the request of the Lessee, or request of any Army officer conducting timely cleanup actions, the Lessee agrees to reimburse the Lessor for its costs.
- g. The Lessee shall not construct or make or permit its sublessees or assigns to construct or make any alterations, additions, or improvements to or installations upon or otherwise modify or alter the Leased Premises in any way which may adversely affect the Umatilla Chemical Depot environmental program, environmental cleanup, human health, or the environment without the prior written consent of the Lessor. Such consent may include a requirement to provide the Lessor with a performance and payment bond satisfactory to it in all respects and other requirements deemed necessary to protect the interests of the United States. For construction or alterations, additions, modifications, improvements or installations (collectively "work") in the proximity of operable units or solid waste management units (SWMUs) that are part of any Federal or State RCRA Corrective Action Program, State Remediation Consent Orders, or the Umatilla Chemical Depot IRP, such consent may include a requirement for written approval by the Government's Remedial Project Manager. Except as such written approval shall expressly provide otherwise, all such approved alterations, additions, modifications, improvements, and installations shall become Government property when annexed to the Leased Premises.
- h. The Lessee shall not conduct or permit its sublessees to conduct any subsurface excavation, digging, drilling or other disturbance of the surface without the prior written approval of the Lessor.

- i. The Lessee and any sublessee shall comply with the provisions of any health or safety plan in effect under the Umatilla Chemical Depot's Installation Response Plan (IRP) during the course of any currently ongoing or future response or remedial actions. Any inspection, survey, investigation, or other response or remedial action will, to the extent practical, be coordinated with representatives designated by the Lessee and any sublessee. The Lessee and any sublessee shall have no claim on account of such entries against the United States or any officer, agent, employee, contractor, or subcontractor thereof, except as may be authorized under other applicable law. In addition, the Lessee and any sublessee shall comply with all applicable federal, state and local occupational safety and health regulations.
- j. The Lessee shall not store or dispose of any toxic or hazardous materials on the Leased Premises unless authorized pursuant to 10 U.S.C. 2692. The Lessee shall strictly comply with the hazardous waste requirements under Resource Conservation and Recovery Act (RCRA), or it's Oregon Department of Environmental Quality (ODEQ) equivalent. Except as specifically authorized by the Lessor in writing, the Lessee must provide at its own expense hazardous waste management facilities, complying with all laws and regulations. Lessor's hazardous waste management facilities will not be available to the Lessee. Any violation of the requirements of this condition shall be deemed a material breach of this Lease. Umatilla Chemical Depot accumulation points for hazardous and other wastes will not be used by the Lessee or any sublessee. Neither will the Lessee or any sublessee permit its hazardous wastes to be commingled with hazardous waste of the Lessor.
 - k. Also see the conditions, restrictions, and notifications at EXHIBIT D.

24. HAZARDOUS SUBSTANCES NOTICE

To the extent such information is available on the basis of a complete search of Lessor's files, notice regarding hazardous substances stored for one year or more, known to have been released or disposed of on the Leased Premises, is provided in the Environmental Protection Provisions at EXHIBIT D. The Lessee should consult the ECP for more detailed information.

25. OTHER ENVIRONMENTAL RESTRICTION

The Lessee shall submit to the Lessor, and maintain thereafter, an Environmental Compliance Plan, which describes in detail, the program for environmental management and method of compliance, by the user of any portion of the Leased Premises, whether Lessee or sublessees. The Environmental Compliance Plan shall include all Army, federal, state, and local laws and regulations for the use, management, generation, storage, treatment, and disposal of all hazardous waste, hazardous materials, and hazardous substances associated with the Leased Premises anticipated to result from the activities of the Lessee or sublessees. Each Environmental Compliance Plan for a portion of the Leased Premises, or request of

waiver of the requirement for a plan due to the non-hazardous nature of the proposed use, must be submitted and approved in writing by the Lessor prior to occupancy of the intended portion of the Leased Premises and prior to the execution of the Lease. Thereafter, each such Environmental Compliance Plan shall be incorporated into the Lease, and shall be included as an exhibit in any sublease. The Lessee shall be responsible for ensuring the preparation of all documents, records, and reports associated with the environmental compliance of its operation. No liability or responsibility shall attach to the Lessor as a result of the Lessor's review and approval of the Environmental Compliance Plan under this paragraph, except as may be authorized by other applicable law.

26. SITE SPECIFIC CONDITIONS AND RESTRICTIONS

- a. If used by the Lessee, any herbicides and pesticides must be incompliance with federal, state, and local laws and regulations. In addition the use, permitting, application, reporting and disposal of these agents are required to be in accordance with these laws.
- b. The Lessee is required to comply with the security procedures of the Depot and will be considered visitors. All Lessee employees, contractors, and invitees are required to obtain badges, be subject to any questions or searches, and any other security requirements.
- c. The Lessee will be allowed access to the Depot only through the security entrance from I-84 during established normal business hours. Any access required other than these hours must be coordinated in advance, in writing, during regular business hours and may be subject to charges for the additional hours needed to provide entry gate personnel.
- d. All maintenance requested on the Leased Premises is the sole responsibility of the Lessee and must be funded by the Lessee. If maintenance is provided by the Depot operating contractor or a Government sub-contractor, the Lessee shall reimburse the government directly following the completion of services. The costs for those services will be equal to the Government's cost.
- e. The Leased Premises is internal to the Depot and aspects of Depot operations are continuing daily which will require access on or through the Leased Premises. This includes National Guard staff and contractors, Depot staff for maintenance and perimeter security patrols, contractors working on environmental sites, occupants of igloos and buildings, etc.

27. HISTORIC PRESERVATION

The Lessee shall not remove or disturb, or cause or permit to be removed or disturbed, any historical, archaeological, architectural, or other cultural artifacts, relics,

remains, or objects of antiquity located or discovered on the Leased Premises. In the event such items are discovered on the Leased Premises, the Lessee shall immediately notify said officer and protect the site and the material from further disturbance until said officer gives clearance to proceed.

28. SOIL AND WATER CONSERVATION

The Lessee shall maintain, in a manner satisfactory to said officer, all soil and water conservation structures that may be in existence upon said Leased Premises at the beginning of, or that may be constructed by the Lessee during the term of this Lease, and the Lessee shall take appropriate measures to prevent or control soil erosion within the Leased Premises. Any soil erosion occurring outside the Leased Premises resulting from the activities of the Lessee shall be corrected by the Lessee as directed by the said officer.

29. TAXES

Any and all taxes imposed by the state or its political subdivisions upon the property or interest of the Lessee in the Leased Premises shall be paid promptly by the Lessee. If and to the extent that the property owned by the United States is later made taxable by state or local governments under an Act of Congress, the Lease shall be renegotiated.

30. COVENANT AGAINST CONTINGENT FEES

The Lessee warrants that no person or selling agency has been employed or retained to solicit or secure this Lease upon an agreement or understanding for a commission, percentage, brokerage, or contingent fee, excepting bona fide employees or established commercial or selling agencies maintained by the Lessee for the purpose of securing business. For breach or violation of this warranty, the United States shall have the right to annul this Lease without liability or, in its discretion, to require the Lessee to pay, in addition to the Lease rental or consideration, the full amount of such commission, percentage, brokerage, or contingent fee.

31. OFFICIALS NOT TO BENEFIT

No member of or delegate to Congress or resident commissioner shall be admitted to any share or part of this Lease or to any benefits to arise therefrom. However, nothing herein contained shall be construed to extend to any incorporated company if this Lease is for the general benefit of such corporation or company.

32. SEVERAL LESSEES

If more than one Lessee is named in this Lease the obligation of said Lessees herein contained shall be joint and several obligations.

33. MODIFICATIONS

This Lease contains the entire agreement between the parties hereto, and no modification of this agreement, or waiver, or consent hereunder shall be valid unless the same be in writing, signed by the parties to be bound or by a duly authorized representative, and this provision shall apply to this condition as well as all other conditions of this Lease.

34. NO COMMITMENTS FOR FUTURE USE

This Lease does not commit the United States to any renewals of the use authorized herein beyond the expiration of the term provided for in the Condition on **Term** or to any future reuse or disposal and does not create any right or expectation for the Lessee or its sublessees or tenants to acquire the leased property.

35. DISCLAIMER

This Lease is effective only insofar as the rights of the United States in the Leased Premises are concerned; and the Lessee shall obtain any permit or license which may be required by applicable federal, state or local statute in connection with the use of the Leased Premises. It is understood that the granting of this Lease does not preclude the necessity of obtaining a Department of the Army permit for activities which involve the discharge of dredge or fill material or the placement of fixed structures in the waters of the United States, pursuant to the provisions of Section 10 of the Rivers and Harbors Act of March 3, 1899 (33 USC 403), and Section 404 of the Clean Waters Act (33 USC 1344).

36. AVAILABILITY OF FUNDS

The Lessor's obligation to pay or reimburse any money under this Lease is subject to the availability of appropriated funds, and nothing in this Lease shall be interpreted to require obligations or payments by the United States in violation of the Anti-Deficiency Act; provided that the Lessor shall otherwise comply with applicable statutory requirements and its obligations under the terms of this Lease.

37. IMPROVEMENTS TO LEASED PREMISES

- a. The Lessee and its sublessees, may make improvements to the Leased Premises:
 - (1) upon prior written consent of the Lessor,
- (2) said improvements are undertaken or constructed in a good and workmanlike manner and in accordance with all requirements of applicable federal,

state and local ordinances and with the rules, regulations and requirements of all departments, boards, bureaus, officials and authorities having jurisdiction thereover,

- (3) said improvements will not preclude the use of the Leased Premises for purposes anticipated by disposal-related documentation prepared to satisfy the requirements of the National Environmental Policy Act of 1969, which documentation may include, without limitation, a Record of Environmental Consideration or an Environmental Assessment, or by the Reuse Plan, and
- (4) All necessary permits for such improvements shall be obtained by the Lessee.
- b. If required by applicable law, the Lessor agrees to cooperate with the Lessee and to execute any documents or permits reasonably required for the undertaking by the Lessee of any such improvements, provided that the Lessee shall discharge any expense or liability of the Lessor in connection therewith.
- c. The Lessee shall provide to the Lessor, at the Lessee's expense, upon receipt thereof by the Lessee, copies of all permits, certificates of occupancy, and other approvals, including copies of all plans submitted in connection therewith, obtained from governmental authorities in connection with the construction, use and occupancy of such building or improvement.
- d. The Lessor's grant of consent under this Condition 38 shall not singularly relieve the Lessee of its indemnification obligations under Condition 16 with regard the subject matter of said grant of consent.
- e. This provision shall not apply to the performance of routine maintenance activities at the Leased Premises by the Lessee or any sublessees.

38. COMPLIANCE WITH EXECUTIVE ORDER 13658

It has been determined this contract is not subject to Executive Order 13658 or the regulations issued by the Secretary of Labor in 29 CFR part 10 pursuant to the Executive Order, and the following provisions:

a. If a duly authorized representative of the United States discovers or determines, whether before or subsequent to executing this contract, that an erroneous determination regarding the applicability of Executive Order 13658 was made, contractor, to the extent permitted by law, agrees to indemnify and hold harmless the United States, its officers, agents, and employees, for and from any and all liabilities, losses, claims, expenses, suits, fines, penalties, judgments, demands or actions, costs, fees, and damages directly or indirectly arising out of, caused by, related to, resulting from or in any way predicated upon, in whole or in part, the erroneous Executive Order 13658 determination. This includes contractor releasing any claim or entitlement it

would otherwise have to an equitable adjustment to the contract and indemnifying and holding harmless the United States from the claims of subcontractors and contractor employees.

39. COMPLIANCE WITH EXECUTIVE ORDER 13706

It has been determined this contract is not subject to Executive Order 13706 or the regulations issued by the Secretary of Labor in 29 CFR part 13 pursuant to the Executive Order.

40. EXHIBITS

Listed Exhibits are incorporated and made a part of this Lease:

EXHIBIT A- Map of Leased Premises

EXHIBIT B.1- List of Leased Igloos

EXHIBIT B.2- Map of Leased Igloos

EXHIBIT C-Umatilla Depot Refuge Zone

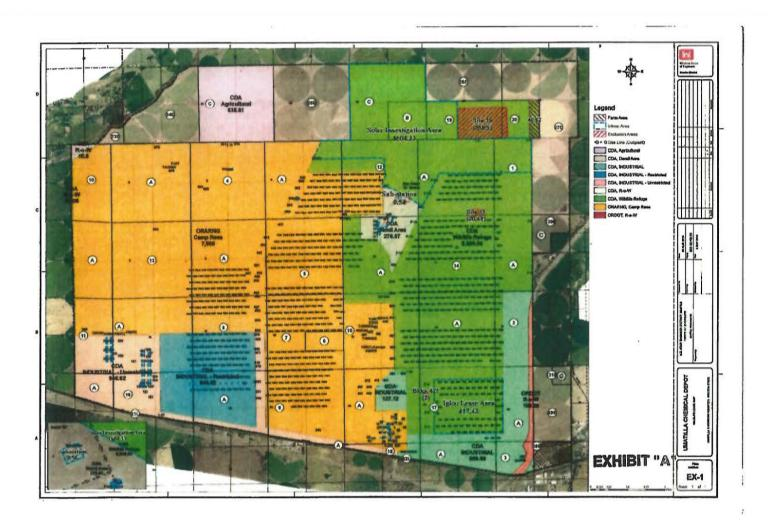
EXHIBIT D-Environmental Protection Provisions

EXHIBIT E.1-Environmental Survey of Leased Premises

EXHIBIT E.2-Inventory and Physical Condition Survey

effect	In WITNESS WHEREOF, the undersigned has executed this Lease to be ive as of this, 2019.
	THE UNITED STATES OF AMERICA
	WHITE.WILLIAM. G.1230212941 G.1230212941
	WILLIAM G. WHITE Chief, Real Estate Division Real Estate Contracting Officer
2019.	THIS LEASE is also executed by the Lessee this day of
2015.	COLUMBIA DEVELOPMENT AUTHORITY
	By: Treas Said

Greg Smith
Executive Director

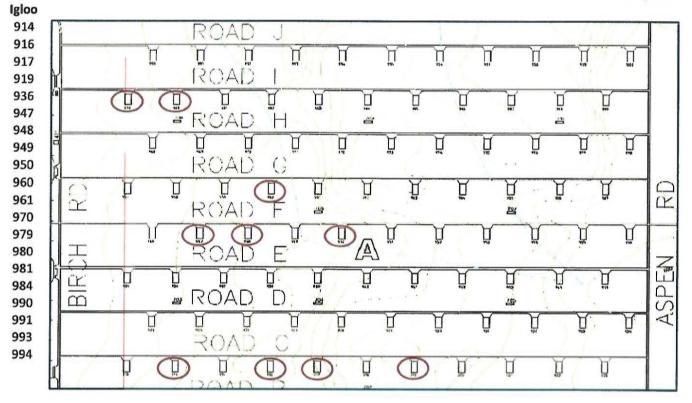


Igloos for Lease

			1	T	10/23/2019
Igloo	Road	Single or Double	Lock or Seal	Seal Number (1239-)	Comment
914	С	D	seal	717	A STATE OF THE STA
916	С	D	seal	994	
917	С	D	seal	956	
919	С	D	seal	721	
947	F	D	seal	Metal 2715	
948	F	D	seal	Metal 2714	
950	F	D	seal	713	
960	G	D	seal	Metal 2685	
979	ı	D	seal	739	
980	I	D	seal	738	

Map Igoos for Lease to Walla Walla Foundry

October 23, 2019



UMATILLA DEPOT REFUGE ZONE

152.537 Umatilla Depot Refuge Zone

Purpose – The purpose of the (UDR) Umatilla Depot Refuge Zone is to provide a dedicated zoning classification to preserve the natural shrub-steppe desert landscape and contribute to the preservation of wildlife and wildlife habitat. It is also designed to retain a natural landscape and open space resource of regional significance, and to provide for low impact recreation, natural and historic heritage interpretation, and environmental education opportunities. Uses are limited to those that will provide for the protection, restoration and management of wildlife and wildlife habitat resources within the zone.

152.538 Uses Permitted with a Zoning Permit.

In a UDR Zone, the following uses and their accessory uses are permitted upon the issuance of a zoning permit, pursuant to section 152.007, 152.025 and supplementary regulations in 152.010 through 152.016 and 152.545 through 152.562.

- Ecotype Preserve/ Wildlife
 Refuge/Open Space Preserve and
 associated accessory uses including but
 not limited to wildlife observation
 facilities, plant propagation facilities for
 on-site restoration, natural heritage
 interpretive displays, and public
 restrooms.
- Interpretive/visitor center not to exceed 15,000 square feet (larger facilities require conditional use approval). Said uses can include facilities such as natural and historic heritage displays, exhibit areas, gallery,

- small theater, administrative offices, classrooms, dining areas/café, planetarium, subsidiary gift/book shop, public conveniences, and associated parking.
- 3. Low impact recreation facilities including but not limited to non-motorized uses such as hiking trails, bicycling paths, equestrian trails, and picnic facilities.
- 4. Observatory.
- 5. Utility facilities and roads including the construction and maintenance of electric and telephone transmission lines, gas and water distribution lines, sewage collection lines, road development and maintenance, construction and maintenance of railroad lines, and related facilities, but excluding commercial facilities for the purpose of generating power for public use.
- 6. Commercial storage in existing structures with existing access. Use shall be limited to igloos that have direct access to a roadway.

152.539 Conditional Uses Permitted.

In the UDR Zone, the following uses may be permitted conditionally via administrative review (152.769), subject to the requirements of this Section , the applicable criteria in 152.061, 152.610 through 152.616 and 152.545 through 152.562. and findings that the proposed use: complies with the



Comprehensive Plan, Zoning Ordinance, and other relevant County policies; will serve a useful purpose to the area and to the purpose of the UDR Zone as stated herein; and will be designed and built so as to reduce potential negative impacts to both neighboring parcels and the primary purpose of the UDR Zone. All conditional use applications associated with an established UDR Zone shall submit as part of the application a general land-use plan schematic for the Refuge/Preserve indicating the longer range management and facilities vision for the Zone, and a more detailed site plan for the specific conditional use request sufficient to evaluate design and landuse considerations associated with the permit request. A zoning permit will be issued following final approval of a conditional use

- Interpretive/visitor center with accessory uses, not including parking, in excess of 15,000 square feet.
- Commercial operations conducted for the mining and processing of geothermal resources, aggregate and other mineral resources or other subsurface resources.
- 3. Short term stay (14 days or less) commercial campground with

associated support facilities,

- Farm use, as defined in ORS 215.203, excluding livestock feedlots and sale yards, hog and poultry farms.
- The propagation or harvesting of a forest product.
- Commercial solar power generation for sale for public use.
- 7. Private cemetery or burial site.

152.540 Dimensional Standards

In a UDR Zone, the following dimensional standards shall apply;

- (1) Minimum Parcel. The minimum lot size shall be one acre unless written proof, from the Department of Environmental Quality is provided which shows that an approvable subsurface disposal system can be permitted, or the minimum lot size shall be the minimum necessary to carry out the intent and purpose of the proposed use and is also consistent with the purpose and intent of the UDR Zone.
- (2) Setback: No building shall be located closer than 20 ft. from a property line, street or road.

ENVIRONMENTAL PROTECTION PROVISIONS

The following conditions, restrictions, and notifications will be attached, in a substantially similar form, as an exhibit to the lease and any sublease and be incorporated therein by reference in order to ensure protection of human health and the environment.

1. FEDERAL FACILITIES AGREEMENT

The Lessor acknowledges that the Umatilla Chemical Depot has been identified as a National Priorities List (NPL) site under the Comprehensive Environmental Response, Compensation and Liability Act (CERCLA) of 1980, as amended. The Lessee acknowledges that the Lessor has provided it with a copy of the Umatilla Chemical Depot Federal Facility Agreement (FFA). For so long as the Property remains subject to the FFA, the Lessee, its successors and assigns, agree that they will not interfere with United States Department of the Army activities required by the FFA. In addition, should any conflict arise between the FFA and any amendment thereto and the lease provisions, the FFA provisions will take precedence. The Lessor assumes no liability to the Lessee, its successors and assigns, should implementation of the FFA interfere with their use of the Property.

2. USE OF THE SITE

The site shall not be used for purposes other than those authorized in the lease without the prior written approval of the Lessor.

3. Use Restrictions

The United States Department of the Army has undertaken careful environmental study of the Property and concluded that the land use restrictions set forth below are required to ensure protection of human health and the environment. The Lessee, its successors or assigns, shall not undertake nor allow any activity on or use of the property that would violate the land use restrictions contained herein.

- (1) <u>Residential Use Restriction</u>. The Lessee, its successors and assigns, shall use the Property solely for the specified commercial activities and not for residential purposes. For purposes of this provision, residential use includes, but is not limited to, single family or multifamily residences; child care facilities; and nursing home or assisted living facilities; and any type of educational purpose for children/young adults in grades kindergarten through 12.
- (2) Groundwater Restriction. The Lessee, its successors and assigns, shall not access or use ground water underlying the Property for any purpose without the prior written approval of United States Department of the Army. For the purpose of this restriction, "ground water" shall have the same meaning as in section 101(12) of the Comprehensive Environmental Response, Compensation and Liability Act (CERCLA).



- (3) <u>Landfill Restriction</u>. The Lease Property has a non-hazardous waste landfill. The Lessee, its successors and assigns, shall not conduct or permit others to conduct any excavation activities (i.e. digging, drilling, or any other excavation or disturbance of the land surface or subsurface) or other activities, which may damage the landfill cover and liners. A site map depicting the location of the Non-Hazardous Waste Landfill Parcels is provided in Enclosure 1.
- (4) The Lease Property has natural and artificial Burrowing Owl burrows. The Lessee, its successors and assigns, shall not disturb or conduct activities adjacent to the burrows. Enclosure 1 contains a map of the burrow locations.

4. REGULATORY OR ENVIRONMENTAL PERMITS

The Lessee and any sublessee shall be solely responsible for obtaining at its cost and expense any regulatory or environmental permits required for its operation under the lease, independent of any existing permits. Copies of all required operation permits will be provided to the Army. The Lessee will also be required to obtain a USEPA identification number, if applicable.

5. LESSEE COMPLIANCE DURING ENVIRONMENTAL RESPONSE ACTION

- A. Lessee shall not construct or make or permit its sub-lessees or assigns to construct or make any substantial alterations, additions, or improvements to or installations upon or otherwise modify or alter the Property in any way which may adversely affect response activities or human health and the environment without the prior written consent of the Lessor. Such consent may include a requirement to provide the Lessor with a performance and payment bond satisfactory to it in all respects and other requirements deemed necessary to protect the interest of the United States.
- B. Lessee shall indemnify and hold harmless the United States of America from any costs, expenses, liabilities, fines, or penalties resulting from discharges, release, emissions, spills, storage, disposal, or any other action by the Lessee giving rise to United States of America liability, civil or criminal, or responsibility under Federal, state, or local environmental laws.
- C. Lessee shall be responsible for any costs, expenses, liabilities, fines, or penalties resulting from discharges, release, emissions, spills, storage, disposal, or any other action by the Lessee giving rise to Lessee liability under Federal, state, or local environmental laws.
- D. The Lessee agrees to comply with the provisions of health or safety plans prepared for environmental response activities during the course of any of response action. Any environmental response activity (e.g., inspection, survey, investigation, or other corrective measures) will, to the extent practicable, be coordinated with representatives designated by the Lessee or any sub-lessees. The Lessee or sub-lessees shall have no claim on account of such entries against the United States or any officer, agent, employee, contractor, or subcontractor thereof, except as authorized under the Federal Tort Claims Act. In addition, the Lessee and any sub-lessees shall comply with all applicable Federal, State, and local occupational safety and health regulations.

6. NOTICE OF POTENTIAL PRESENCE OF MUNITIONS AND EXPLOSIVES OF CONCERN (MEC)

- A. The Property was previously used for storage of explosive and chemical munitions. The Lessee is hereby notified that due to the former use of the Property as a military installation, the Property may contain munitions and explosives of concern (MEC). The term MEC means specific categories of military munitions that may pose unique explosives safety risks and includes: (1) Unexploded Ordnance (UXO), as defined in 10 U.S.C. §101(e)(5); (2) Discarded military munitions (DMM), as defined in 10 U.S.C. §2710(e)(2); or (3) Munitions constituents (e.g., TNT, RDX), as defined in 10 U.S.C. §2710(e)(3), present in high enough concentrations to pose an explosive hazard.)
- B. The Lessor represents that, to the best of its knowledge, no MEC or chemical munitions are currently present on the Property. Notwithstanding the Lessor's determination, the parties acknowledge that there is a possibility that MEC or chemical munitions may exist on the Property. If the Lessee, any subsequent owner, or any other person should find any MEC or chemical munitions on the Property, they shall immediately stop any intrusive or ground-disturbing work in the area or in any adjacent areas and shall not attempt to disturb, remove or destroy it, but shall immediately notify the Local Police Department so that appropriate explosive ordnance disposal personnel can be dispatched to address such MEC as required under applicable law and regulations.
- D. Access Rights. (1) The Lessor reserves an assignable right of access on, over, and through the Property, to access and enter upon the Property in any case in which a munitions response action is found to be necessary, or such access and entrance is necessary to carry out a munitions response action on adjoining property. Such easement and right of access includes, without limitation, the right to perform any additional investigation, sampling, testing, testpitting, surface and subsurface clearance operations, or any other munitions response action necessary for the United States to meet its responsibilities under applicable laws and as provided for in the Lease. This right of access shall be binding on the Lessee, its successors and assigns, and shall run with the land.
- (2) In exercising this access right, the Lessor shall give the Lessee reasonable notice of the intent to enter on the Property, except in emergency situations. Lessor shall use reasonable means, without significant additional cost to the Lessor, to avoid and/or minimize interference with the Lessee's and the Lessee's successors' and assigns' use of the Property. Such easement and right of access includes the right to obtain and use utility services, including water, gas, electricity, sewer, and communications services available on the property at a reasonable charge to the United States. Excluding the reasonable charges for such utility services, no fee, charge, or compensation will be due the Lessee nor its successors and assigns, for the exercise of the easement and right of access hereby retained and reserved by the United States.
- (3) In exercising access right, neither the Lessee nor its successors and assigns, as the case maybe, shall have any claim at law or equity against the United States or any officer, employee, agent, contractor of any tier, or servant of the United States based on actions taken by the United States or its officers, employees, agents, contractors of any tier, or servants pursuant

to and in accordance with this Paragraph. In addition, the Lessee, its successors and assigns, shall not interfere with any munitions response action conducted by the Lessor on the Property.

7. NOTICE OF THE PRESENCE OF ASBESTOS

- A. The Lessee is hereby informed and does acknowledge that non-friable asbestos or asbestos-containing material ("ACM") has been found on the Lease Property. The Lease Property may contain improvements, such as buildings, facilities, equipment, and pipelines, above and below the ground, that contain non-friable asbestos or ACM. The Occupational Safety and Health Administration (OSHA) and the Environmental Protection Agency have determined that such unprotected or unregulated exposure to airborne asbestos fibers increases the risk of asbestos-related diseases, including certain cancers that can result in disability or death.
- B. The Lessee acknowledges that it has inspected or has had the opportunity to inspect the Property as to its asbestos and ACM condition and any hazardous or environmental conditions relating thereto. The Lessee shall be deemed to have relied solely on its own judgment in assessing the overall condition of all or any portion of the Property, including, without limitation, any asbestos or ACM hazards or concerns.

8. NOTICE OF THE PRESENCE OF LEAD-BASED PAINT (LBP)

- A. The Lessee is hereby informed and does acknowledge that all buildings on the Property, which were constructed or rehabilitated prior to 1978, are presumed to contain lead-based paint. Lead from paint, paint chips, and dust can pose health hazards if not managed properly. Every purchaser of any interest in Residential Real Property on which a residential dwelling was built prior to 1978 is notified that there is a risk of exposure to lead from lead-based paint that may place young children at risk of developing lead poisoning.
- B. The Lessee acknowledges that it has inspected or has had the opportunity to inspect the Property as to its lead-based paint content and condition and any hazardous or environmental conditions relating thereto. The Lessee shall be deemed to have relied solely on its own judgment in assessing the overall condition of all or any portion of the Property, including, without limitation, any lead-based paint hazards or concerns.

9. PCB NOTICE

- A. The Lessee is hereby informed and does acknowledge that equipment containing polychlorinated biphenyls (PCBs) exists on the Property to be conveyed, described as follows: transformers containing oil with less than less than 50 ppm PCB. All PCB-containing equipment has been properly labeled in accordance with applicable laws and regulations.
- B. The Lessee acknowledges that it has inspected or has had the opportunity to inspect the Property as to the presence of PCBs and PCB-containing equipment and any hazardous or environmental conditions relating thereto. The Lessee shall be deemed to have relied solely on its own judgment in assessing the overall condition of all or any portion of the Property, including, without limitation, any PCB hazards or concerns.

10. PESTICIDE NOTICE

The Lessee is hereby notified and acknowledges that registered pesticides have been applied to the property conveyed herein and may continue to be present thereon. The Lessor and Lessee know of no use of any registered pesticide in a manner (1) inconsistent with its labeling or with the Federal Insecticide, Fungicide, and Rodenticide Act (FIFRA)(7 U.S.C. § 136, et seq.) and other applicable laws and regulations, or (2) not in accordance with its intended purpose.

The Lessee covenants and agrees that if the Lessee takes any action with regard to the property, including demolition of structures or any disturbance or removal of soil that may expose, or cause a release of, a threatened release of, or an exposure to, any such pesticide, Lessee assumes all responsibility and liability.

JOINT SURVEY AND INSPECTION OF ENVIRONMENTAL CONDITION OF GOVERNMENT LEASED PROPERTY

UMATILLA CHEMICAL DEPOT

Lease No: DACA67-1-20-40

SECTION I PROPERTY DATA AND ENVIRONMENTAL CONDITION AGREEMENT

Date of Survey: Originally Surveyed 10 November 2015. Site Surveyed 25 November 2019, Igloos were not entered during this survey.

Date of Lease Commencement: (Date signed by Lessor)

Date Possession Taken:

Leased Land Area:

Total Leased Area: 5,530.64 Acres

Leased Area For Igloo Rentals: 417.43 Acres Leased Area For Irrigated Field Crop: 40.62 Acres

Leased Area For Solar Development Investigation: 1,604.33

Leased Building Area:

<u>lgloo</u>	Size (SF)	Igloo	Size (SF)		
A 914	2147	A 948	2147		
A 916	2147	A 950	2147		
A 917	2147	A 960	2147	Total	21,470
A 919	2147	A 979	2147		,
A 947	2147	A 980	2147		

ENVIRONMENTAL CONDITION DESCRIPTION OF THE EXTERIOR AND THE INTERIOR OF THE LEASED PROPERTY See Attached Sheets 2-7.

JOINT AGREEMENT ON THE ENVIRONMENTAL CONDITION OF THE PROPERTY

We, the undersigned, jointly made a survey and inspection of the environmental condition of the property mentioned above. We agree that as of the date of the survey, the environmental condition of the property is as described herein.

Name and Signature of the Lessee

400

Greg Smith Executive Director

Columbia Development Authority

Name, Title, and Signature of Lessor Representative

LANIGAN.MICHEL Digitally signed by LANIGAN.MICHELE.M.1149287929 E.M.1149287929

Date: 2019.11.25 12:41:39 -08'00'

Michele Lanigan

BRAC Environmental Coordinator

Umatilla Chemical Depot

SECTION II-ENVIRONMENTAL CONDITION OF LAND LEASED (VISIBLE EVIDENCE OF EXISTING-SPILLS, CONTAMINATION ETC.)

PRE LEASE ENVIRONMENTAL CONDITION	POST LEASE ENVIRONMENTAL CONDITION
ENTIRE LEASE AREA 5530.64 ACRES	
Good to Fair Condition. Majority of land is in	
shrub-steppe cover type with no land disturbance	
minus the presence of roads and igloos. Significant	
portions of the area have had a die-off of sage brush.	
Land cover shows no significant erosion. General	
Environmental restrictions associated with the area include	
"Site 39" - excluded from lease, Site 11 Landfill - excluded	
From lease. Limited groundwater plume subject to pump	
And Treat remediation. The northern area of the lease	
does contain a significant colony of Borrowing Owls,	
Partially established through an artificial borrow program.	
,	
IGLOO LEASE AREA 417.43 ACRES	
Good to Fair Condition. Majority of land is in	
shrub-steppe cover type with no land disturbance	
minus the presence of roads and igloos. Significant	
portions of the area have had a die-off of sage brush.	
parameter and an arrange arran	
IRRIGATED FIELD CROP AREA 40.62 ACRES	
Good. 20 acres in undisturbed shrub-steppe cover type.	,
The remainder of area is in irrigated crop cover type.	
The remainder of area is in impated crop cover type.	
SOLAR DEVELOPMENT INVESTIGATION 1604.33 AC	
Good to Fair Condition. Majority of land is in	
shrub-steppe cover type with no land disturbance	
minus the presence of roads and igloos. Significant	
portions of the area have had a die-off of sage brush.	
Land cover shows no significant erosion. General	
Environmental restrictions associated with the area include	
"Site 39" – excluded from lease, Site 11 Landfill – excluded	
From lease. Limited groundwater plume subject to pump	
And Treat remediation. The northern area of the lease	
does contain a significant colony of Borrowing Owls,	1
partially established through an artificial borrow program.	
partially established through an artificial porrow program.	

SECTION II-INTERIOR AND EXTERIOR ENVIRONMENTAL CONDITION OF LEASED BUILDINGS (VISIBLE EVIDENCE OF EXISTING-SPILLS, CONTAMINATION ETC.)

PRE LEASE ENVIRONMENTAL CONDITION	POST LEASE ENVIRONMENTAL CONDITION
IGLOO A 904	FOST LEASE ENVIRONMENTAL CONDITION
1 - 1 - 1 - 1 - 1 - 1 - 1 - 1	
Interior (Cellings and walls, front, back, door, floor)	
Clean. No known presence of spills or other	
potential hazardous materials. All concrete	
construction – no known risk of asbestos.	
Exterior (Roof and sides, front, back, door)	
No known issues.	
IGLOO A 905	
Interior (Ceilings and walls, front, back, door, floor)	
Clean. No known presence of spills or other	
potential hazardous materials. All concrete	
construction – no known risk of asbestos.	
Exterior (Roof and sides, front, back, door)	
No known issues.	
IGLOO A 906	
Interior (Ceilings and walls, front, back, door, floor)	1
Clean. No known presence of spills or other	j
potential hazardous materials. All concrete	Ī
construction – no known risk of asbestos.	
Exterior (Roof and sides, front, back, door)	
No known issues.	
	į
IGLOO A 907	
Interior (Ceilings and walls, front, back, door, floor)	
Clean. No known presence of spills or other	
potential hazardous materials. All concrete	
construction – no known risk of asbestos.	
	ļ
Exterior (Roof and sides, front, back, door)	
No known issues	

IGLOO A 908	
Interior (Cellings and walls, front, back, door, floor)	
Clean. No known presence of spills or other	
potential hazardous materials. All concrete	
construction - no known risk of asbestos.	
Exterior (Roof and sides, front, back, door)	
No known issues.	
NO KIIOWII ISSUES.	
PRE LEASE ENVIRONMENTAL CONDITION	POST LEASE ENVIRONMENTAL CONDITION
And the second s	1 OUT LEADE ENVINOIMMENTAL COMPUTION
IGLOO A 909	
Interior (Cellings and walls, front, back, door, floor)	
Clean. No known presence of spills or other	
potential hazardous materials. All concrete	
construction – no known risk of asbestos.	
Exterior (Roof and sides, front, back, door)	
No known issues.	
IGLOO A 910	
Interior (Ceilings and walls, front, back, door, floor)	
Clean. No known presence of spills or other	
potential hazardous materials. All concrete	
construction - no known risk of asbestos.	•
Exterior (Roof and sides, front, back, door)	
No known issues.	
,,	
IGLOO A 911	
Interior (Ceilings and walls, front, back, door, floor)	
Clean. No known presence of spills or other	
potential hazardous materials. All concrete	
construction – no known risk of asbestos.	
countraction to distant the of goodson.	
Exterior (Roof and sides, front, back, door)	
No known issues.	
נאס עווטאאוו ופאמבטי	
IGLOO A 912	
Interior (Cellings and walls, front, back, door, floor)	
Clean. No known presence of spills or other	
potential hazardous materials. All concrete	
horetiriat tiavatanas titarei lais. Ali concrete	

construction – no known risk of asbestos.	
Exterior (Roof and sides, front, back, door)	
No known issues.	
NO KIIOWII ISSUES.	
IGLOO A 914	
Interior (Ceilings and walls, front, back, door, floor)	
Clean. No known presence of spills or other	
potential hazardous materials. All concrete	
construction – no known risk of asbestos.	
Exterior (Roof and sides, front, back, door)	
No known issues.	
CECTION II INTERIOR AND SUFFICION SHIPPOUR	TAL COMPLETION OF LEASED AND ADDRESS OF THE PROPERTY OF THE PR
SECTION II-INTERIOR AND EXTERIOR ENVIRONMENT	
PRE LEASE ENVIRONMENTAL CONDITION	POST LEASE ENVIRONMENTAL CONDITION
IGLOO A 916	
Interior (Ceilings and walls, front, back, door, floor)	
Clean. No known presence of spills or other	
potential hazardous materials. All concrete	
construction — no known risk of asbestos.	
Exterior (Roof and sides, front, back, door)	
No known issues.	
IGLOO A 917	
Interior (Ceilings and walls, front, back, door, floor) Clean. No known presence of spills or other	
potential hazardous materials. All concrete	
construction – no known risk of asbestos.	
Construction – no known risk of aspestos.	
Exterior (Roof and sides, front, back, door)	
No known issues.	
NO KITOWIT ISSUES.	
IGLOO A 918	
Interior (Cellings and walls, front, back, door, floor)	
Clean. No known presence of spills or other	
potential hazardous materials. All concrete	
construction - no known risk of asbestos.	
	ļ
Exterior (Roof and sides, front, back, door)	
No known issues.	

IGLOO A 919	and the state of t
Interior (Ceilings and walls, front, back, door, floor)	
Clean. No known presence of spills or other	
potential hazardous materials. All concrete	
construction – no known risk of asbestos.	
Exterior (Roof and sides, front, back, door)	
No known issues.	
IGLOO A 920	
Interior (Cellings and walls, front, back, door, floor)	
Clean. No known presence of spills or other	
potential hazardous materials. All concrete	
construction — no known risk of asbestos.	
Exterior (Roof and sides, front, back, door)	
No known issues.	
SECTION II-INTERIOR AND EXTERIOR ENVIRONME	NTAL CONDITION OF LEASED BUILDINGS

PRE LEASE ENVIRONMENTAL CONDITION	POST LEASE ENVIRONMENTAL CONDITION
IGLOO A 921	
Interior (Ceilings and walls, front, back, door, floor)	
Clean. No known presence of spills or other	
potential hazardous materials. All concrete	
construction – no known risk of asbestos.	
Exterior (Roof and sides, front, back, door)	
No known issues.	
IGLOO A 922	
Interior (Ceilings and walls, front, back, door, floor)	
Clean. No known presence of spills or other	
potential hazardous materials. All concrete	
construction - no known risk of asbestos.	
- 1 · 1	
Exterior (Roof and sides, front, back, door)	
No known issues.	
IGLOO A 947	
Interior (Cellings and walls, front, back, door, floor)	
Clean. No known presence of spills or other	
potential hazardous materials. All concrete	
potential head took materials rin constitute	

construction - no known risk of asbestos.	
Exterior made at the tour tout to the	
Exterior (Roof and sides, front, back, door) No known issues.	
NO KITOWIT ISSUES.	
IGLOO A 948	
Interior (Ceilings and walls, front, back, door, floor)	
Clean. No known presence of spills or other	
potential hazardous materials. All concrete	
construction – no known risk of asbestos.	
Exterior (Roof and sides, front, back, door)	
No known issues.	
IGLOO A 949	
Interior (Ceilings and walls, front, back, door, floor)	
Clean. No known presence of spills or other	
potential hazardous materials. All concrete	
construction – no known risk of asbestos.	
Exterior (Roof and sides, front, back, door)	
No known issues.	

ADDITIONAL COMMENTS:

JOINT SURVEY AND INSPECTION OF PHYSICAL CONDITION OF GOVERNMENT LEASED PROPERTY

UMATILLA CHEMICAL DEPOT

Lease No: DACA67-1-20-40

SECTION I PROPERTY DATA AND PHYSICAL CONDITION AGREEMENT

Date of Survey: Originally Surveyed 10 November 2015. Site Surveyed 25 November 2019, Igioos

were not entered during this survey.

Date of Lease Commencement: (Date signed by Lessor)

Date Possession Taken: Leased Land Area:

Total Leased Area: 5,530.64 Acres

Leased Area For Igloo Rentals: 417.43 Acres Leased Area For Irrigated Field Crop: 40.62 Acres

Leased Area For Solar Development Investigation: 1,604.33

Leased Building Area:

Igloo	Size (SF)	Igloo	Size (SF)		
A 914	2147	A 948	2147		
A 916	2147	A 950	2147		
A 917	2147	A 960	2147	Total	21,470
A 919	2147	A 979	2147		22,5
A 947	2147	A 980	2147		

DESCRIPTION OF THE EXTERIOR AND THE INTERIOR OF THE LEASED PROPERTY See Attached Sheets 2-7.

JOINT AGREEMENT ON THE PHYSICAL CONDITION OF THE PROPERTY

We, the undersigned, jointly made a survey and inspection of the physical condition of the property mentioned above. We agree that as of the date of the survey, the condition of the property is as described herein.

Name and Signature of the Lessee

G=250

Greg Smith Executive Director Columbia Development Authority Name, Title, and Signature of Lessor Representative

LANIGAN.MICHEL Digitally signed by E.M.1149287929

LANIGAN.MICHELE.M.1149287929 Date: 2019.11.25 12:40:23 -08'00'

Michele Lanigan **BRAC Environmental Coordinator Umatilla Chemical Depot**



SECTION II-PHYSICAL CONDITION OF LAND LEASED

(General condition-good, fair, poor,-with comments on visible surface vegetation, digging, damages, etc.)

	The same surface vegetation, digging, damages, etc.)	
PRE LEASE PHYSICAL CONDITION ENTIRE LEASE AREA 5530.64 ACRES	POST LEASE PHYSICAL CONDITION	4
ENTIRE LEASE AREA 3330.04 ACRES		
Good to Fair Condition. Majority of land is in shrub-		
steppe cover type with no land disturbance minus		1
the presence of roads and igloos. Significant		
portions of the area have had a die-off of sage		
brush. Land cover shows no significant erosion.		
		j
IGLOO LEASE AREA 417.43 ACRES]
Same as above		
IRRIGATED FIELD CROP AREA 40.62 ACRES		
20 of the 40 acres is part of a long term circle pivot		
irrigation operation mistaken operated outside of		
boundary fence but within Army ownership. Cover		
type is currently grass/hay. The remainder of the 40		
acres is in shrub-steppe cover type. Both areas in		
good to fair condition.		
SOLAR DEVELOPMENT INVESTIGATION 1604.33 AC		
SOUTH DEVELOT MENT INVESTIGATION 1004.05 AC		
Good condition. Shrub-steppe cover type that has		
had little disturbance in recent years.		
The most distalled in recent years.		
		l
		İ
DEMARKS In the second s		
REMARKS (Questioned or disputed items, repairs to be made, etc.)		ŀ
		I
	İ	1
		l
İ		j
		l
		ļ
		- [

SECTION II-INTERIOR AND EXTERIOR PHYSICAL CONDITION OF LEASED BUILDINGS (General condition-good, fair, poor,-with comments on damages, leaks, cracks, inoperability, etc)

	on damages, reaks, cracks, moperaphity, etc)
PRE LEASE PHYSICAL CONDITION	POST LEASE PHYSICAL CONDITION
IGLOO A 904 Interior (Cellings and walls, front, back, door, floor) 1940's all concrete construction. All structural components in good-fair condition with no indication of structural failure or fatigue.	
Exterior (Roof and sides, front, back, door) Same as above. Metal doors aging but continue to be operational. Soil cover over concrete roof undisturbed and established in native vegetation.	
IGLOO A 905	
Interior (Cellings and walls, front, back, door, floor) 1940's all concrete construction. All structural components in good-fair condition with no indication of structural failure or fatigue.	
Exterior (Roof and sides, front, back, door) Same as above. Metal doors aging but continue to be operational. Soil cover over concrete roof undisturbed and established in native vegetation.	
IGLOO A 906	
Interior (Cellings and walls, front, back, door, floor) 1940's all concrete construction. All structural components in good-fair condition with no indication of structural failure or	
fatigue.	
Exterior (Roof and sides, front, back, door) Same as above. Metal doors aging but continue to be operational. Soil cover over concrete roof undisturbed and established in native vegetation.	
IGLOO A 907	
Interior (Cellings and walls, front, back, door, floor) 1940's all concrete construction. All structural components in good-fair condition with no indication of structural failure or fatigue.	
Exterior (Roof and sides, front, back, door) Same as above. Metal doors aging but continue to be operational. Soil cover over concrete roof undisturbed and established in native vegetation.	
IGLOO A 908 Interior (Ceilings and walls, front, back, door, floor) 1940's all concrete construction. All structural components in good-fair condition with no indication of structural failure or fatigue.	
Exterior (Roof and sides, front, back, door) Same as above. Metal doors aging but continue to be operational. Soil cover over concrete roof undisturbed and established in native vegetation.	

SECTION II-INTERIOR AND EXTERIOR PHYSICAL CONDITION OF LEASED BUILDINGS

SECTION INTERIOR AND EXTERIOR I TITOICAL CONE	7
PRE LEASE PHYSICAL CONDITION	POST LEASE PHYSICAL CONDITION
IGLOO A 909 Interior (Cellings and walls, front, back, door, floor) 1940's all concrete construction. All structural components in good-fair condition with no indication of structural failure or fatigue.	
Exterior (Roof and sides, front, back, door) Same as above. Metal doors aging but continue to be operational. Soil cover over concrete roof undisturbed and established in native vegetation.	
IGLOO A 910 Interior (Ceilings and walls, front, back, door, floor) 1940's all concrete construction. All structural components in good-fair condition with no indication of structural failure or fatigue.	
Exterior (Roof and sides, front, back, door) Same as above. Metal doors aging but continue to be operational. Soil cover over concrete roof undisturbed and established in native vegetation.	
IGLOO A 911 Interior (Cellings and walls, front, back, door, floor) 1940's all concrete construction. All structural components in good-fair condition with no indication of structural failure or fatigue.	
Exterior (Roof and sides, front, back, door) Same as above. Metal doors aging but continue to be operational. Soil cover over concrete roof undisturbed and established in native vegetation.	
IGLOO A 912 Interior (Cellings and walls, front, back, door, floor) 1940's all concrete construction. All structural components in good-fair condition with no indication of structural failure or fatigue.	
Exterior (Roof and sides, front, back, door) Same as above. Metal doors aging but continue to be operational. Soil cover over concrete roof undisturbed and established in native vegetation.	
IGLOO A 914 Interior (cellings and walls, front, back, door, floor) 1940's all concrete construction. All structural components in good-fair condition with no indication of structural failure or fatigue.	
Exterior (Roof and sides, front, back, door) Same as above. Metal doors aging but continue to be operational. Soil cover over concrete roof undisturbed and established in native vegetation.	

SECTION II-INTERIOR AND EXTERIOR PHYSICAL CONDITION OF LEASED BUILDINGS

DDE LEACE DUVCICAL CONDITION	DOCT LEACE DUNGLOW COMPUTED
PRE LEASE PHYSICAL CONDITION IGLOO A 916	POST LEASE PHYSICAL CONDITION
Interior (Cellings and walls, front, back, door, floor) 1940's all concrete construction. All structural components in good-fair condition with no indication of structural failure or fatigue.	
and the same of th	
Exterior (Roof and sides, front, back, door) Same as above. Metal doors aging but continue to be operational. Soil cover over concrete roof undisturbed and established in native vegetation.	
IGLOO A 917	
Interior (Cellings and walls, front, back, door, floor) 1940's all concrete construction. All structural components in good-fair condition with no indication of structural failure or	
fatigue.	
Exterior (Roof and sides, front, back, door) Same as above. Metal doors aging but continue to be operational. Soil cover over concrete roof undisturbed and established in native vegetation.	
IGLOO A 918	
Interior (Ceilings and walls, front, back, door, floor) 1940's all concrete construction. All structural components in good-fair condition with no indication of structural failure or fatigue.	
Exterior (Roof and sides, front, back, door) Same as above. Metal doors aging but continue to be operational. Soil cover over concrete roof undisturbed and established in native vegetation.	
IGLOO A 919	
Interior (Cellings and walls, front, back, door, floor) 1940's all concrete construction. All structural components in good-fair condition with no indication of structural failure or fatigue.	
Exterior (Roof and sides, front, back, door) Same as above. Metal doors aging but continue to be operational. Soil cover over concrete roof undisturbed and established in native vegetation.	
IGLOO A 920	
Interior (Cellings and walls, front, back, door, floor) 1940's all concrete construction. All structural components in good-fair condition with no indication of structural failure or fatigue.	
Exterior (Roof and sides, front, back, door) Same as above. Metal doors aging but continue to be operational. Soil cover over concrete roof undisturbed and established in native vegetation.	

SECTION II-INTERIOR AND EXTERIOR PHYSICAL CONDITION OF LEASED BUILDINGS

SECTION II-INTERIOR AND EXTERIOR PHYSICAL CONL	NITION OF LEASED BUILDINGS
PRE LEASE PHYSICAL CONDITION	POST LEASE PHYSICAL CONDITION
IGLOO A 921	
Interior (Cellings and walls, front, back, door, floor)	
1940's all concrete construction. All structural components in good-fair condition with no indication of structural failure or	
fatigue.	
langua.	
Exterior (Roof and sides, front, back, door) Same as above. Metal	
doors aging but continue to be operational.	
Soil cover over concrete roof undisturbed and established in	
native vegetation.	
IGLOO A 922	
Interior (Ceilings and walls, front, back, door, floor)	
1940's all concrete construction. All structural components in good-fair condition with no indication of structural failure or	
fatigue.	
langue.	
Exterior (Roof and sides, front, back, door) Same as above. Metal	
doors aging but continue to be operational.	
Soil cover over concrete roof undisturbed and established in	
native vegetation.	
IGLOO A 947	
Interior (Cellings and walls, front, back, door, floor)	
1940's all concrete construction. All structural components in	
good-fair condition with no indication of structural failure or fatigue.	
intiguo.	
Exterior (Roof and sides, front, back, door) Same as above. Metal	
doors aging but continue to be operational.	
Soil cover over concrete roof undisturbed and established in	
native vegetation.	y
IGLOO A 948	
Interior (Ceilings and walls, front, back, door, floor)	
1940's all concrete construction. All structural components in good-fair condition with no indication of structural failure or	
fatigue.	
Exterior (Roof and sides, front, back, door) Same as above. Metal	
doors aging but continue to be operational.	
Soil cover over concrete roof undisturbed and established in	
native vegetation.	
IGLOO A 949	
Interior (Cailings and walls, front, back, door, floor) 1940's all concrete construction. All structural components in	
good-fair condition with no indication of structural failure or	
fatigue.	
	·
Exterior (Roof and sides, front, back, door) Same as above. Metal	
doors aging but continue to be operational.	
Soil cover over concrete roof undisturbed and established in native vegetation.	
mert of toloring the	

ADD	ADDITIONAL COMMENTS:					
High le	High level of condition consistency for each of the listed igloos. Inspection jointly conducted on 11/4/2014					
				,		
	•		7			
			ŕ			

Space above this line for Recorder's use.

Grantee

Oregon DEQ 475 NE Bellevue Drive Bend, OR 97701 Attention: David Anderson Eastern Region Cleanup Manager

Grantor

United States Army Engineer District, Seattle 4375 E. Marginal Way S. Seattle, Washington 98124 ATTN: CENWS-RE

EASEMENT AND EQUITABLE SERVITUDE

This grant of Easement and Equitable Servitude ("EES") is made on ______day of ______, 2022 between the United States of America, acting by and through the Director of Real Estate, Headquarters, U.S. Army Corps of Engineers ("Grantor"), and the State of Oregon ("Grantee"), acting by and through the Oregon Department of Environmental Quality ("DEQ").

RECITALS

A. Grantor is the owner of certain real property at the former Umatilla Chemical Depot (hereafter "UMCD"), located in Umatilla and Morrow Counties, Oregon, which is more particularly shown and described in **Exhibit A** as the areas outlined in blue and red dashed lines, attached hereto and made a part hereof, containing closed hazardous waste management units, a closed solid waste management unit, and sites addressed under the Comprehensive Environmental Response, Compensation, and Liability Act of 1980, 42 U.S.C. §§ 9601, *et seq.*, as amended (hereafter "CERCLA"). The UMCD is referenced under the name "Umatilla Army Depot Activity" in DEQ's Environmental Contamination Site Index (ECSI) #514 and in the files of DEQ's Solid and Hazardous Waste Program located at 400 E. Scenic Drive, Suite 307, The Dalles, Oregon, telephone number (541) 298-7255 and in files of DEQ's Cleanup Program located at 475 NE Bellevue Dr., Suite 110, Bend, Oregon, telephone number (541) 388-6146. Interested parties may contact one of these Eastern Region offices of DEQ to review a detailed description of the residual risks present at the Property as defined in Section 1, Definitions (hereinafter "the Property"), and found in the following documents:

- Record of Decision, Deactivation Furnace Operable Unit, December 1992.
- Record of Decision, Active Landfill Operable Unit, March 1993.
- Record of Decision, Umatilla Depot Activity Explosives Washout Lagoons Ground Water Operable Unit, June 1994.

- Record of Decision, Umatilla Chemical Depot, Site 39 (Quality Assurance Function Range), May 2005.
- Final Closure Verification Sampling Report, April 2017.
- Explanation of Significant Differences (ESD) Umatilla Chemical Depot Former Active Landfill, Site UMAD-0034, May 2020.
- Explanation of Significant Differences (ESD) Umatilla Chemical Depot Deactivation Furnace Operable Unit, Site UMAD-0047, May 2020.
- Memorandum for Administrative Record (MFR) Land Use Restrictions for Site UMAD-0039 (Quality Assurance Function Range) at the Umatilla Chemical Depot, Oregon, May 2021.
- B. The UMCD has an approved state hazardous waste permit under Oregon Revised Statutes Chapter 466, Permit (DEQ I.D. No. OR6 213 820 917) (hereafter "UMCD Permit") which contains a closure plan at Attachment 6 (hereafter "Closure Plan"). The United States Department of the Army (hereafter "Army") is the permittee under the UMCD Permit.
- C. Section 4.4 of the Closure Plan requires that UMCD achieve numeric closure performance standards for identified constituents of concern, consistent with the likely anticipated future land use. The current and reasonably likely anticipated future land use of the units within the closure plan, as identified by the Local Reuse Authority (LRA) in the U.S. Army Umatilla Chemical Depot Base Redevelopment Plan (UMADRA 2010), is industrial. A DEQ-approved enforceable mechanism is required to be put in place to maintain institutional controls at the following closed solid and hazardous waste management units: the J-Block Igloos, the Building 115 Area, the Building 203 Area, and the 277-acre UMCDF Demilitarization Facility (hereafter "UMCDF"), all of which are depicted and described in **Exhibit B**.
- D. Pursuant to Section 1.6.5 of the Closure Plan, upon successful completion of the decontamination activities, verification sampling of the equipment, structures, and soils remaining in place is required to verify that closure performance standards are met. On April 26, 2017, in accordance with Section 1.6.5 of the Closure Plan, the Army submitted a "Closure Verification Sampling Report" to DEQ which states that verification sampling was completed and all closure performance standards listed in the Closure Plan have been achieved for the solid and hazardous waste management units.
- E. On December 15, 2017, in accordance with Section 1.6.5 of the Closure Plan, and following completion of a public notice and comment period, permittee submitted a "Notice of Corrective Action Complete with Controls" via letter to DEQ stating that all activities necessary to meet the closure performance standards have been completed, provided institutional controls are implemented to maintain the industrial land use consistent with the closure performance standards and the anticipated future land use.

- F. The Property also includes the now closed Active Landfill (Site UMAD-0034), as depicted and described in **Exhibit C**. The 17.49-acre closed Active Landfill is a solid waste management unit that was investigated under CERCLA and closed in accordance with DEQ solid waste regulations. The 1993 Record of Decision determined that the landfill did not pose a risk to human health and the environment and, since the landfill was still receiving waste, it would be closed under DEQ regulations. The Record of Decision also stated that once the landfill closed, all activities that are detrimental to the landfill cap integrity are prohibited and that any exposure to potential contamination in the landfill shall not occur. The landfill was capped and closed in December 1997 in accordance with the DEQ solid waste permit. In August 2000, the permit was reissued as a solid waste disposal closure permit (Solid Waste Permit No. 320). After groundwater monitoring was completed as part of the closure of the landfill under the permit, DEQ terminated the permit in August, 2011.
- G. The Property includes areas within the following operable units that are all part of a CERCLA National Priority List (NPL) facility: the Quality Assurance (QA) Function Range (Site UMAD-0039; a component of the Miscellaneous Sites Operable Unit (OU)), depicted and described in **Exhibit D**, the Deactivation Furnace (Site UMAD-0047) OU depicted and described in **Exhibit E**, and the Explosives Washout Lagoons Groundwater (EWL-GW, Site UMAD-0024) OU, depicted and described in **Exhibit F**. The obligations of the Grantor under this EES run to the Property only and not to any other portion of the NPL facility.
- EPA and the Army issued Records of Decision (ROD) for the EWL-GW OU in H. July 1994, for the Deactivation Furnace OU in December 1992, and for the QA Function Range in May 2005. The remedial action selected for the 437.34-acre EWL-GW OU includes extraction of contaminated groundwater and treatment using on-site granular activated carbon (GAC) followed by re-infiltration of the treated groundwater, monitoring of groundwater to determine when cleanup levels have been attained, and institutional controls on the contaminated groundwater to prevent its use until cleanup levels are met. The remedial action selected for the Deactivation Furnace OU required excavation solidification/stabilization of lead in soils greater than 500 mg/kg and placement of treated soils into the on-site Active Landfill. The remedial action selected for the QA Function Range, includes Munitions and Explosives of Concern (MEC) clearance to a depth of 2 feet in the Test Pad Area and Rifle Ranges Areas and to 6 feet in the Test Pit Area, maintenance of signage and fencing after remedial action, and a deed notice informing land users that the property was used for testing of munitions.
- I. The Army has performed remedial action under CERCLA for the Deactivation Furnace OU and the QA Function Range. The Deactivation Furnace OU remedial action began in October 1993 and was completed in September 2001. Land use controls to prohibit residential use are necessary to prevent childhood exposure to lead in soils that may present an unacceptable risk. The QA Function Range Munitions and Explosives of Concern (MEC) clearance remedial action began in October 2008 and was completed in August 2009. In accordance with the selected remedy, it is necessary to implement institutional controls for the QA Function Range to inform land users that the property was used for the testing of munitions, and to maintain signage and fencing.

- J. Further, the Army continues to remediate groundwater contamination at the EWL-GW OU, at the location shown and described in **Exhibit F**. The groundwater remedy has been shown to be operating properly and successfully and implementation of institutional controls is necessary to prevent use of contaminated groundwater until cleanup levels are met.
- K. Based on the facts recited above, and after review of the above-referenced documents and public comments, the Regional Administrator of DEQ has determined, in accordance with ORS Chapters 465 and 466, that an enforceable Easement and Equitable Servitude is appropriate and necessary to ensure land use restrictions needed to protect human health and the environment are implemented, and has further determined that such an action satisfies the requirements for an approved enforceable mechanism to maintain the land use restrictions.
- L. The provisions of this EES are intended to protect human health and the environment and to meet the substantive land use restrictions set forth in the RODs and in the UMCD Permit.

1. **DEFINITIONS**

- 1.1 "Army" means the United States Department of the Army.
- 1.2 "DEQ" means the Oregon Department of Environmental Quality, and its employees, agents, and authorized representatives. "DEQ" also means any successor or assign of DEQ under the laws of Oregon, including but not limited to any entity or instrumentality of the State of Oregon authorized to perform any of the functions or to exercise any of the powers currently performed or exercised by DEQ.
- 1.3 "EPA" means the United States Environmental Protection Agency, and its employees, agents, and authorized representatives. "EPA" also means any successor or assign of EPA under the laws of the United States, including but not limited to any entity or instrumentality of the United States authorized to perform any of the functions or to exercise any of the powers currently performed or exercised by EPA.
- 1.4 "Owner" means any person or entity, who at any time after the recording date of this EES owns, occupies, or acquires any right, title, or interest in or to any portion of the Property or a vendee's interest of record to any portion of the Property, including any successor, heir, assign or holder of title or a vendee's interest of record to any portion of the Property, but excluding any entity or person who holds such interest solely for the security for the payment of an obligation and does not possess or control use of the Property.
- 1.5 "Property" means those hazardous and solid waste management units located on Grantor's property that were regulated under the UMCD Permit and closed pursuant to the Closure Plan provided as Attachment 6 to that permit as shown and more fully described in $\underline{\textbf{Exhibit B}}$ hereto, the closed Active Landfill as shown and more fully described in $\underline{\textbf{Exhibit C}}$ and the CERCLA sites shown and more fully described in $\underline{\textbf{Exhibits D}}$ through $\underline{\textbf{F}}$ hereto.

1.6 "Remedial Action" has the meaning set forth in Section 101(24) of CERCLA, 42 U.S.C. § 9601(24).

2. GENERAL DECLARATION

- 2.1 Grantor, in order to discharge in part its obligations under the UMCD Permit grants to the Grantee the perpetual easement for access described in Section 4 of this instrument and the equitable servitude described Section 3 of this instrument in, on, and over the Property and, in so doing, declares that the Property is now subject to and must in the future be conveyed, transferred, leased, encumbered, occupied, built upon, or otherwise used or improved, in whole or in part, subject to this EES.
- 2.2 Each condition and restriction set forth in this EES touches and concerns the Property and the equitable servitude granted in Section 3 and easement granted in Section 4, below, run with the land for all purposes, are binding upon all current and future Owners of the Property as set forth in this EES, and inure to the benefit of the Grantee.

3. EQUITABLE SERVITUDE

(REQUIRED ACTIONS AND RESTRICTIONS ON USE)

- 3.1 **Land Use Restrictions.** The following operations and uses are prohibited on the Property:
 - a. **Residential and Agricultural Use Restriction.** The areas known as the J-Block Igloos, the Building 115 Area, the Building 203 Area, and the UMCDF, as shown and described in **Exhibit B**, the Closed Active Landfill OU, as shown and described in **Exhibit C** (see also Paragraph 3.1(d)), the EWL-GW OU, as shown and described in **Exhibit F**, and the Deactivation Furnace OU, as shown and described in **Exhibit E** shall not be used for the following purposes:
 - 1. Residential use of any type;
 - 2. Agricultural use of any type;
 - 3. Child care facilities and recreational uses where children may be present, including playgrounds; and nursing home or assisted living facilities; and
 - 4. Educational facilities for children/young adults in grades K through 12.

b. Groundwater Restriction.

1. The groundwater underlying the EWL Groundwater Pump and Treat Area, as shown and described in **Exhibit F**, contains 2,4,6-Trinitrotoluene (TNT) and Hexahydro-1,3,5-trinitro-1,3,5,-triazine

(RDX), and is subject to a pump and treat remedy for removal of these hazardous substances; and

2. The groundwater underlying the closed Active Landfill OU, as shown and described in **Exhibit C**, contains nitrates and selenium.

Accordingly, neither withdrawal of groundwater nor any activity that may interfere with the groundwater remedy, is allowed within the EWL Groundwater Pump and Treat Area or the closed Active Landfill OU shown and described in **Exhibit F** and **Exhibit C**, respectively, without prior written approval of the Army, EPA, and DEQ. For the purpose of this restriction, "groundwater" shall have the same meaning as "ground water" in section 101(12) of CERCLA, 42 U.S.C. § 9601(12).

- c. The QA Function Range Land Use Notice and Restrictions. The QA Function Range is comprised of two parcels of contiguous property, as shown in **Exhibit D**. One of which is 259 acres which has land use restrictions and the other 376.68 acres which does not have land use restrictions, but a notice regarding its location to the 259 acre parcel. The Army tested munitions within the 259-acre parcel from the 1940s to the mid-1970s, and during a remedial action performed in 2008 and 2009 the Army removed MEC from this parcel. The removal of MEC ranged from depths of 2 to 6 feet below ground surface. As a result, only the following uses are appropriate for the 259-acre parcel of QA Function Range:
 - 1. Agricultural use; and incidental residential, which includes a farm house, and barn and utility buildings
 - 2. Limited recreational use (e.g., hiking and hunting)

The 259 acres of QA Function Range, as shown and described in **Exhibit D**, shall not be used for residential use other than the current residential use incidental to agricultural use (any improvements of current use will require approval).

Notice is hereby given to Owner of the 376.68-acre parcel of QA Function Range, as shown and described in **Exhibit D** that this parcel is not suspected of containing MEC but is adjacent to an area that was used for munitions testing. Prior to any tenancy, occupation or use of QA Function Range, Owner shall also inform the lessee, tenant, occupant or user of this notice. If Owner should become aware of any item that is suspected MEC on QA Function Range or anywhere else on the Property, Owner shall immediately stop any intrusive or ground-disturbing work in the area or in any adjacent areas and shall not attempt to disturb, remove or destroy the suspected MEC, but shall immediately notify the Umatilla County Sheriff at telephone number (541) 966-3600 so that appropriate explosive ordnance disposal personnel can be dispatched to address such suspected MEC as may be required under applicable law and regulations. Owner shall further inform

each lessee, tenant, occupant or user of QA Function Range to immediately bring such suspected MEC to the attention of Owner.

- d. Closed Active Landfill OU Use Restrictions. The Closed Active Landfill OU is a closed non-hazardous waste landfill. In addition to the uses prohibited by Paragraph 3.1.a of this Section 3, excavation activities of any kind (i.e., digging, drilling, or any other excavation or disturbance of the land surface or subsurface) or other activities are prohibited in the area of the Closed Active Landfill OU, as shown and described in **Exhibit C**.
- 3.2. **Use of the Property:** Owner may not occupy or allow other parties to occupy the Property unless the controls listed in this Section 3 are maintained.
- 3.3 **Property Inspections**: The Army is responsible for conducting annual Property inspections and in doing so will use the checklist in $\underline{Exhibit\ G}$ as a guideline. Periodic repairs or upgrades (e.g., damage to fences, warning signs, landfill cap maintenance) are categorized as routine maintenance and reporting a land use control failure or such routine maintenance is required and will be documented on the checklist. The subsequent Owner shall assume these inspection responsibilities following transfer of the Property. However, Army will remain responsible for conducting CERCLA 5 Year Reviews ($\S120(c)$) for UMCD, including the Property, which will include verification that the requirements of this EES remain in place.

4. EASEMENT (RIGHT OF ENTRY)

- 4.1. During reasonable hours, and subject to reasonable security requirements imposed by Owner, DEQ may enter upon and inspect any portion of the Property to determine whether the requirements of this EES have been or are being complied with.
- 4.2. Except when necessary to address an imminent threat to human health or the environment, DEQ will use its best efforts to notify Owner 48 hours before exercise of this easement, unless DEQ determines less notice is needed to effectively determine whether the requirements of this EES have been or are being complied with. DEQ may enter upon the Property at any time to abate, mitigate, or cure at the expense of Owner the violation of any condition or restriction contained in this EES, provided written notice of the violation is given to Owner describing what is necessary to correct the violation and Owner fails to cure the violation within the time specified in such notice, which shall be reasonable under the circumstances. Any such entry upon the Property by DEQ to evaluate compliance or to abate, mitigate, or cure a violation may not be deemed a trespass, and DEQ shall not be subject to liability to Owner of the Property for such entry and any action taken to abate, mitigate, or cure a violation.

5. BENEFICIARY RIGHTS OF THE UNITED STATES

5.1. Grantor shall have the right, but shall not be obligated, to monitor and to enforce, by all means available in law or equity, the terms of this EES.

5.2. The Grantor's rights provided in this Section 5 are in addition to, and not in derogation of, all rights of DEQ to enforce the terms of this EES. Nothing in this Section 5 shall be construed to create, either expressly or by implication, the relationship of agency between the Grantor and DEQ and neither the U.S. nor DEQ is authorized by this Section 5 to represent or act on behalf of the other in the enforcement of rights granted under this EES.

6. RELEASE OF RESTRICTIONS

- 6.1. The modification or release of any or all of the easement, equitable servitudes, or real covenants set forth herein shall require the consent of DEQ, EPA and the Army. Owner may request release of any or all of the easement, equitable servitudes, or real covenants contained in this EES by submitting such request to the DEQ and the Army in writing with evidence that the easement, equitable servitudes, or real covenants are no longer necessary to protect human health and the environment. The decision to release any or all of the easement, equitable servitudes, or real covenants in this EES shall be within the discretion of DEQ, the Army and EPA, and will require the approval of DEQ, the Army and EPA unless DEQ, the Army and EPA agree otherwise in writing.
- 6.2. Upon a determination pursuant to Subsection 6.1, DEQ will, as appropriate, execute and deliver to Owner a release of the specific easement, equitable servitudes, or real covenants, or a release of this EES in its entirety.

7. GENERAL PROVISIONS AND REAL COVENANTS

7.1. **Notice of Transfer/Change of Use.** Owner must notify DEQ and the Army within 10 days after the effective date of any lease, sale, assignment, transfer, conveyance, grant, gift, or other alienation or encumbrance, in whole or in part, of Owner's interest in or right to occupy the Property. Such notice must include the full name and address of the Party to whom Owner has leased or transferred an interest or right of occupancy. In addition, Owner must notify DEQ and the Army a minimum of 30 days before the effective date of any significant change in use of the Property that is inconsistent with exposure assumptions in the Closure Plan or CERCLA RODs (listed in Paragraph A of Recitals); that may disrupt the effectiveness of the implemented remedies; and any activity that may alter or negate the need for the respective institutional control. Such notice must include complete details of any planned development activities or change in use. Notwithstanding the foregoing, Owner may not commence any development inconsistent with the land use restrictions in Section 3 without prior written approval from DEQ and the Army or removal of the easement, equitable servitudes, or real covenants as provided in Subsection 6.1.

Notices under this EES shall be sent to:

Oregon DEQ

Attention: David Anderson Eastern Region Cleanup Program Manager 475 NE Bellevue Drive, Suite 110 Bend, OR 97701

Department of the Army

ATTN: DAIN-ISE 600 Army Pentagon Washington, DC 20310-0600

and

U.S. Army Corps of Engineers, Seattle District

ATTN: CENWS-PMM 4375 E. Marginal Way S Seattle, WA 98134

- 7.2. **Zoning Changes.** Owner must notify DEQ and the Army no less than 30 days before Owner's petitioning for or filing of any document initiating a rezoning of the Property or any portion thereof.
- 7.3. **Notification of Nonconformance**. Owner shall immediately notify DEQ and the Army of any condition or occurrence at the Property that does not conform with provisions of this EES. Notification provided to DEQ must include sufficient detail to allow DEQ to determine compliance with the EES requirements.
- 7.4. **Reference in Deeds.** A reference to this EES and any modifications of this EES pursuant to Section 6, above, including its location in the public records, must be recited in any deed or other instrument leasing, transferring, or conveying the Property or any portion of the Property. The easement, equitable servitudes, and real covenants contained in this EES run with the land so burdened until such time as they are extinguished in a written instrument duly executed by DEQ and recorded in the deed records of the county or counties in which the Property, or portion thereof, is located, certifying that the condition or restriction is no longer required to protect human health or the environment.
- 7.5. **Acceptance by Owners**. Upon the recording of this EES, each Owner is conclusively deemed to have consented and agreed to the easement, equitable servitudes, and real covenants contained in this EES, whether or not any reference to this EES is contained in an instrument by which such Owner occupies or acquires an interest in the Property.
- 7.6. **Enforcement.** Upon any violation of any easement, equitable servitude, or real covenant contained in this EES, the Grantee and Grantor, in addition to the remedies described in Sections 4 and 5, may enforce this EES through any available means, seeking any available legal or equitable remedies. For the Grantee, such means may include civil penalties as set forth in ORS 465.900. This EES may be enforced through a civil action for injunctive or other equitable relief for any violation of any term or condition of this EES, including the land use restrictions in Subsections 3.1 and 3.2 and the denial of the right of entry under Subsection 4. Such an action may be brought by:
 - a. DEO; or
 - b. the Grantor.

8. LIST OF EXHIBITS

Exhibit A: UMCD Maps showing Property subject to this EES

Exhibit B: Legal Description and Survey of Closed RCRA Solid and Hazardous Waste

Management Units

Exhibit C: Legal Description and Survey of Site UMAD-0034, the Closed Active Landfill Operable Unit

Exhibit D: Legal Description and Survey of Site UMAD-0039, the Quality Assurance Function Range Operable Unit

Exhibit E: Legal Description and Survey of Site UMAD-0047, the Deactivation Furnace Operable Unit

Exhibit F: Legal Description and Survey of Site UMAD-0024, the Explosives Washout Lagoon Groundwater Operable Unit

Exhibit G: Land Use Control Inspection Checklist

[Signature Pages to Follow]

IN WITNESS WHEREOF Grantor and Grantee have executed this Easement and Equitable Servitude as of the date and year first set forth above.

BY SIGNATURE BELOW, THE STATE OF OREGON APPROVES AND ACCEPTS THIS CONVEYANCE PURSUANT TO ORS 93.808.

GRANTOR: United States of America

By: Paula S. Jhustn- Interim Director of Real Estate	Mux Date: July 12, 2022
Interim Director of Real Estate	
Headquarters, U.S. Army Co	orps of Engineers

DISTRICT OF COLUMBIA) ss.	
The few acine instrument in	columniated before me this 12th day of
The foregoing instrument is	acknowledged before me this 12th day of the United States of
America in her canacity as Director of Rea	Il Estate, Headquarters, U.S. Army Corps of
Fremeers	1 Estate, Headquarters, C.S. Filmy Corps of
O III	$\nabla \Delta = \Delta \Delta = 0$
10	Theodor Les Petters
4 16	NOTARY PUBLIC
	NOTARY PUBLIC My commission expires: 2 2 2 2 2 2 2 2 2 2 2 2 2 2 2 2 2 2 2
Sallying	
	g by and through the Oregon Department of
Environmental Quality	
	11/2-1
By:	Date: 4/5/2022 ncy Response, and Hydrogeology Programs Manager,
David Anderson, Cleanup, Emerger	icy Response, and Hydrogeology Programs Manager,
Eastern Region	
CTATE OF ORECON	OFFICIAL STAMP NANCY K SWOFFORD
STATE OF OREGON) ss.	NOTARY PUBLIC - OREGON
County of <u>Deschutes</u>) ss.	COMMISSION NO. 982923
County of Seseric CCS	MY COMMISSION EXPIRES JANUARY 07, 2023
The foregoing instrument is	acknowledged before me this 5th day of
Ancil 2022, by Nancy	K. Swofford [Name] of the Oregon
Department of Environmental Quality, on i	ts behalf.

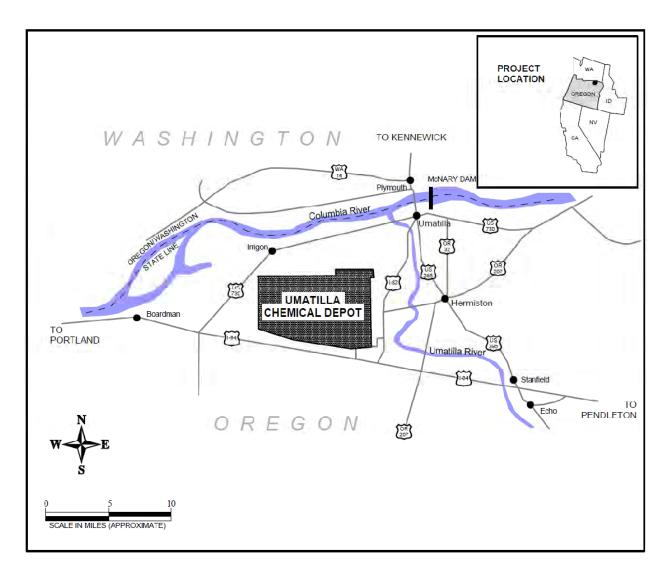
Easement and Equitable Servitudes United States Army LEGAL28646727 1

Page 11 of 11

My commission expires: Jan. 7, 2023

EXHIBIT A

UMCD Maps Showing Property Subject to this EES



UMATILLA CHEMICAL DEPOT, VICINITY MAP.

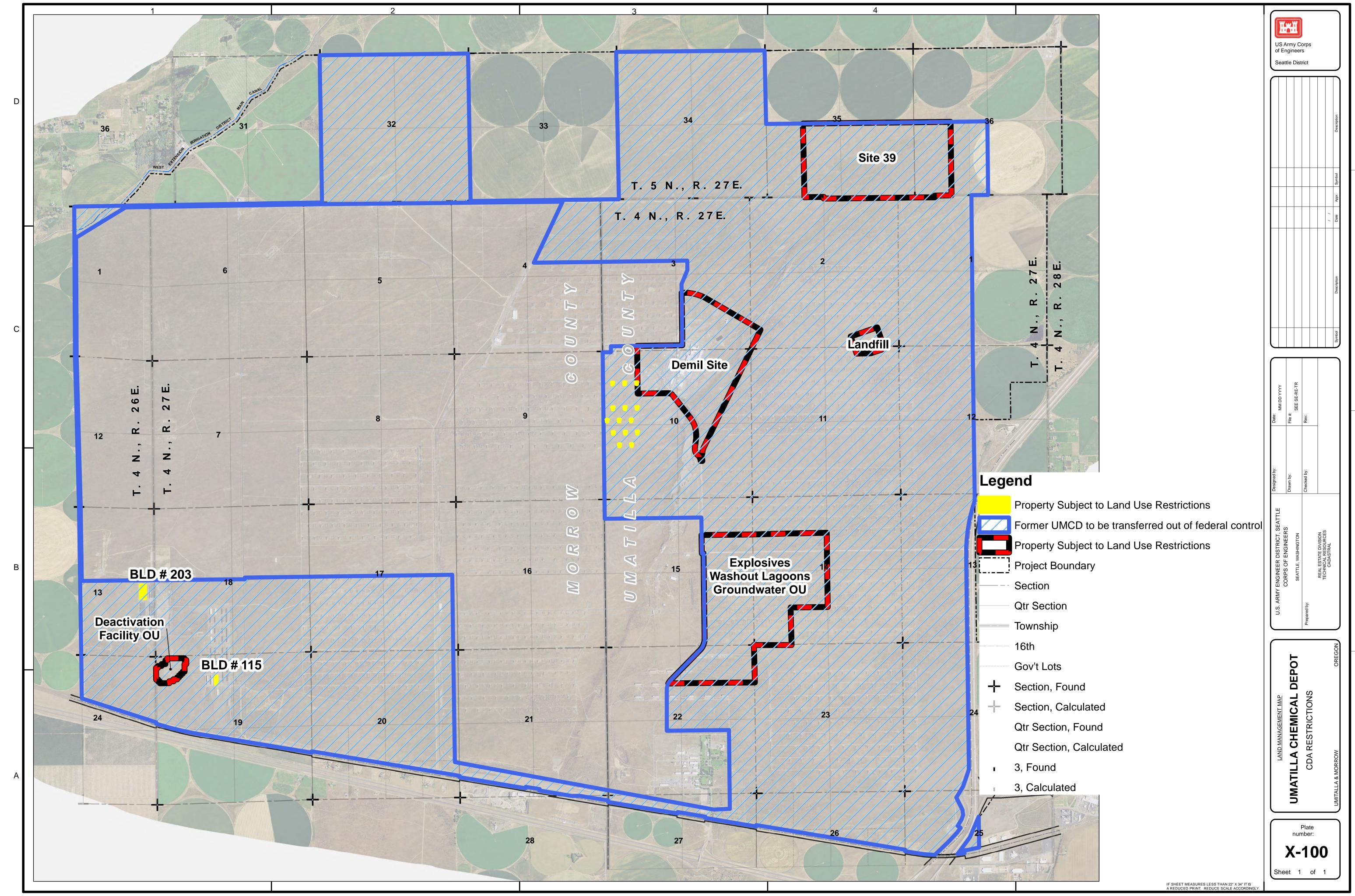


EXHIBIT B

Legal Description and Survey of Closed RCRA Hazardous Waste Management Units

Building 115 Building 203
J-Block Igloos:
1735
1736
1750
1751
1752
1765
1766
1767
1780
1781
1782
1808
1809
1810
UMCDF

LEGAL DESCRIPTION

A building situated on Tract 16 in Section 19, Township 4 North, Range 27 East, Willamette Meridian, Morrow County, Oregon described as follows:

COMMENCING at Camp Rees Monument No. 6 as delineated on Camp Rees License Boundary Survey, recorded 27 Aug 2014 in Umatilla County, thence south 51°47'57" east, a distance of 6,002.90 feet, more or less, to the southwest corner of said building and the **POINT OF BEGINNING**;

Thence north 89°25'32" east, a distance of 60.00 feet;

Thence north 00°34'28" west, a distance of 302.00 feet;

Thence south 89°25'32" west, a distance of 60.00 feet;

Thence south 00°34'28" east, a distance of 302.00 feet to the **POINT OF BEGINNING**.

Containing 18,120.00 square feet, more or less.


This Legal Description is not based on an actual survey

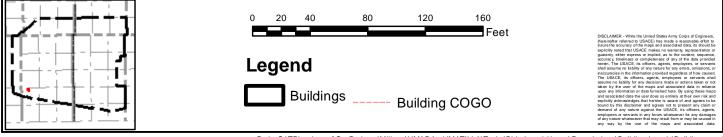
By: JEF 28 May 2015 Mod: RAA 10 Dec 2019

Doc: Building No 115.docx



Umatilla Chemical Depot Building No. 115





LEGAL DESCRIPTION

A building situated on Tract 11 in Section 13, Township 4 North, Range 26 East, Willamette Meridian, Morrow County, Oregon described as follows:

COMMENCING at Camp Rees Monument No. 6 as delineated on Camp Rees License Boundary Survey, recorded 27 Aug 2014 in Umatilla County, thence south 72°29'32" east, a distance of 2,143.26 feet, more or less, to the southwest corner of said building and the **POINT OF BEGINNING**;

Thence north 89°07'15" east, a distance of 181.00 feet;

Thence north 00°52'45" west, a distance of 482.50 feet;

Thence south 89°07'15" west, a distance of 181.00 feet;

Thence south 00°52'45" east, a distance of 482.50 feet to the **POINT OF BEGINNING**.

Containing 87,332.50 square feet, more or less.

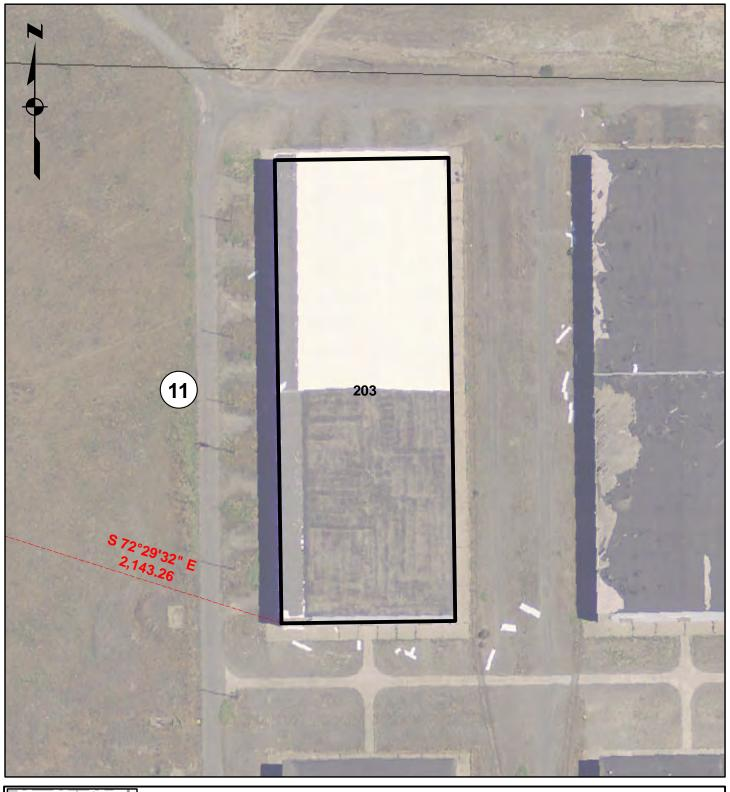
This Legal Description is not based on an actual survey

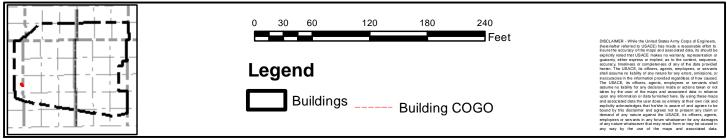
By: JEF 28 May 2015 Mod: RAA 10 Dec 2019

Doc: Building No 203.docx



Umatilla Chemical Depot Building No. 203





Igloo Number 1735 "J" Block

Ptn. of Tr. A 0.008 Ac.

LEGAL DESCRIPTION

A parcel of land and a building situated on Tract A, in Section 10, Township 4 North, Range 27 East, Willamette Meridian, Umatilla County, Oregon described as follows:

Parcel:

COMMENCING at Camp Rees Monument No. 24 as delineated on Camp Rees License Boundary Survey, recorded 27 Aug 2014 in Umatilla County, thence south 09°53'23" east, a distance of 3,325.02 feet, more or less, to point "A" and the **POINT OF BEGINNING**:

Thence north 00° east, a distance of 6.00 feet;

Thence north 90° west, a distance of 61.50 feet;

Thence south 00° west, a distance of 6.00 feet;

Thence north 90° east, a distance of 61.50 feet to the **POINT OF BEGINNING**.;

Containing 0.008 acres, more or less.

Building:

BEGINNING at point "A" as mentioned above;

Thence south 00° west, a distance of 3.75 feet;

Thence south 72°48'05" west, a distance of 10.991 feet;

Thence south 90° west, a distance of 2.00 feet;

Thence south 00° west, a distance of 75.167 feet;

Thence south 90° west, a distance of 36.50 feet;

Thence north 00° east, a distance of 75.167 feet;

Thence south 90° west, a distance of 2.00 feet;

Thence north 72°48'05" west, a distance of 10.991 feet;

Thence north 00° east, a distance of 3.75 feet;

Thence north 90° east, a distance of 61.50 feet to the **POINT OF BEGINNING**.

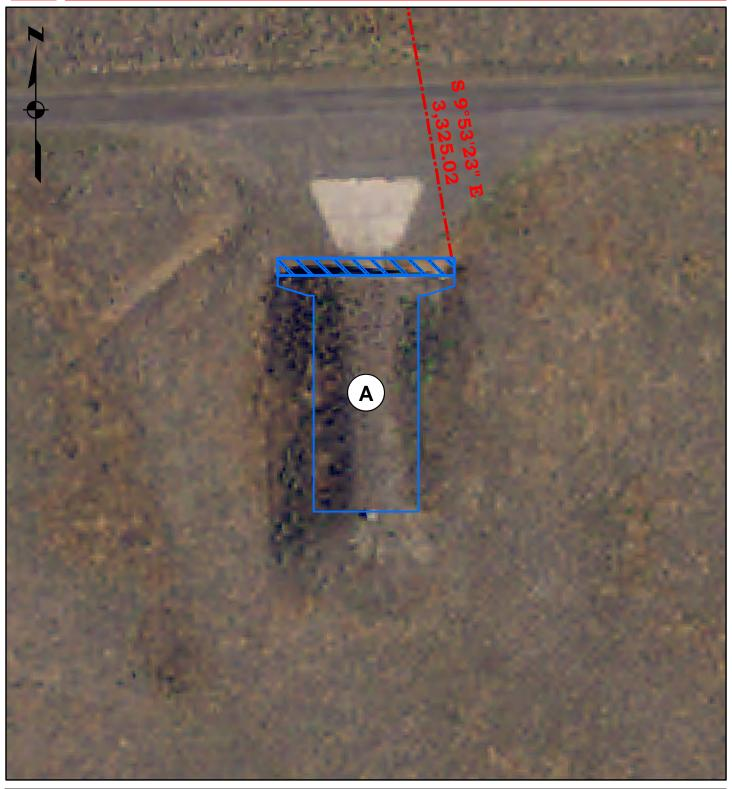
Containing 3,139.958 square feet, more or less.

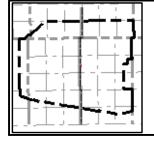
This Legal Description is not based on an actual survey and the presumption is that the northern most face of the building runs east to west.

By: JEF 17 Jun 2015 Mod: RAA 10 Dec 2019 Page 1 of 1

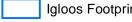
Doc: Igloo_1735.docx













Igloo Number 1736 "J" Block

Ptn. of Tr. A 0.008 Ac.

LEGAL DESCRIPTION

A parcel of land and a building situated on Tract A, in Section 10, Township 4 North, Range 27 East, Willamette Meridian, Umatilla County, Oregon described as follows:

Parcel:

COMMENCING at Camp Rees Monument No. 24 as delineated on Camp Rees License Boundary Survey, recorded 27 Aug 2014 in Umatilla County, thence south 17°03' east, a distance of 3,418.64 feet, more or less, to point "A" and the **POINT OF BEGINNING**:

Thence north 00° east, a distance of 6.00 feet;

Thence north 90° west, a distance of 61.50 feet;

Thence south 00° west, a distance of 6.00 feet;

Thence north 90° east, a distance of 61.50 feet to the **POINT OF BEGINNING**.;

Containing 0.008 acres, more or less.

Building:

BEGINNING at point "A" as mentioned above;

Thence south 00° west, a distance of 3.75 feet;

Thence south 72°48'05" west, a distance of 10.991 feet;

Thence south 90° west, a distance of 2.00 feet;

Thence south 00° west, a distance of 75.167 feet;

Thence south 90° west, a distance of 36.50 feet;

Thence north 00° east, a distance of 75.167 feet;

Thence south 90° west, a distance of 2.00 feet;

Thence north 72°48'05" west, a distance of 10.991 feet;

Thence north 00° east, a distance of 3.75 feet;

Thence north 90° east, a distance of 61.50 feet to the **POINT OF BEGINNING**.

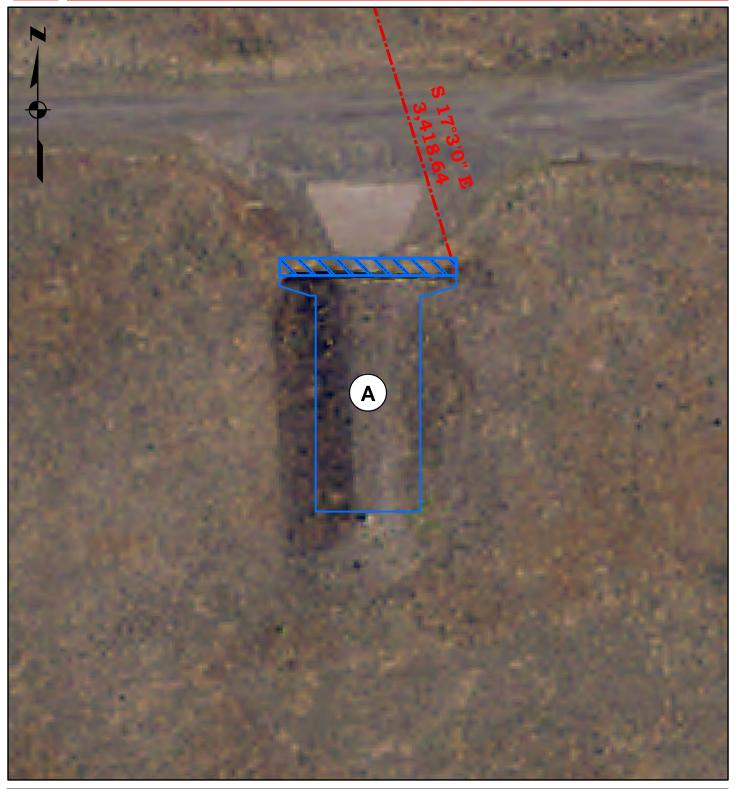
Containing 3,139.958 square feet, more or less.

This Legal Description is not based on an actual survey and the presumption is that the northern most face of the building runs east to west.

By: JEF 17 Jun 2015 Mod: RAA 10 Dec 2019 Page 1 of 1

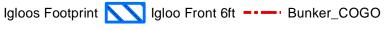
Doc: Igloo_1736.docx











Igloo Number 1750 "J" Block

Ptn. of Tr. A 0.008 Ac.

LEGAL DESCRIPTION

A parcel of land and a building situated on Tract A, in Section 10, Township 4 North, Range 27 East, Willamette Meridian, Umatilla County, Oregon described as follows:

Parcel:

COMMENCING at Camp Rees Monument No. 24 as delineated on Camp Rees License Boundary Survey, recorded 27 Aug 2014 in Umatilla County, thence south 07°03'29" east, a distance of 2,858.47 feet, more or less, to point "A" and the **POINT OF BEGINNING**:

Thence north 00° east, a distance of 6.00 feet;

Thence north 90° west, a distance of 61.50 feet;

Thence south 00° west, a distance of 6.00 feet;

Thence north 90° east, a distance of 61.50 feet to the **POINT OF BEGINNING**.;

Containing 0.008 acres, more or less.

Building:

BEGINNING at point "A" as mentioned above;

Thence south 00° west, a distance of 3.75 feet;

Thence south 72°48'05" west, a distance of 10.991 feet;

Thence south 90° west, a distance of 2.00 feet;

Thence south 00° west, a distance of 75.167 feet;

Thence south 90° west, a distance of 36.50 feet;

Thence north 00° east, a distance of 75.167 feet;

Thence south 90° west, a distance of 2.00 feet;

Thence north 72°48'05" west, a distance of 10.991 feet;

Thence north 00° east, a distance of 3.75 feet;

Thence north 90° east, a distance of 61.50 feet to the **POINT OF BEGINNING**.

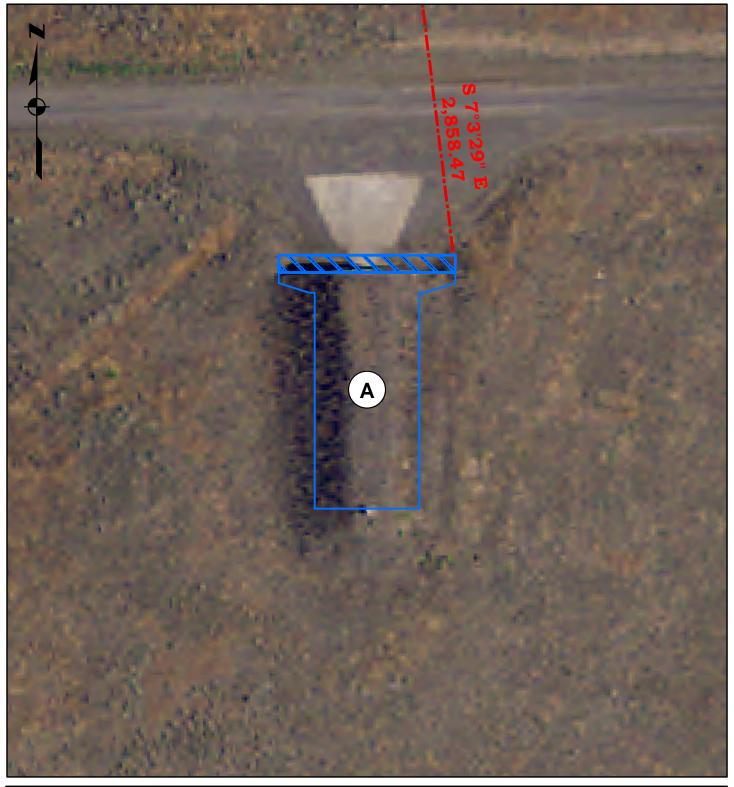
Containing 3,139.958 square feet, more or less.

This Legal Description is not based on an actual survey and the presumption is that the northern most face of the building runs east to west.

By: JEF 17 Jun 2015 Mod: RAA 10 Dec 2019 Page 1 of 1

Doc: Igloo_1750.docx











Igloo Number 1751 "J" Block

Ptn. of Tr. A 0.008 Ac.

LEGAL DESCRIPTION

A parcel of land and a building situated on Tract A, in Section 10, Township 4 North, Range 27 East, Willamette Meridian, Umatilla County, Oregon described as follows:

Parcel:

COMMENCING at Camp Rees Monument No. 24 as delineated on Camp Rees License Boundary Survey, recorded 27 Aug 2014 in Umatilla County, thence south 15°25'36" east, a distance of 2,935.56 feet, more or less, to point "A" and the **POINT OF BEGINNING**:

Thence north 00° east, a distance of 6.00 feet;

Thence north 90° west, a distance of 61.50 feet;

Thence south 00° west, a distance of 6.00 feet;

Thence north 90° east, a distance of 61.50 feet to the **POINT OF BEGINNING**.;

Containing 0.008 acres, more or less.

Building:

BEGINNING at point "A" as mentioned above;

Thence south 00° west, a distance of 3.75 feet;

Thence south 72°48'05" west, a distance of 10.991 feet;

Thence south 90° west, a distance of 2.00 feet;

Thence south 00° west, a distance of 75.167 feet;

Thence south 90° west, a distance of 36.50 feet;

Thence north 00° east, a distance of 75.167 feet;

Thence south 90° west, a distance of 2.00 feet;

Thence north 72°48'05" west, a distance of 10.991 feet;

Thence north 00° east, a distance of 3.75 feet;

Thence north 90° east, a distance of 61.50 feet to the **POINT OF BEGINNING**.

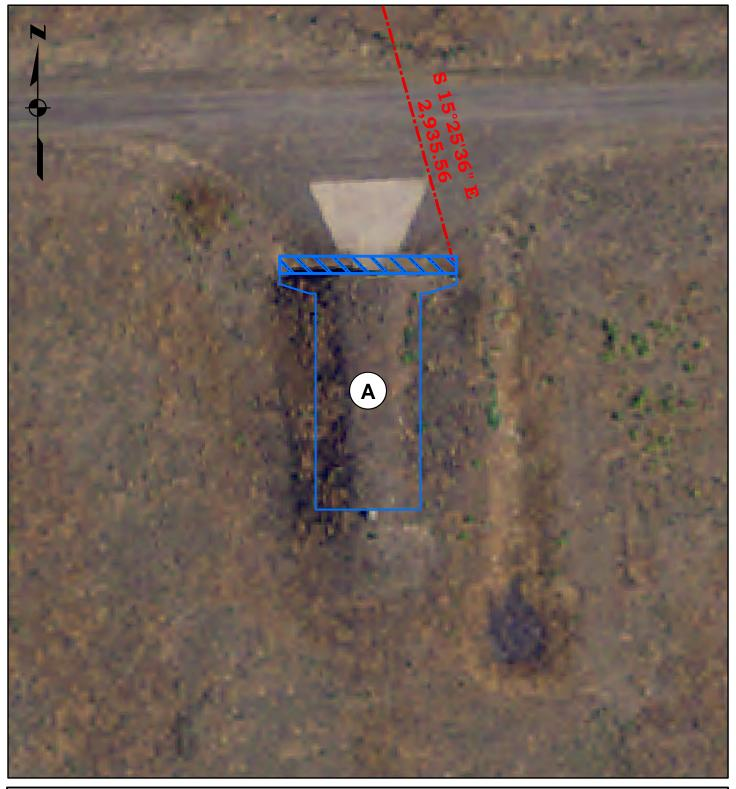
Containing 3,139.958 square feet, more or less.

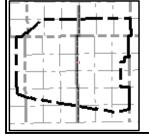
This Legal Description is not based on an actual survey and the presumption is that the northern most face of the building runs east to west.

By: JEF 17 Jun 2015 Mod: RAA 10 Dec 2019 Page 1 of 1

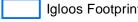
Doc: Igloo 1751.docx













Igloo Number 1752 "J" Block

Ptn. of Tr. A 0.008 Ac.

LEGAL DESCRIPTION

A parcel of land and a building situated on Tract A, in Section 10, Township 4 North, Range 27 East, Willamette Meridian, Umatilla County, Oregon described as follows:

Parcel:

COMMENCING at Camp Rees Monument No. 24 as delineated on Camp Rees License Boundary Survey, recorded 27 Aug 2014 in Umatilla County, thence south 23°11'25" east, a distance of 3,072.97 feet, more or less, to point "A" and the **POINT OF BEGINNING**:

Thence north 00° east, a distance of 6.00 feet;

Thence north 90° west, a distance of 61.50 feet;

Thence south 00° west, a distance of 6.00 feet;

Thence north 90° east, a distance of 61.50 feet to the **POINT OF BEGINNING**.;

Containing 0.008 acres, more or less.

Building:

BEGINNING at point "A" as mentioned above;

Thence south 00° west, a distance of 3.75 feet;

Thence south 72°48'05" west, a distance of 10.991 feet;

Thence south 90° west, a distance of 2.00 feet;

Thence south 00° west, a distance of 75.167 feet;

Thence south 90° west, a distance of 36.50 feet;

Thence north 00° east, a distance of 75.167 feet;

Thence south 90° west, a distance of 2.00 feet;

Thence north 72°48'05" west, a distance of 10.991 feet;

Thence north 00° east, a distance of 3.75 feet;

Thence north 90° east, a distance of 61.50 feet to the **POINT OF BEGINNING**.

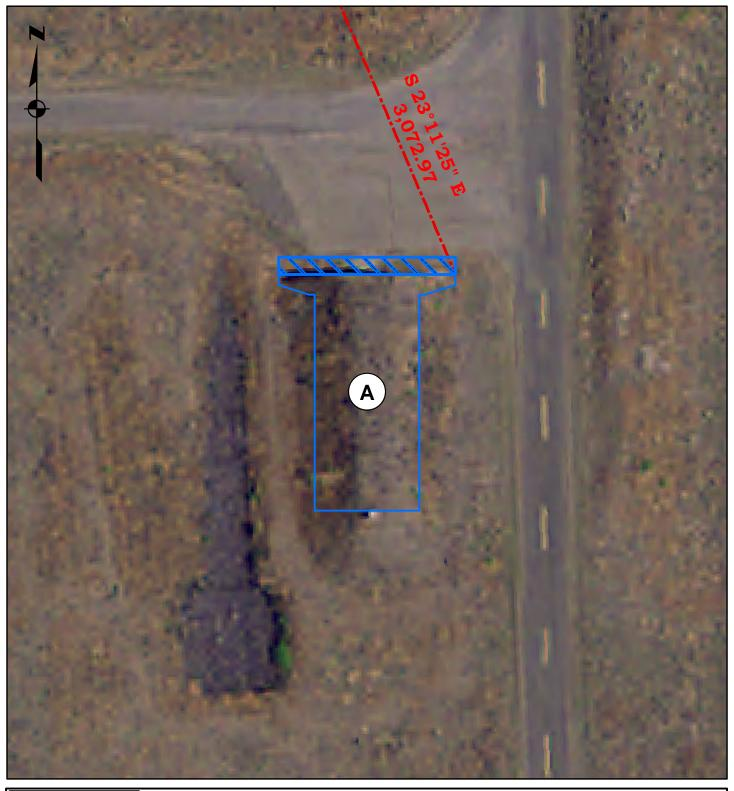
Containing 3,139.958 square feet, more or less.

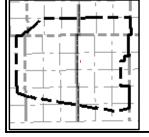
This Legal Description is not based on an actual survey and the presumption is that the northern most face of the building runs east to west.

By: JEF 17 Jun 2015 Mod: RAA 10 Dec 2019 Page 1 of 1

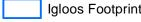
Doc: Igloo 1752.docx













Igloo Number 1765 "J" Block

Ptn. of Tr. A 0.008 Ac.

LEGAL DESCRIPTION

A parcel of land and a building situated on Tract A, in Section 10, Township 4 North, Range 27 East, Willamette Meridian, Umatilla County, Oregon described as follows:

Parcel:

COMMENCING at Camp Rees Monument No. 24 as delineated on Camp Rees License Boundary Survey, recorded 27 Aug 2014 in Umatilla County, thence south 03°05'41" east, a distance of 2,402.45 feet, more or less, to point "A" and the **POINT OF BEGINNING**:

Thence north 00° east, a distance of 6.00 feet;

Thence north 90° west, a distance of 61.50 feet;

Thence south 00° west, a distance of 6.00 feet;

Thence north 90° east, a distance of 61.50 feet to the **POINT OF BEGINNING**.;

Containing 0.008 acres, more or less.

Building:

BEGINNING at point "A" as mentioned above;

Thence south 00° west, a distance of 3.75 feet;

Thence south 72°48'05" west, a distance of 10.991 feet;

Thence south 90° west, a distance of 2.00 feet;

Thence south 00° west, a distance of 75.167 feet;

Thence south 90° west, a distance of 36.50 feet;

Thence north 00° east, a distance of 75.167 feet;

Thence south 90° west, a distance of 2.00 feet;

Thence north 72°48'05" west, a distance of 10.991 feet;

Thence north 00° east, a distance of 3.75 feet;

Thence north 90° east, a distance of 61.50 feet to the **POINT OF BEGINNING**.


Containing 3,139.958 square feet, more or less.


This Legal Description is not based on an actual survey and the presumption is that the northern most face of the building runs east to west.

By: JEF 17 Jun 2015 Mod: RAA 10 Dec 2019 Page 1 of 1

Doc: Igloo_1765.docx











Igloo Number 1766 "J" Block

Ptn. of Tr. A 0.008 Ac.

LEGAL DESCRIPTION

A parcel of land and a building situated on Tract A, in Section 10, Township 4 North, Range 27 East, Willamette Meridian, Umatilla County, Oregon described as follows:

Parcel:

COMMENCING at Camp Rees Monument No. 24 as delineated on Camp Rees License Boundary Survey, recorded 27 Aug 2014 in Umatilla County, thence south 13°09'53" east, a distance of 2,458.47 feet, more or less, to point "A" and the **POINT OF BEGINNING**:

Thence north 00° east, a distance of 6.00 feet;

Thence north 90° west, a distance of 61.50 feet;

Thence south 00° west, a distance of 6.00 feet;

Thence north 90° east, a distance of 61.50 feet to the **POINT OF BEGINNING**.;

Containing 0.008 acres, more or less.

Building:

BEGINNING at point "A" as mentioned above;

Thence south 00° west, a distance of 3.75 feet;

Thence south 72°48'05" west, a distance of 10.991 feet;

Thence south 90° west, a distance of 2.00 feet;

Thence south 00° west, a distance of 75.167 feet;

Thence south 90° west, a distance of 36.50 feet;

Thence north 00° east, a distance of 75.167 feet;

Thence south 90° west, a distance of 2.00 feet;

Thence north 72°48'05" west, a distance of 10.991 feet;

Thence north 00° east, a distance of 3.75 feet;

Thence north 90° east, a distance of 61.50 feet to the **POINT OF BEGINNING**.

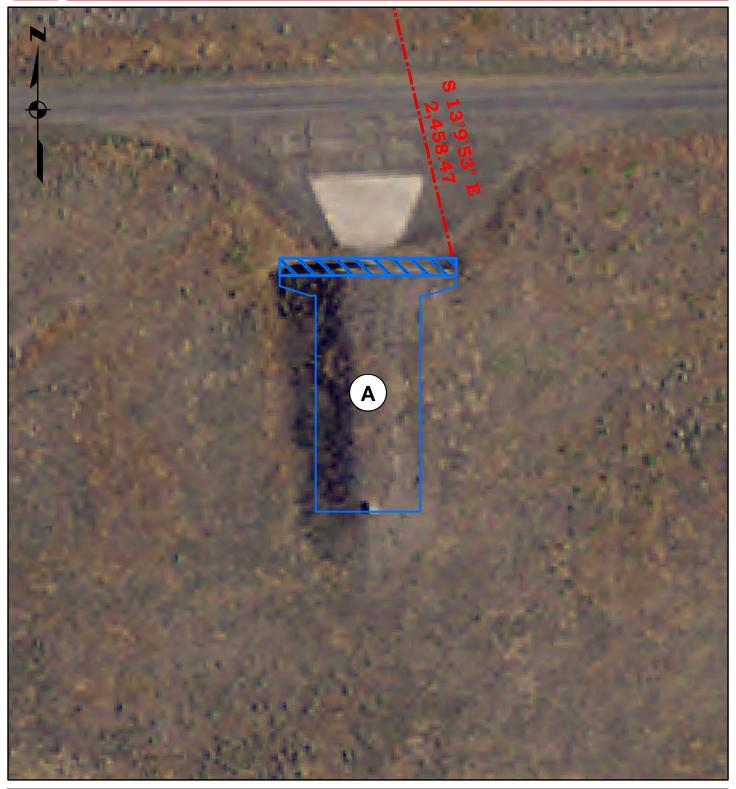
Containing 3,139.958 square feet, more or less.

This Legal Description is not based on an actual survey and the presumption is that the northern most face of the building runs east to west.

By: JEF 17 Jun 2015 Mod: RAA 10 Dec 2019 Page 1 of 1

Doc: Igloo_1766.docx











Igloo Number 1767 "J" Block

Ptn. of Tr. A 0.008 Ac.

LEGAL DESCRIPTION

A parcel of land and a building situated on Tract A, in Section 10, Township 4 North, Range 27 East, Willamette Meridian, Umatilla County, Oregon described as follows:

Parcel:

COMMENCING at Camp Rees Monument No. 24 as delineated on Camp Rees License Boundary Survey, recorded 27 Aug 2014 in Umatilla County, thence south 22°30'54" east, a distance of 2,584.88 feet, more or less, to point "A" and the **POINT OF BEGINNING**:

Thence north 00° east, a distance of 6.00 feet;

Thence north 90° west, a distance of 61.50 feet;

Thence south 00° west, a distance of 6.00 feet;

Thence north 90° east, a distance of 61.50 feet to the **POINT OF BEGINNING**.;

Containing 0.008 acres, more or less.

Building:

BEGINNING at point "A" as mentioned above;

Thence south 00° west, a distance of 3.75 feet;

Thence south 72°48'05" west, a distance of 10.991 feet;

Thence south 90° west, a distance of 2.00 feet;

Thence south 00° west, a distance of 75.167 feet;

Thence south 90° west, a distance of 36.50 feet;

Thence north 00° east, a distance of 75.167 feet;

Thence south 90° west, a distance of 2.00 feet;

Thence north 72°48'05" west, a distance of 10.991 feet;

Thence north 00° east, a distance of 3.75 feet;

Thence north 90° east, a distance of 61.50 feet to the **POINT OF BEGINNING**.

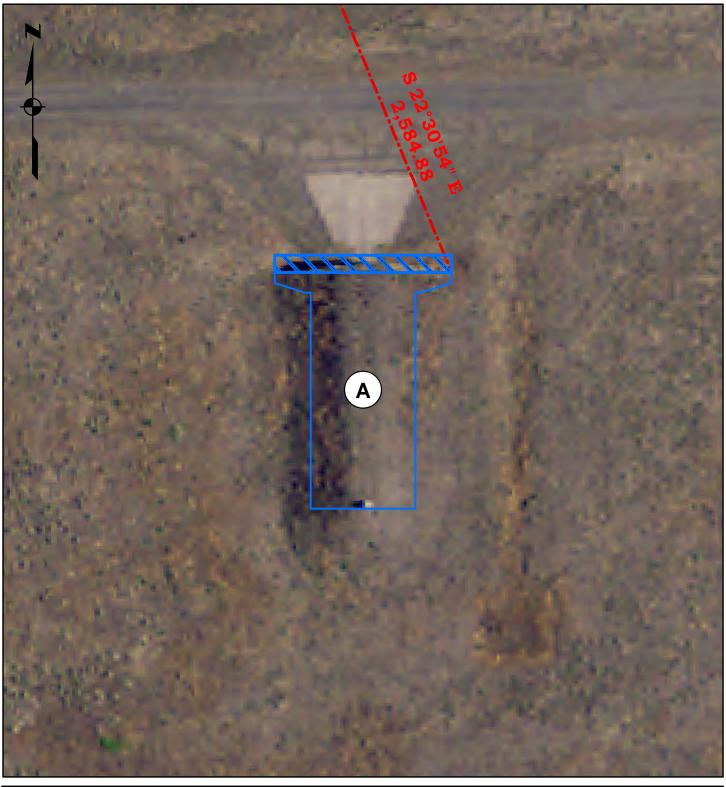
Containing 3,139.958 square feet, more or less.


This Legal Description is not based on an actual survey and the presumption is that the northern most face of the building runs east to west.

By: JEF 17 Jun 2015 Mod: RAA 10 Dec 2019 Page 1 of 1

Doc: Igloo_1767.docx







hearinate referred to USACE) has made a maximum effort to missive the accuracy of the maps and associated dark, it should be upplicitly noted that USACE makes no warranty, expensariation or sociations, and the second of second of second seco

Igloo Number 1780 "J" Block

Ptn. of Tr. A 0.008 Ac.

LEGAL DESCRIPTION

A parcel of land and a building situated on Tract A, in Section 10, Township 4 North, Range 27 East, Willamette Meridian, Umatilla County, Oregon described as follows:

Parcel:

COMMENCING at Camp Rees Monument No. 24 as delineated on Camp Rees License Boundary Survey, recorded 27 Aug 2014 in Umatilla County, thence south 09°50'48" east, a distance of 1,984.42 feet, more or less, to point "A" and the **POINT F BEGINNING**:

Thence north 00° east, a distance of 6.00 feet;

Thence north 90° west, a distance of 61.50 feet;

Thence south 00° west, a distance of 6.00 feet;

Thence north 90° east, a distance of 61.50 feet to the **POINT OF BEGINNING**.;

Containing 0.008 acres, more or less.

Building:

BEGINNING at point "A" as mentioned above;

Thence south 00° west, a distance of 3.75 feet;

Thence south 72°48'05" west, a distance of 10.991 feet;

Thence south 90° west, a distance of 2.00 feet;

Thence south 00° west, a distance of 75.167 feet;

Thence south 90° west, a distance of 36.50 feet;

Thence north 00° east, a distance of 75.167 feet;

Thence south 90° west, a distance of 2.00 feet;

Thence north 72°48'05" west, a distance of 10.991 feet;

Thence north 00° east, a distance of 3.75 feet;

Thence north 90° east, a distance of 61.50 feet to the **POINT OF BEGINNING**.

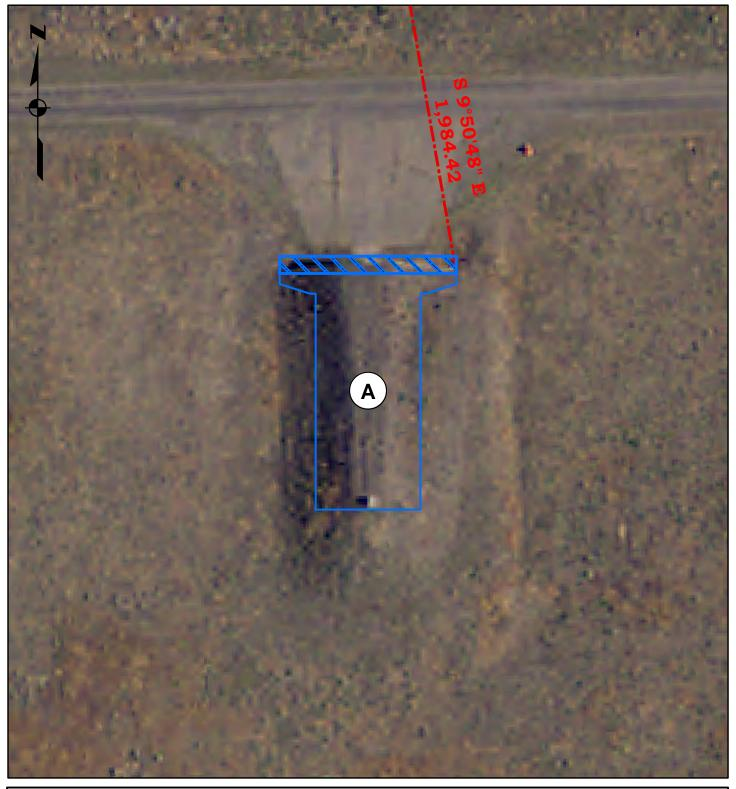
Containing 3,139.958 square feet, more or less.

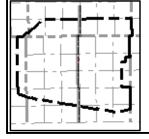
This Legal Description is not based on an actual survey and the presumption is that the northern most face of the building runs east to west.

By: JEF 17 Jun 2015 Mod: RAA 10 Dec 2019 Page 1 of 1

Doc: Igloo_1780.docx











Igloo Number 1781 "J" Block

Ptn. of Tr. A 0.008 Ac.

LEGAL DESCRIPTION

A parcel of land and a building situated on Tract A, in Section 10, Township 4 North, Range 27 East, Willamette Meridian, Umatilla County, Oregon described as follows:

Parcel:

COMMENCING at Camp Rees Monument No. 24 as delineated on Camp Rees License Boundary Survey, recorded 27 Aug 2014 in Umatilla County, thence south 21°31'32" east, a distance of 2,095.23 feet, more or less, to point "A" and the **POINT OF BEGINNING**:

Thence north 00° east, a distance of 6.00 feet;

Thence north 90° west, a distance of 61.50 feet;

Thence south 00° west, a distance of 6.00 feet;

Thence north 90° east, a distance of 61.50 feet to the **POINT OF BEGINNING**.;

Containing 0.008 acres, more or less.

Building:

BEGINNING at point "A" as mentioned above;

Thence south 00° west, a distance of 3.75 feet;

Thence south 72°48'05" west, a distance of 10.991 feet;

Thence south 90° west, a distance of 2.00 feet;

Thence south 00° west, a distance of 75.167 feet;

Thence south 90° west, a distance of 36.50 feet;

Thence north 00° east, a distance of 75.167 feet;

Thence south 90° west, a distance of 2.00 feet;

Thence north 72°48'05" west, a distance of 10.991 feet;

Thence north 00° east, a distance of 3.75 feet;

Thence north 90° east, a distance of 61.50 feet to the **POINT OF BEGINNING**.


Containing 3,139.958 square feet, more or less.

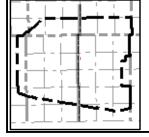
This Legal Description is not based on an actual survey and the presumption is that the northern most face of the building runs east to west.

By: JEF 17 Jun 2015 Mod: RAA 10 Dec 2019 Page 1 of 1

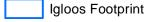
Doc: Igloo_1781.docx














Igloo Number 1782 "J" Block Ptn. of Tr. A 0.008 Ac.

LEGAL DESCRIPTION

A parcel of land and a building situated on Tract A, in Section 10, Township 4 North, Range 27 East, Willamette Meridian, Umatilla County, Oregon described as follows:

Parcel:

COMMENCING at Camp Rees Monument No. 24 as delineated on Camp Rees License Boundary Survey, recorded 27 Aug 2014 in Umatilla County, thence south 31°40'44" east, a distance of 2,282.92 feet, more or less, to point "A" and the **POINT OF BEGINNING**:

Thence north 00° east, a distance of 6.00 feet;

Thence north 90° west, a distance of 61.50 feet;

Thence south 00° west, a distance of 6.00 feet;

Thence north 90° east, a distance of 61.50 feet to the **POINT OF BEGINNING**.;

Containing 0.008 acres, more or less.

Building:

BEGINNING at point "A" as mentioned above;

Thence south 00° west, a distance of 3.75 feet;

Thence south 72°48'05" west, a distance of 10.991 feet;

Thence south 90° west, a distance of 2.00 feet;

Thence south 00° west, a distance of 75.167 feet;

Thence south 90° west, a distance of 36.50 feet;

Thence north 00° east, a distance of 75.167 feet;

Thence south 90° west, a distance of 2.00 feet;

Thence north 72°48'05" west, a distance of 10.991 feet;

Thence north 00° east, a distance of 3.75 feet;

Thence north 90° east, a distance of 61.50 feet to the **POINT OF BEGINNING**.

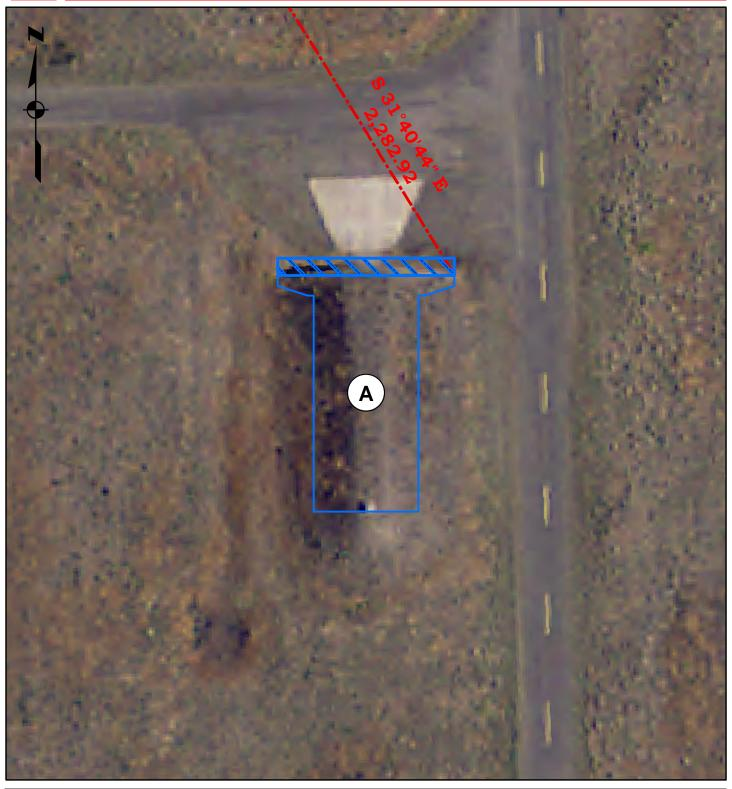
Containing 3,139.958 square feet, more or less.

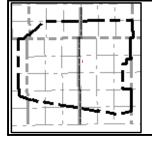
This Legal Description is not based on an actual survey and the presumption is that the northern most face of the building runs east to west.

By: JEF 17 Jun 2015 Mod: RAA 10 Dec 2019 Page 1 of 1

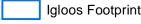
Doc: Igloo_1782.docx













Igloo Number 1808 "J" Block

Ptn. of Tr. A 0.008 Ac.

LEGAL DESCRIPTION

A parcel of land and a building situated on Tract A, in Section 10, Township 4 North, Range 27 East, Willamette Meridian, Umatilla County, Oregon described as follows:

Parcel:

COMMENCING at Camp Rees Monument No. 24 as delineated on Camp Rees License Boundary Survey, recorded 27 Aug 2014 in Umatilla County, thence south 16°52'26" east, a distance of 1,119.49 feet, more or less, to point "A" and the **POINT OF BEGINNING**:

Thence north 00° east, a distance of 6.00 feet;

Thence north 90° west, a distance of 61.50 feet;

Thence south 00° west, a distance of 6.00 feet;

Thence north 90° east, a distance of 61.50 feet to the **POINT OF BEGINNING**.;

Containing 0.008 acres, more or less.

Building:

BEGINNING at point "A" as mentioned above;

Thence south 00° west, a distance of 3.75 feet;

Thence south 72°48'05" west, a distance of 10.991 feet;

Thence south 90° west, a distance of 2.00 feet;

Thence south 00° west, a distance of 75.167 feet;

Thence south 90° west, a distance of 36.50 feet;

Thence north 00° east, a distance of 75.167 feet;

Thence south 90° west, a distance of 2.00 feet;

Thence north 72°48'05" west, a distance of 10.991 feet;

Thence north 00° east, a distance of 3.75 feet;

Thence north 90° east, a distance of 61.50 feet to the **POINT OF BEGINNING**.


Containing 3,139.958 square feet, more or less.


This Legal Description is not based on an actual survey and the presumption is that the northern most face of the building runs east to west.

By: JEF 17 Jun 2015 Mod: RAA 10 Dec 2019 Page 1 of 1

Doc: Igloo 1808.docx







80 Feet

Igloo Number 1809 "J" Block

Ptn. of Tr. A 0.008 Ac.

LEGAL DESCRIPTION

A parcel of land and a building situated on Tract A, in Section 10, Township 4 North, Range 27 East, Willamette Meridian, Umatilla County, Oregon described as follows:

Parcel:

COMMENCING at Camp Rees Monument No. 24 as delineated on Camp Rees License Boundary Survey, recorded 27 Aug 2014 in Umatilla County, thence south 35°23'48" east, a distance of 1,305.47 feet, more or less, to point "A" and the **POINT OF BEGINNING**:

Thence north 00° east, a distance of 6.00 feet;

Thence north 90° west, a distance of 61.50 feet;

Thence south 00° west, a distance of 6.00 feet;

Thence north 90° east, a distance of 61.50 feet to the **POINT OF BEGINNING**.;

Containing 0.008 acres, more or less.

Building:

BEGINNING at point "A" as mentioned above;

Thence south 00° west, a distance of 3.75 feet;

Thence south 72°48'05" west, a distance of 10.991 feet;

Thence south 90° west, a distance of 2.00 feet;

Thence south 00° west, a distance of 75.167 feet;

Thence south 90° west, a distance of 36.50 feet;

Thence north 00° east, a distance of 75.167 feet;

Thence south 90° west, a distance of 2.00 feet;

Thence north 72°48'05" west, a distance of 10.991 feet;

Thence north 00° east, a distance of 3.75 feet;

Thence north 90° east, a distance of 61.50 feet to the **POINT OF BEGINNING**.

Containing 3,139.958 square feet, more or less.

This Legal Description is not based on an actual survey and the presumption is that the northern most face of the building runs east to west.

By: JEF 17 Jun 2015 Mod: RAA 10 Dec 2019 Page 1 of 1

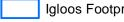
Doc: Igloo 1809.docx













Igloo Number 1810 "J" Block

Ptn. of Tr. A 0.008 Ac.

LEGAL DESCRIPTION

A parcel of land and a building situated on Tract A, in Section 10, Township 4 North, Range 27 East, Willamette Meridian, Umatilla County, Oregon described as follows:

Parcel:

COMMENCING at Camp Rees Monument No. 24 as delineated on Camp Rees License Boundary Survey, recorded 27 Aug 2014 in Umatilla County, thence south 48°15'13" east, a distance of 1,591.29 feet, more or less, to point "A" and the **POINT OF BEGINNING**:

Thence north 00° east, a distance of 6.00 feet;

Thence north 90° west, a distance of 61.50 feet;

Thence south 00° west, a distance of 6.00 feet;

Thence north 90° east, a distance of 61.50 feet to the **POINT OF BEGINNING**.;

Containing 0.008 acres, more or less.

Building:

BEGINNING at point "A" as mentioned above;

Thence south 00° west, a distance of 3.75 feet;

Thence south 72°48'05" west, a distance of 10.991 feet;

Thence south 90° west, a distance of 2.00 feet;

Thence south 00° west, a distance of 75.167 feet;

Thence south 90° west, a distance of 36.50 feet;

Thence north 00° east, a distance of 75.167 feet;

Thence south 90° west, a distance of 2.00 feet;

Thence north 72°48'05" west, a distance of 10.991 feet;

Thence north 00° east, a distance of 3.75 feet;

Thence north 90° east, a distance of 61.50 feet to the **POINT OF BEGINNING**.


Containing 3,139.958 square feet, more or less.

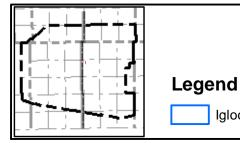
This Legal Description is not based on an actual survey and the presumption is that the northern most face of the building runs east to west.

By: JEF 17 Jun 2015 Mod: RAA 10 Dec 2019 Page 1 of 1

Doc: Igloo_1810.docx











LEGAL DESCRIPTION

A parcel of land lying in a portion Sections 2, 3 and 10, Township 4 North, Range 27 East, Willamette Meridian, Umatilla County, Oregon, more particularly described as follows:

Commencing at the northwest corner of Section 27, Township 4 North, Range 27 East, W.M., marked with a Umatilla County brass cap located at coordinate N 781948.21, E 8473748.49; thence N09°20'21"W a distance of 16,287.17 feet to "Mon. 1", and the true **Point of Beginning**;

Thence N00°01'32"E a distance of 379.97 feet to "Mon No. 20" as referenced in survey for Oregon Military Dept titled "Camp Rees License Boundary" by Ferguson Surveying;

Thence N00°42'18"W a distance of 1,496.92 feet to "Mon 2 AP";

Thence N89°23'12"E a distance of 83.84 ft. to "Mon 3 PC" and the start of a 1,593.70 ft radius curve to the right;

Thence along said 1,593.70 ft. radius curve right, 850.41 ft. (the long chord of which bears N75°19'35"W, 840.36 ft.) to "Mon 4 PT";

Thence S60°02'23"E a distance of 2,216.12 feet to "Mon 5 AP":

Thence S25°46'23"W a distance of 4,609.50 feet to "Mon 6 PC" and the start of a 637.85 ft radius curve to the left;

Thence along said 637.85 ft. radius curve left, 266.74 ft. (the long chord of which bears \$16°35'25"W, 264.80 ft.) to "Mon 7 PRC" and the start of a 195.00 ft. radius curve to the right;

Thence along said 195.00 ft. radius curve right, 126.41 ft. (the long chord of which bears N23°14'58"E, 124.20 ft.) to "Mon 8 AP" and the start of a 322.50 ft. radius concave curve to the right;

Thence along said 322.50 ft. radius concave curve right, 175.81 ft. (the long chord of which bears S16°23'40"E, 173.64 ft.) to "Mon 9 PT"

Thence S89°13'23"W a distance of 60.00 feet to "Mon 10 PT" and the start of a 262.50 ft. concave curve to the left;

Thence along said 262.50 ft. radius curve left, 226.32 ft. (the long chord of which bears N25°28'37"W, 219.38 ft.) to "Mon 11 PRC" and the start of a 311.50 ft. radius curve to the right;

002362.docx Page 1 of 2

Thence along said 311.50 ft. radius curve right, 315.70 ft. (the long chord of which bears S21°08'34"E, 302.36 ft.) to "Mon 12 PC";

Thence N07°54'12"E a distance of 272.60 feet to "Mon 13 PT" and the start of a 1,076.85 ft. curve to the left;

Thence along said 1,076.85 ft. radius curve left, 871.02 ft. (the long chord of which bears S15°02'48"E, 847.47 ft.) to "Mon 14 PC";

Thence S38°13'25"E a distance of 1,010.84 feet to "Mon 15 PT" and the start of a 150.00 ft. curve to the left;

Thence along said 150.00 ft. radius curve left, 137.35 ft. (the long chord of which bears N64°27'23"W, 132.61 ft.) to "Mon 16 PC";

Thence S89°18'39"W a distance of 1,114.36 feet to "Mon 17 AP";

Thence N00°42'39"W a distance of 1,701.32 feet to "Mon 18";

Thence N89°15'56"W a distance of 1,608.23 feet to "Mon 1" and the true **Point** of **Beginning**.

The above described tract containing 276.57 Acres, more or less.

The above legal is based on an unrecorded survey by H & S Construction Site Surveyors dated 12 Nov 2013.

By: JEF 20 Aug 2014 Page 2 of 2

Chkd: OJV 20 Aug 2014

Mod: JEF 27 Aug 2014 (Inverted Call)
Map: Industrial Area (Demil Plant).mxd

GIS: OrgProjects\Military\UMADA - UMATILLA\Tasks\H & S Survey

Doc: 002362.docx

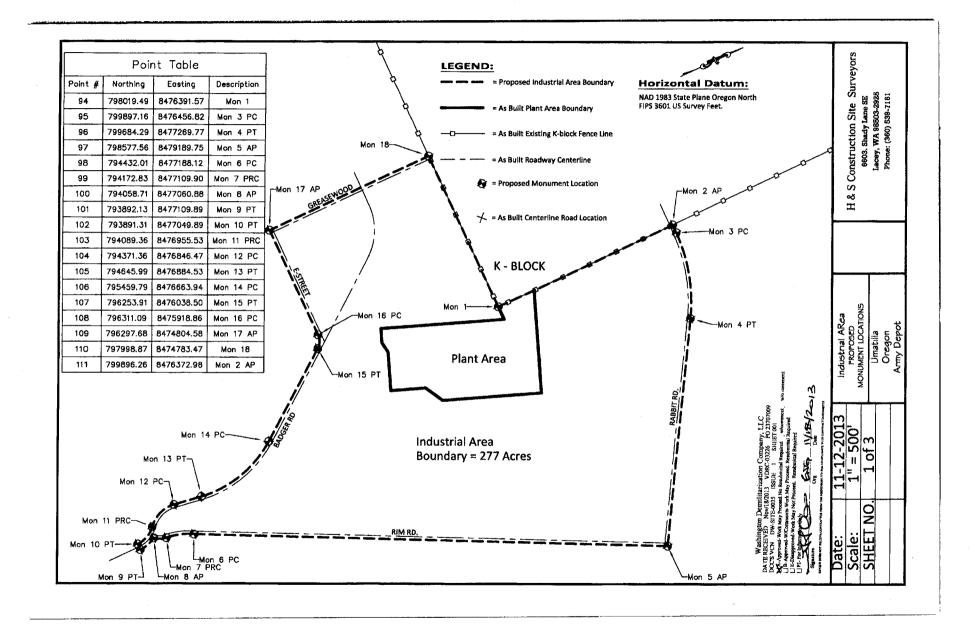


EXHIBIT C

Legal Description and Survey of Site UMAD-0034 Closed Active Landfill Operable Unit

Ptn. of Trs. 14 & D-1 ±17.49 Ac.

LEGAL DESCRIPTION

The preceding legal descriptions are based on a surveys done by Ferguson Survey & Engineering for the Oregon Military Department, titled **"Camp Rees License Boundary"**. Filed in both Morrow County as Map of Survey #2014-1712C and in Umatilla County as Map of Survey #14-119-B, and a survey done for Columbia Development Authority, titled **"Umatilla Depot Survey"**. Filed in both Morrow County as Map of Survey #2016-1752D and in Umatilla County as Map of Survey #16-018-C:

A tract of land situated in Sections 2 & 11 Township 4 North, Range 27 East, Willamette Meridian, Umatilla County, Oregon, more particularly described as follows:

Commencing at the southeast corner of said section 2, as identified on said surveys, said point having a coordinate value of 797988.37 North, 8484118.85 East; thence south 88°55'37" west, a distance of 532.78 feet to the **Point of Beginning**;

Thence north 18°56'57" west, a distance of 719.89 feet;

Thence south 71°03'03" west, a distance of 1,000.00 feet;

Thence south 18°56'57" east, a distance of 642.03 feet;

Thence north 89°14'38" east, a distance of 505.97 feet;

Thence north 71°03'03" east, a distance of 519.33 feet;

Thence north 18°56'57" west, a distance of 80.11 feet to the **Point of Beginning**.

Contains 17.49 Acres, more or less.

By JEF 1 FEB 2017 Chkd: OJV 1 FEB 2017

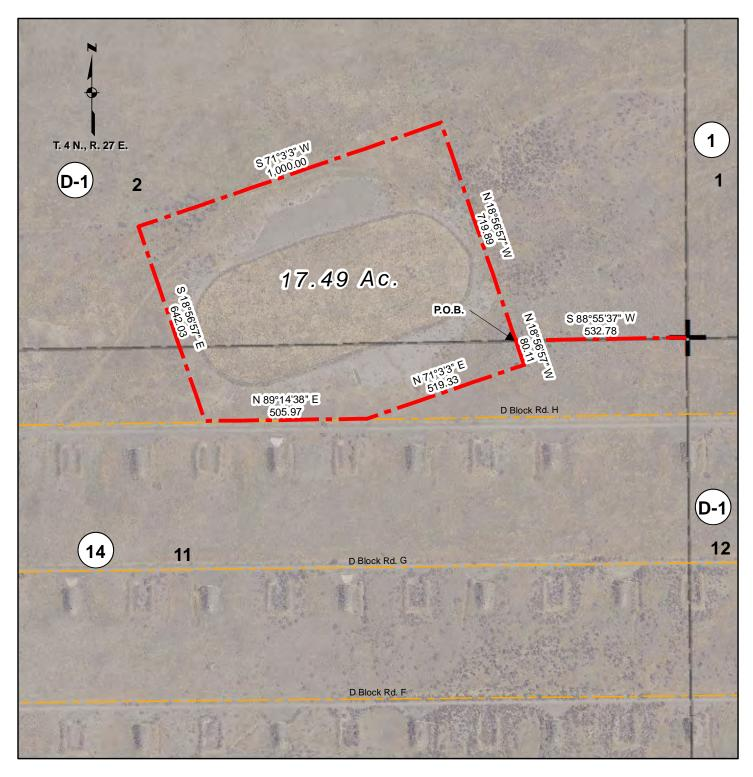
Loc: \\UMADA - UMATILLA\\Tasks\Site 39 & Landfill

Map: Landfill (NAD83).mxd

Doc: 002461.docx (1)



UMATILLA CHEMICAL DEPOT LANDFILL SITE



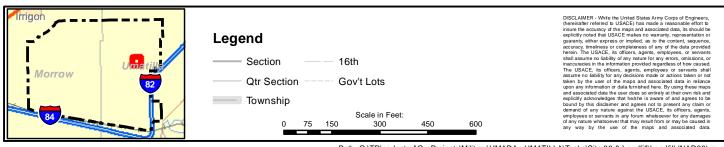


EXHIBIT D

Legal Description and Survey of Site UMAD-0039 Quality Assurance Function Range Operable Unit

The preceding legal description is based on a unrecorded survey done by Tenneson Engineering Corp., titled "Grid Staking in site #39, Umatilla Army Chemical Depot".

LEGAL DESCRIPTION

A parcel of land in the southeast ¼ of section 34, the south ½ Section 35, and the southwest ¼ of section 36, Township 5 North, Range 27 East, Willamette Meridian, in Umatilla County, Oregon. Described as follows:

Beginning at the east quarter corner of said Section 34, Thence north 89°20'30" east a distance of 5,278.83 feet;

Thence north 89°17'01" east a distance of 2,626.26 feet;

Thence south 00°30'06" east a distance of 2,625.64 feet;

Thence south 89°17'51" west a distance of 2,615.53 feet;

Thence south 89°17'51" west a distance of 2,615.53 feet;

Thence south 89°21'01" west a distance of 2,648.71 feet;

Thence south 89°20'42" west a distance of 2,649.97 feet;

Thence north 01°04'00" west a distance of 2,629.24 feet;

Thence north 89°24'02" east a distance of 2,650.56 feet, to the **Point of**

Beginning.

Containing a total of 635.68 acres, more or less.

Although information from Land Surveys may have been used in the creation of this document, in no way does this document represent or constitute a Land Survey.

By: OJV 20 Nov 2018 Page 1 of 1

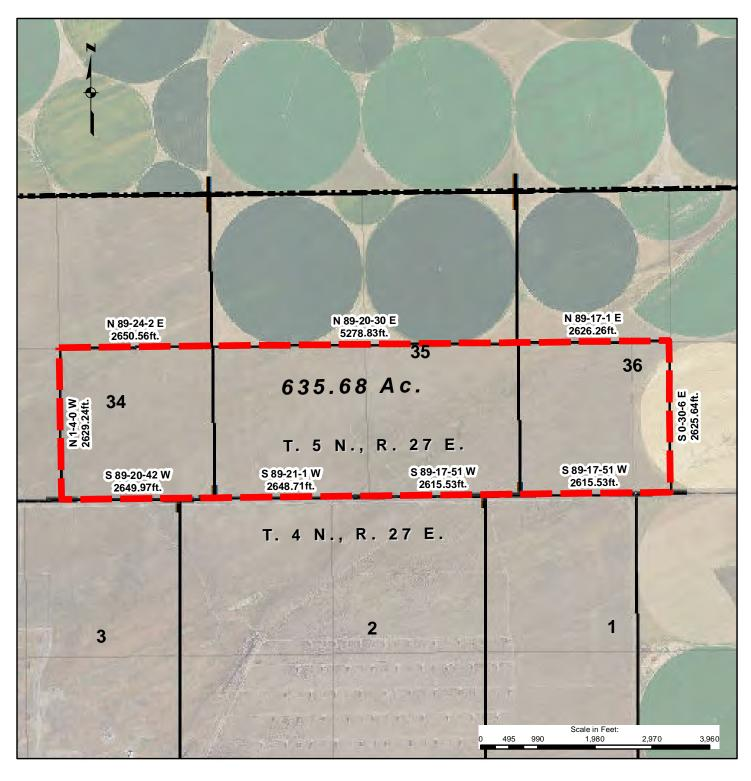
Checked: JEF 20 Nov 2018

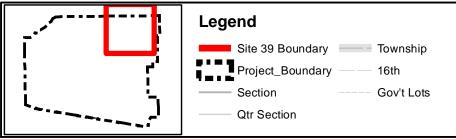
MAP: \\UMADA - UMATILLA\Tasks\Site 39 & Landfill

DWG: Site 39-Full2.mxd Doc: 002501.docx



UMATILLA CHEMICAL DEPOT SITE 39





DISCLAIMER. White the United States Army Corps of Engineers, these instance referred to USACS) has made a resonable effort to insure the accuracy of the maps and associated feat, as should be explicitly noted that USACE makes no warranty, representation or guaranty, either express or implied, as to the corrent sequence, accuracy, timeliness or completeness of any of the data provided herein. The USACE, its officers, agents, employees, or servants shall assume no liability of any nature for any errors, omissions, or The USACE, its officers, agents, employees or servants shall assume no liability for any decisions made or actions taken or not taken by the user of the maps and associated data in resince upon any information or data turnished here. By using these maps and associated data the user does so entirely after own risk and associated data the user does so entirely after own risk and bound by this disclaimer and agrees not to present any claim or demand of any nature against the USACE, its officers, agents, employees or servants in any forum whatsover for any damages of any nature whatsover that my result from or may be caused in any way by the use of the maps and associated data.

Umatilla Chemical Depot

Site 39 - Land Use Controls

(±259 acres)

The preceding legal description is based on a unrecorded survey done by Tenneson Engineering Corp., titled "Grid Staking in site #39, Umatilla Army Chemical Depot":

LEGAL DESCRIPTION

A parcel of land in Township 5 North, Range 27 East, Willamette Meridian, in Umatilla County, Oregon. Described as follows:

The southeast quarter (SE $\frac{1}{4}$) and the east 1,070 feet of the southwest quarter (SW $\frac{1}{4}$) of Section 35.

Together with the west 600 feet of the southwest quarter (SW¹/₄) of Section 36.

Containing a total 259 acres, more or less.

Although information from Land Surveys may have been used in the creation of this document, in no way does this document represent or constitute a Land Survey.

By: JEF 31 Jan 2017(Rev. OJV 11/20/2018) Page 1 of 1

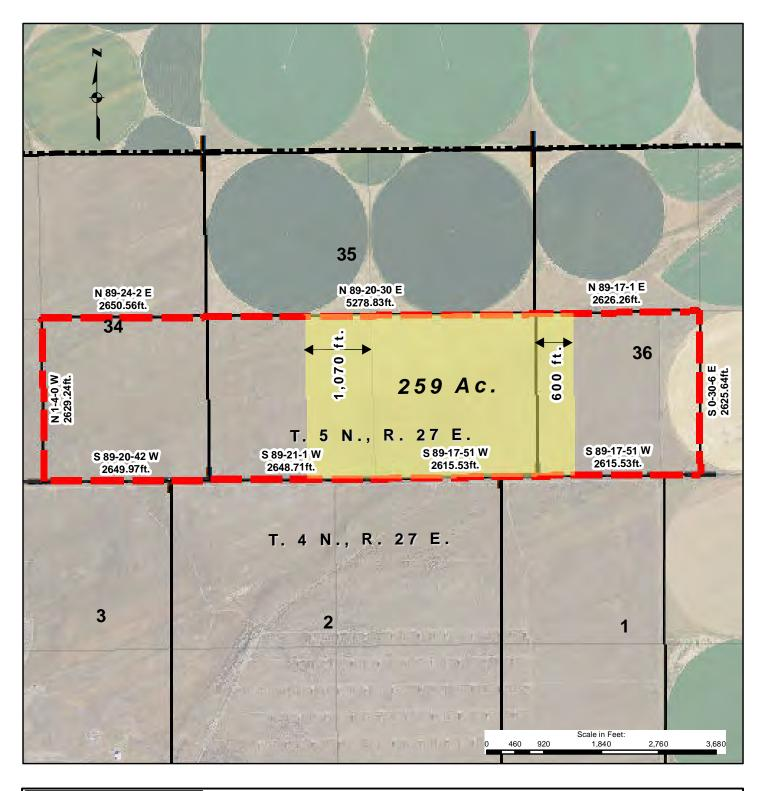
Checked: OJV 31 Jan 2017(Rev. JEF 11/20/2018)

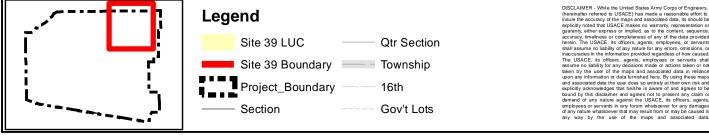
MAP: \\UMADA - UMATILLA\Tasks\Site 39 & Landfill

DWG: Land use controls2-Site39.mxd Doc: 002458-rev-11-20-2018.docx



UMATILLA CHEMICAL DEPOT SITE 39 LAND USE CONTROLS





company industriant board: in wait also, representation, or such as acturacy, timelines or completeness of any of the data provided herein. The USACE, its officers, agents, employees, or servants shall assume no lability of any native for any errors, or miscons, or inaccuracies in the information provided regardless of how caused. The USACE, its officers, agents, employees or servants shall assume no lability for any decisions made or actions taken or not taken by the user of the maps and associated data in reliance upon any information or data turnished here. By using these maps and associated data the user does so entirely at their own risk and obscident of the data for the maps and associated data the user does so entirely after own risk and obscident of the data for the data for the data for the data of the data for the data of th

Site 39 Areas Adjacent to Land Use Controls

The preceding legal description is based on a unrecorded survey done by Tenneson Engineering Corp., titled "Grid Staking in site #39, Umatilla Army Chemical Depot":

LEGAL DESCRIPTION

A parcel of land in the southeast ¼ of Section 34, the south ½ Section 35, and the southwest ¼ of Section 36, Township 5 North, Range 27 East, Willamette Meridian, in Umatilla County, Oregon. Described as follows:

Beginning at the east quarter corner of said Section 34, Thence north 89°20'30" east a distance of 5,278.83 feet;

Thence north 89°17'01" east a distance of 2,626.26 feet;

Thence south 00°30'06" east a distance of 2,625.64 feet;

Thence south 89°17'51" west a distance of 2,615.53 feet;

Thence south 89°17'51" west a distance of 2,615.53 feet;

Thence south 89°21'01" west a distance of 2,648.71 feet;

Thence south 89°20'42" west a distance of 2,649.97 feet;

Thence north 01°04'00" west a distance of 2,629.24 feet;

Thence north 89°24'02" east a distance of 2,650.56 feet, to the **Point of Beginning**.

Excluding:

The southeast quarter (SE $\frac{1}{4}$) and the east 1,070 feet of the southwest quarter (SW $\frac{1}{4}$) of Section 35 and the west 600 feet of the southwest quarter (SW $\frac{1}{4}$) of Section 36.

Containing a total of 376.68 acres, more or less.

Although information from Land Surveys may have been used in the creation of this document, in no way does this document represent or constitute a Land Survey.

By: OJV 20 Nov 2018 Page 1 of 1

Checked: JEF 20 Nov 2018

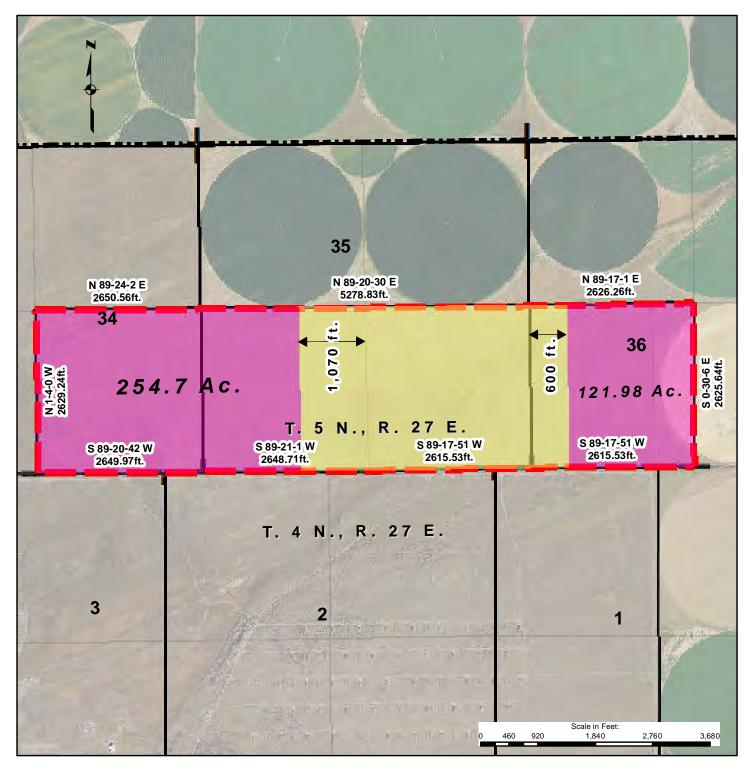
MAP: \\UMADA - UMATILLA\Tasks\Site 39 & Landfill

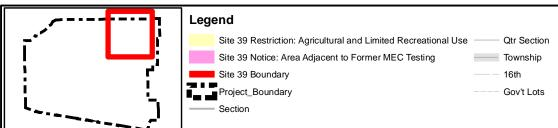
DWG: Adj-LUC-Site39.mxd

Doc: 002502.docx



UMATILLA CHEMICAL DEPOT SITE 39 LAND ADJACENT TO LAND USE CONTROLS





DISCLAIMER - While the United States Army Corps of Engineers, (hereinather referred by USACE) has made a reasonable sillion to the explicitly noted that USACE makes no warranty, representation or against, either experience, and the use of the complete seasonable sillion to explicitly noted that USACE makes no warranty, representation or guaranty, either express or implice, as to the content, sequence, accuracy, timeliness or completeness of any of the data provided here. The USACE, its officers, agents, employees or servants in inaccuracies in the internation provided regardless of how caused the USACE, its officers, agents, employees or servants shall assume no liability for any decisions made or actions taken or not known that the content of the maps and associated data in relance upon any information or data furnished here. By using these maps and associated data the user does a centrely at the row risk and essentially and the content of the maps and associated data in relance upon any information or data furnished here. By using these maps and associated data here are does a centrely at the row risk and classified and the content of the USACE, its officers, agents, employees or servants in any forum whatsoever for any damages of any nature valanteever that may sess from or maps be caused in any way by the use of he maps and associated data.

EXHIBIT E

Legal Description and Survey of Site UMAD-0047 Deactivation Furnace Operable Unit

LEGAL DESCRIPTION

The preceding legal description is based on a surveys done by Ferguson Survey & Engineering for the Oregon Military Department, titled **"Camp Rees License Boundary"**. Filed in both Morrow County as Map of Survey #2014-1712C and in Umatilla County as Map of Survey #14-119-B, and a survey done for Columbia Development Authority, titled **"Umatilla Depot Survey"**. Filed in both Morrow County as Map of Survey #2016-1752D and in Umatilla County as Map of Survey #16-018-C:

A tract of land situated in the NW ¼ of Section 19, Township 4 North, Range 27 East, Willamette Meridian, Morrow County, more particularly described as follows:

Commencing at the northwest section corner of said section 19, thence south 85°00'29" east, a distance of 426.74 feet to the **Point of Beginning**.

```
Thence north 86°50'07" east, a distance of 613.31 feet;
Thence south 03°09'53" east, a distance of 66.86 feet;
Thence north 86°50'07" east, a distance of 65.00 feet;
Thence south 03°09'53" east, a distance of 143.35 feet;
Thence south 86^{\circ}50'07" west, a distance of 65.00 feet;
Thence south 03°09'53" east, a distance of 271.30 feet;
Thence south 86°50'07" west, a distance of 67.51 feet;
Thence south 03°09'53" east, a distance of 67.54 feet;
Thence south 86°50'07" west, a distance of 65.56 feet;
Thence south 03°09'53" east, a distance of 67.45 feet;
Thence south 86°50'07" west, a distance of 67.02 feet;
Thence south 03°09'53" east, a distance of 67.31 feet;
Thence south 86°50'07" west, a distance of 66.34 feet;
Thence south 03°09'53" east, a distance of 68.48 feet;
Thence south 86°50'07" west, a distance of 132.35 feet;
Thence south 03°09'53" east, a distance of 66.98 feet;
Thence south 86°50'07" west, a distance of 147.70 feet;
Thence south 03°09'53" east, a distance of 65.00 feet;
Thence south 86°50'07" west, a distance of 334.78 feet;
Thence north 03°09'53" west, a distance of 65.00 feet;
Thence south 86°50'07" west, a distance of 65.00 feet;
Thence north 03°09'53" west, a distance of 67.33 feet;
Thence south 86°50'07" west, a distance of 68.27 feet;
Thence north 03°09'53" west, a distance of 417.70 feet;
Thence north 86°50'07" east, a distance of 66.17 feet;
Thence north 03°09'53" west, a distance of 65.46 feet;
Thence north 86°50'07" east, a distance of 132.37 feet;
Thence north 03°09'53" west, a distance of 67.40 feet;
```

Doc: 002494.docx (1)

UMATILLA CHEMICAL DEPOT Restrictive Use Area - Deactivation Furnace

Ptn. Tr. 16 **15.97 Ac.**

Thence north 86°50'07" east, a distance of 138.82 feet; Thence north 03°09'53" west, a distance of 135.07 feet; Thence north 86°50'07" east, a distance of 65.45 feet; Thence north 03°09'53" west, a distance of 66.31 feet to the **Point of Beginning**.

Contains 15.97 Acres, more or less.

By OJV 25 MAY 2018 Chkd: JEF 29 MAY 2018

Mod:

Loc: OrgProjects\Military\UMADA - UMATILLA\Tasks\- Land use controls

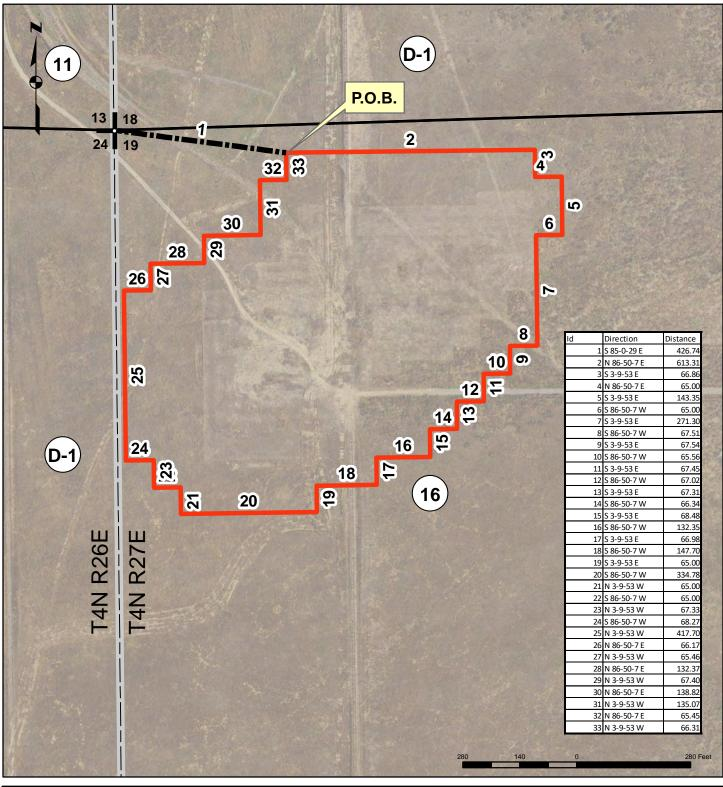
-\Deactivation Furnace (2)

Map: LUC Deactivation Furnace.mxd

Doc: 002494.docx



UMATILLA CHEMICAL DEPOT LUC DEACTIVATION FURNACE



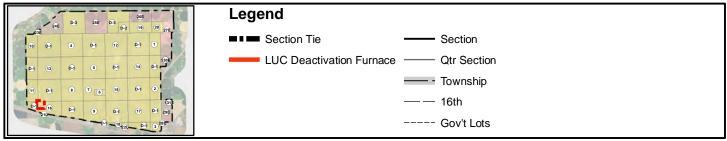


EXHIBIT F

Legal Description and Survey of Site UMAD-0024 Explosives Washout Lagoon Groundwater Operable Unit

LEGAL DESCRIPTION

The preceding legal descriptions are based on a surveys done by Ferguson Survey & Engineering for the Oregon Military Department, titled "Camp Rees License Boundary". Filed in both Morrow County as Map of Survey #2014-1712C and in Umatilla County as Map of Survey #14-119-B, and a survey done for Columbia Development Authority, titled "Umatilla Depot Survey". Filed in both Morrow County as Map of Survey #2016-1752D and in Umatilla County as Map of Survey #16-018-C:

A tract of land situated in Sections 14 & 15, Township 4 North, Range 27 East, Willamette Meridian, Umatilla County, more particularly described as follows:

Beginning at "Camp Rees Monument #28", as identified on said surveys, having a coordinate value of 790591.37 North, 8477153.19 East;

Thence S00°45'32.5"E, 3,033.303 ft. to "Camp Rees Monument #29", and the beginning of a 600.00 ft. radius curve to the right;

Thence along said 600.00 ft. radius curve right, 471.831 ft. (the long chord of which bears S21°46'09.2"W, 459.767 ft.) to "Camp Rees Monument #30";

Thence S44°17'50.9"W, 1,489.323 ft. to "Camp Rees Monument #31", and the beginning of a 500.00 ft. radius curve to the left;

Thence along said 500.00 ft. radius curve left, 150.33 ft. (the long chord of which bears S35°41'04"W, 149.76 ft.);

Thence north 88°56'54" east, a distance of 435.64 feet;

Thence north 89°19'17" east, a distance of 2,657.36 feet;

Thence north 01°29'30" west, a distance of 1,331.48 feet;

Thence north 89°48'19" east, a distance of 1,341.61 feet;

Thence north 01°26'48" west, a distance of 1,339.08 feet;

Thence north 89°07'43" east, a distance of 1,325.02 feet;

Thence north 00°44'20" west, a distance of 2,646.34 feet;

Thence south 89°03'13" west, a distance of 2,648.31 feet;

Thence south 89°04'42" west, a distance of 1,819.60 feet; Thence south 00°44'18" east, a distance of 660.18 feet to "Camp Rees Monument

#27" Thence north 89°16'47" east, a distance of 60.00 feet to "Camp Rees Monument #28"

and the **Point of Beginning**.

Contains 437.34 Acres, more or less.

JEF 18 MAR 2016 ByChkd: OJV 18 MAR 2016

Mod: JEF 10 Mar 2017 (Replaced with entirely new area)

OrgProjects\Military\UMADA - UMATILLA\Tasks\Groundplume Loc:

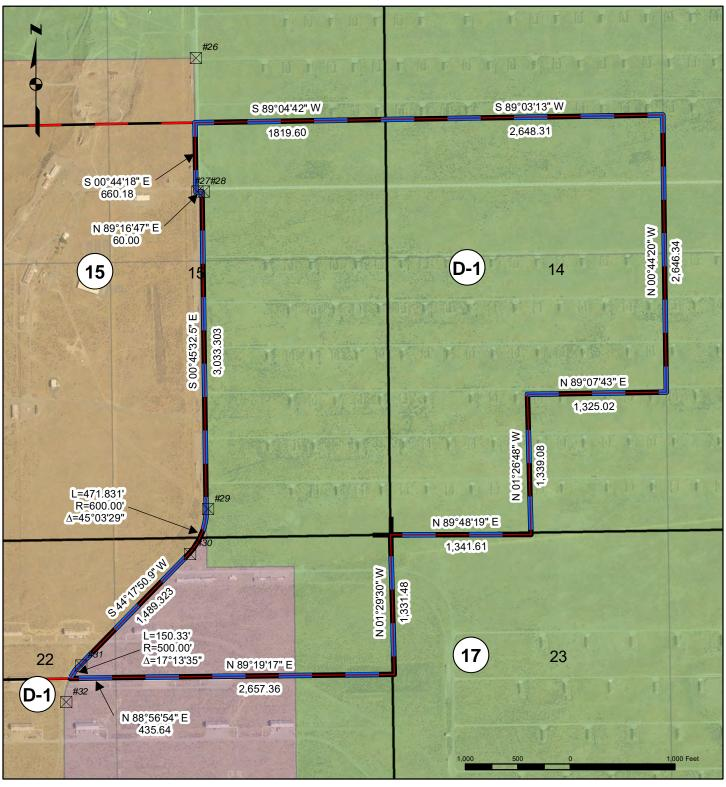
UCD - Groundwater Restriction Area CDA.mxd Map:

002405.docx Doc:

(1)



UMATILLA CHEMICAL DEPOT Groundwater Restriction Area - CDA



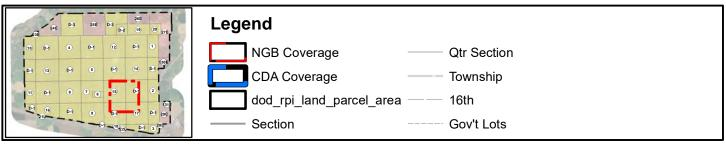


EXHIBIT G

Land Use Control Inspection Checklist

Umatilla Chemical Depot Land Use Control Inspection Checklist

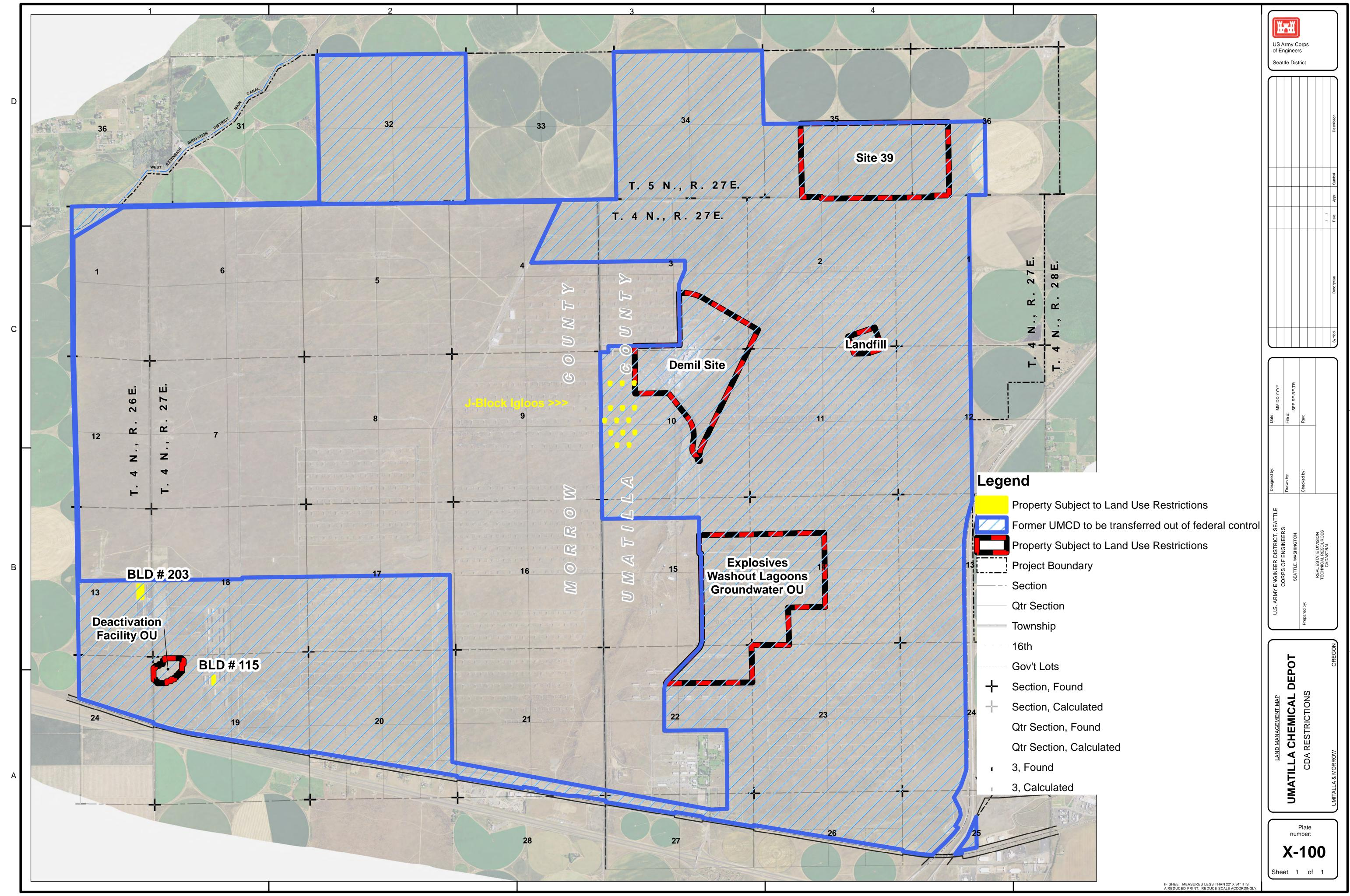
J-Block Igloos: 1735, 1736, 1750, 1751, 1752, 1765, 1766, 1767, 1780, 1781, 1782, 1794, 1795, 1796, 1808, 1809, and 1810

Inspectio	on Date:Time of Inspection:
	: See attached maps
vv eamer 	Condition:
	Jse Restrictions in Place:
	No residential or agricultural use of the site (including 6' in front of igloo).
	No nursing home or assisted living facilities or use.
	No occupation or use by children (including, but not limited to no child care, playgrounds or educational facilities through 12 grade).
Inspect	tion:
1.	Evidence of residential or agricultural use:
2.	Evidence of nursing home or assisted living facilities:
3.	Evidence of use by children:
4.	Evidence of use, trespassing, vandalism, or damage:
5.	Additional comments:
Mainte	enance performed:
Non-C	ompliance:
Inspected	d By:

Signature


Date

Print Name and Affiliation



Umatilla Chemical Depot Land Use Control Inspection Checklist Buildings 115 and 203

Inspection Date:		Time of Inspection:	:
Location	: See attached maps		
	r Condition:		
Land	Use Restrictions in Place:		
	No residential or agricultu		
	No nursing home or assist		
3.	•	hildren (including, but not lim	
	playgrounds or educationa	al facilities through 12 grade).	
Inspec			
1.	Evidence of residential or	agricultural use:	
2.	Evidence of nursing home	or assisted living facilities:	
	· ·	8	
	D'1 C 1 1'11		
3.	Evidence of use by children	en:	
4.	Evidence of use, trespassi	ng, vandalism, or damage:	
5	Additional comments:		
<i>J</i> .	Additional comments.		
7.5.4			
Maint	enance performed:		
Non-C	Compliance:		
1,011	, om primite (
Inspecte	d By:		
Print Na	me and Affiliation	Signature	
i iiiit i vai	me and Ammanon	Dignature	Date



Umatilla Chemical Depot Land Use Control Inspection Checklist Umatilla Chemical Agent Disposal Facility

nspecti	on Date:Time of Inspection:
_ocatio	n: See attached maps
	r Condition:
Land	Use Restrictions in Place:
	No residential or agricultural use of the site.
	No nursing home or assisted living facilities or use.
3.	No occupation or use by children (including, but not limited to no child care,
	playgrounds or educational facilities through 12 grade).
Inspec	
1.	Evidence of residential or agricultural use:
2.	Evidence of nursing home or assisted living facilities:
2	Taildon of the building
3.	Evidence of use by children:
4.	Evidence of use, trespassing, vandalism, or damage:
5	Additional comments:
3.	Additional comments.
Maint	tenance performed:
Non-C	Compliance:
140II-C	compnance.
nspecte	ed By:
•	·

Signature

Date

Print Name and Affiliation

LEGAL DESCRIPTION

A parcel of land lying in a portion Sections 2, 3 and 10, Township 4 North, Range 27 East, Willamette Meridian, Umatilla County, Oregon, more particularly described as follows:

Commencing at the northwest corner of Section 27, Township 4 North, Range 27 East, W.M., marked with a Umatilla County brass cap located at coordinate N 781948.21, E 8473748.49; thence N09°20'21"W a distance of 16,287.17 feet to "Mon. 1", and the true **Point of Beginning**;

Thence N00°01'32"E a distance of 379.97 feet to "Mon No. 20" as referenced in survey for Oregon Military Dept titled "Camp Rees License Boundary" by Ferguson Surveying;

Thence N00°42'18"W a distance of 1,496.92 feet to "Mon 2 AP";

Thence N89°23'12"E a distance of 83.84 ft. to "Mon 3 PC" and the start of a 1,593.70 ft radius curve to the right;

Thence along said 1,593.70 ft. radius curve right, 850.41 ft. (the long chord of which bears N75°19'35"W, 840.36 ft.) to "Mon 4 PT";

Thence S60°02'23"E a distance of 2,216.12 feet to "Mon 5 AP":

Thence S25°46'23"W a distance of 4,609.50 feet to "Mon 6 PC" and the start of a 637.85 ft radius curve to the left;

Thence along said 637.85 ft. radius curve left, 266.74 ft. (the long chord of which bears \$16°35'25"W, 264.80 ft.) to "Mon 7 PRC" and the start of a 195.00 ft. radius curve to the right;

Thence along said 195.00 ft. radius curve right, 126.41 ft. (the long chord of which bears N23°14'58"E, 124.20 ft.) to "Mon 8 AP" and the start of a 322.50 ft. radius concave curve to the right;

Thence along said 322.50 ft. radius concave curve right, 175.81 ft. (the long chord of which bears S16°23'40"E, 173.64 ft.) to "Mon 9 PT"

Thence S89°13'23"W a distance of 60.00 feet to "Mon 10 PT" and the start of a 262.50 ft. concave curve to the left;

Thence along said 262.50 ft. radius curve left, 226.32 ft. (the long chord of which bears N25°28'37"W, 219.38 ft.) to "Mon 11 PRC" and the start of a 311.50 ft. radius curve to the right;

002362.docx Page 1 of 2

Thence along said 311.50 ft. radius curve right, 315.70 ft. (the long chord of which bears S21°08'34"E, 302.36 ft.) to "Mon 12 PC";

Thence N07°54'12"E a distance of 272.60 feet to "Mon 13 PT" and the start of a 1,076.85 ft. curve to the left;

Thence along said 1,076.85 ft. radius curve left, 871.02 ft. (the long chord of which bears S15°02'48"E, 847.47 ft.) to "Mon 14 PC";

Thence S38°13'25"E a distance of 1,010.84 feet to "Mon 15 PT" and the start of a 150.00 ft. curve to the left;

Thence along said 150.00 ft. radius curve left, 137.35 ft. (the long chord of which bears N64°27'23"W, 132.61 ft.) to "Mon 16 PC";

Thence S89°18'39"W a distance of 1,114.36 feet to "Mon 17 AP";

Thence N00°42'39"W a distance of 1,701.32 feet to "Mon 18";

Thence N89°15'56"W a distance of 1,608.23 feet to "Mon 1" and the true **Point** of **Beginning**.

The above described tract containing 276.57 Acres, more or less.

The above legal is based on an unrecorded survey by H & S Construction Site Surveyors dated 12 Nov 2013.


By: JEF 20 Aug 2014 Page 2 of 2

Chkd: OJV 20 Aug 2014

Mod: JEF 27 Aug 2014 (Inverted Call)
Map: Industrial Area (Demil Plant).mxd

GIS: OrgProjects\Military\UMADA - UMATILLA\Tasks\H & S Survey

Doc: 002362.docx



Umatilla Chemical Depot Land Use Control Inspection Checklist UMAD-0024 Groundwater and Structures

specti	on Date:	Time of Inspection:
ocation	ı: See atta	ched maps
		on:
Land	Use Restr	ictions in Place:
		ential or agricultural use of the site.
		ng home or assisted living facilities or use.
		pation or use by children (including, but not limited to no child care,
		nds or educational facilities through 12 grade).
4.		lrawal of groundwater nor any activities that may interfere with the
		ater remedy.
5.	No activi	ities that impact the remedy (that may damage or impact wells, infiltration
		piping, electrical, etc)
Inspec		
		e of residential or agricultural use:
	Litachice	of residential of agricultural ase.
2.	Evidence	e of nursing home or assisted living facilities:
3.	Evidence	e of use by children:
4.	Evidence	e of use, trespassing, vandalism, or damage:
5.	Evidence	e of withdrawal of water (at the site or regionally):
6.	Condition	n or disturbance of equipment (wells, piping, infiltration gallery, electrical,
		or signage, etc):
	Ü	
7.	Addition	al comments:
N.T 4		
Maint	enance pe	erformed:
Non C	Yaman Hama	
Non-C	Complianc	:e;
	JD	
specte	ea By:	

Signature

Date

Print Name and Affiliation

LEGAL DESCRIPTION

The preceding legal descriptions are based on a surveys done by Ferguson Survey & Engineering for the Oregon Military Department, titled "Camp Rees License Boundary". Filed in both Morrow County as Map of Survey #2014-1712C and in Umatilla County as Map of Survey #14-119-B, and a survey done for Columbia Development Authority, titled "Umatilla Depot Survey". Filed in both Morrow County as Map of Survey #2016-1752D and in Umatilla County as Map of Survey #16-018-C:

A tract of land situated in Sections 14 & 15, Township 4 North, Range 27 East, Willamette Meridian, Umatilla County, more particularly described as follows:

Beginning at "Camp Rees Monument #28", as identified on said surveys, having a coordinate value of 790591.37 North, 8477153.19 East;

Thence S00°45'32.5"E, 3,033.303 ft. to "Camp Rees Monument #29", and the beginning of a 600.00 ft. radius curve to the right;

Thence along said 600.00 ft. radius curve right, 471.831 ft. (the long chord of which bears S21°46'09.2"W, 459.767 ft.) to "Camp Rees Monument #30";

Thence S44°17'50.9"W, 1,489.323 ft. to "Camp Rees Monument #31", and the beginning of a 500.00 ft. radius curve to the left;

Thence along said 500.00 ft. radius curve left, 150.33 ft. (the long chord of which bears S35°41'04"W, 149.76 ft.);

Thence north 88°56'54" east, a distance of 435.64 feet;

Thence north 89°19'17" east, a distance of 2,657.36 feet;

Thence north 01°29'30" west, a distance of 1,331.48 feet;

Thence north 89°48'19" east, a distance of 1,341.61 feet;

Thence north 01°26'48" west, a distance of 1,339.08 feet;

Thence north 89°07'43" east, a distance of 1,325.02 feet;

Thence north 00°44'20" west, a distance of 2,646.34 feet;

Thence south 89°03'13" west, a distance of 2,648.31 feet;

Thence south 89°04'42" west, a distance of 1,819.60 feet; Thence south 00°44'18" east, a distance of 660.18 feet to "Camp Rees Monument

#27" Thence north 89°16'47" east, a distance of 60.00 feet to "Camp Rees Monument #28"

and the **Point of Beginning**.

Contains 437.34 Acres, more or less.

JEF 18 MAR 2016 ByChkd: OJV 18 MAR 2016

Mod: JEF 10 Mar 2017 (Replaced with entirely new area)

OrgProjects\Military\UMADA - UMATILLA\Tasks\Groundplume Loc:


UCD - Groundwater Restriction Area CDA.mxd Map:


002405.docx Doc:

(1)



UMATILLA CHEMICAL DEPOT Groundwater Restriction Area - CDA





Umatilla Chemical Depot Land Use Control Inspection Checklist UMAD-0034 Closed Active Landfill

nspectio	on Date:Time of Inspection:
ocation	: D-Block, Road H, north of igloos 1294 & 1295 (see map)
	Condition:
Land U	Use Restrictions in Place:
1.	No use of the site.
2.	No disturbance of the landfill cap.
3.	Cap is in good condition (no holes, ruts, or other disturbance).
4.	Signage is in place and in good condition.
	No withdrawal of groundwater nor any activities that may interfere with the groundwater remedy.
	Wells in good condition
Inspect	
	Evidence of subsidence, erosion, settlement, slippage, or heaving of cap system:
2.	Evidence of animal habitation:
3.	Condition of vegetated surfaces:
4.	Evidence of use, trespassing, vandalism, or damage:
5.	Overall appearance/ condition of cap:
6.	Condition of signage:
7.	Evidence of withdrawal of water:
8.	Condition of monitoring wells (locks, protective pipes, well cap, well pipe):
9.	Additional comments:
Mainte	enance performed:
Non-Co	ompliance:
nspected	d By:

Signature

Date

Print Name and Affiliation

Ptn. of Trs. 14 & D-1 ±17.49 Ac.

LEGAL DESCRIPTION

The preceding legal descriptions are based on a surveys done by Ferguson Survey & Engineering for the Oregon Military Department, titled **"Camp Rees License Boundary"**. Filed in both Morrow County as Map of Survey #2014-1712C and in Umatilla County as Map of Survey #14-119-B, and a survey done for Columbia Development Authority, titled **"Umatilla Depot Survey"**. Filed in both Morrow County as Map of Survey #2016-1752D and in Umatilla County as Map of Survey #16-018-C:

A tract of land situated in Sections 2 & 11 Township 4 North, Range 27 East, Willamette Meridian, Umatilla County, Oregon, more particularly described as follows:

Commencing at the southeast corner of said section 2, as identified on said surveys, said point having a coordinate value of 797988.37 North, 8484118.85 East; thence south 88°55'37" west, a distance of 532.78 feet to the **Point of Beginning**;

Thence north 18°56'57" west, a distance of 719.89 feet;

Thence south 71°03'03" west, a distance of 1,000.00 feet;

Thence south 18°56'57" east, a distance of 642.03 feet;

Thence north 89°14'38" east, a distance of 505.97 feet;

Thence north 71°03'03" east, a distance of 519.33 feet;

Thence north 18°56'57" west, a distance of 80.11 feet to the **Point of Beginning**.

Contains 17.49 Acres, more or less.

By JEF 1 FEB 2017 Chkd: OJV 1 FEB 2017


Loc: \\UMADA - UMATILLA\\Tasks\Site 39 & Landfill


Map: Landfill (NAD83).mxd

Doc: 002461.docx (1)



UMATILLA CHEMICAL DEPOT LANDFILL SITE





Umatilla Chemical Depot Land Use Control Inspection Checklist UMAD-0039 QA Function Range

Inspection Date:	Time of Inspection	n:
Location: See attached maps		
Weather Condition:		
Land Use Restrictions in Place:		
 Allowed use is agricultura Allowed use is limited red Fence and signage. 		
Inspection:		
Evidence of non-agriculture	re related residential:	
2. Condition of signage and	fencing:	
3. Additional comments:		
Maintenance performed:		
-		
Non-Compliance:		
Inspected By:		
Print Name and Affiliation	Signature	Date

The preceding legal description is based on a unrecorded survey done by Tenneson Engineering Corp., titled "Grid Staking in site #39, Umatilla Army Chemical Depot".

LEGAL DESCRIPTION

A parcel of land in the southeast ¼ of section 34, the south ½ Section 35, and the southwest ¼ of section 36, Township 5 North, Range 27 East, Willamette Meridian, in Umatilla County, Oregon. Described as follows:

Beginning at the east quarter corner of said Section 34, Thence north 89°20'30" east a distance of 5,278.83 feet;

Thence north 89°17'01" east a distance of 2,626.26 feet;

Thence south 00°30'06" east a distance of 2,625.64 feet;

Thence south 89°17'51" west a distance of 2,615.53 feet;

Thence south 89°17'51" west a distance of 2,615.53 feet;

Thence south 89°21'01" west a distance of 2,648.71 feet;

Thence south 89°20'42" west a distance of 2,649.97 feet;

Thence north 01°04'00" west a distance of 2,629.24 feet;

Thence north 89°24'02" east a distance of 2,650.56 feet, to the **Point of**

Beginning.

Containing a total of 635.68 acres, more or less.

Although information from Land Surveys may have been used in the creation of this document, in no way does this document represent or constitute a Land Survey.

By: OJV 20 Nov 2018 Page 1 of 1


Checked: JEF 20 Nov 2018


MAP: \\UMADA - UMATILLA\Tasks\Site 39 & Landfill

DWG: Site 39-Full2.mxd Doc: 002501.docx



UMATILLA CHEMICAL DEPOT SITE 39





DISCLAIMER. White the United States Army Corps of Engineers, these instance referred to USACS) has made a resonable effort to insure the accuracy of the maps and associated feat, as should be explicitly noted that USACE makes no warranty, representation or guaranty, either express or implied, as to the corrent sequence, accuracy, timeliness or completeness of any of the data provided herein. The USACE, its officers, agents, employees, or servants shall assume no liability of any nature for any errors, omissions, or The USACE, its officers, agents, employees or servants shall assume no liability for any decisions made or actions taken or not taken by the user of the maps and associated data in resince upon any information or data turnished here. By using these maps and associated data the user does so entirely after own risk and associated data the user does so entirely after own risk and bound by this disclaimer and agrees not to present any claim or demand of any nature against the USACE, its officers, agents, employees or servants in any forum whatsover for any damages of any nature whatsover that my result from or may be caused in any way by the use of the maps and associated data.

Umatilla Chemical Depot

Site 39 - Land Use Controls

(±259 acres)

The preceding legal description is based on a unrecorded survey done by Tenneson Engineering Corp., titled "Grid Staking in site #39, Umatilla Army Chemical Depot":

LEGAL DESCRIPTION

A parcel of land in Township 5 North, Range 27 East, Willamette Meridian, in Umatilla County, Oregon. Described as follows:

The southeast quarter (SE $\frac{1}{4}$) and the east 1,070 feet of the southwest quarter (SW $\frac{1}{4}$) of Section 35.

Together with the west 600 feet of the southwest quarter (SW1/4) of Section 36.

Containing a total 259 acres, more or less.

Although information from Land Surveys may have been used in the creation of this document, in no way does this document represent or constitute a Land Survey.

By: JEF 31 Jan 2017(Rev. OJV 11/20/2018) Page 1 of 1

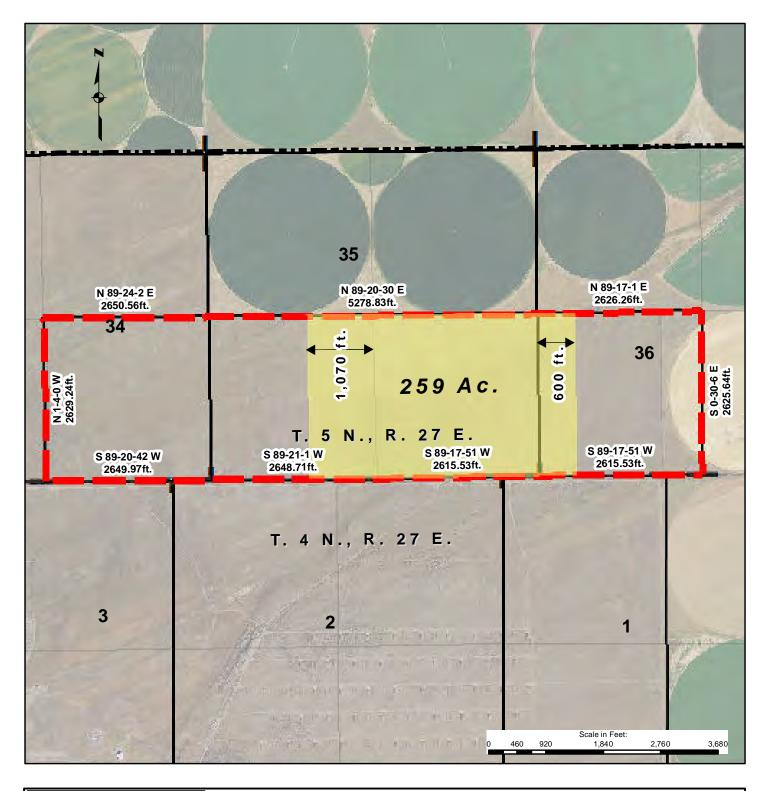
Checked: OJV 31 Jan 2017(Rev. JEF 11/20/2018)

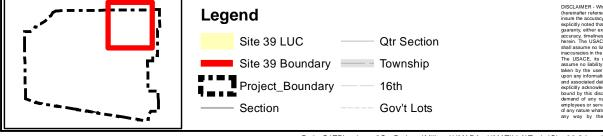
MAP: \\UMADA - UMATILLA\Tasks\Site 39 & Landfill

DWG: Land use controls2-Site39.mxd Doc: 002458-rev-11-20-2018.docx



UMATILLA CHEMICAL DEPOT SITE 39 LAND USE CONTROLS





DISCLAIMER - While the United States Army Corps of Engineers, (hereinafter referred to USACE) has made a reasonable eitfort to insure the accuracy of the maps and associated data, its should be made an expensive the context of the maps and associated data, its should be made and the state of the context o

Site 39 Areas Adjacent to Land Use Controls

The preceding legal description is based on a unrecorded survey done by Tenneson Engineering Corp., titled "Grid Staking in site #39, Umatilla Army Chemical Depot":

LEGAL DESCRIPTION

A parcel of land in the southeast ¼ of Section 34, the south ½ Section 35, and the southwest ¼ of Section 36, Township 5 North, Range 27 East, Willamette Meridian, in Umatilla County, Oregon. Described as follows:

Beginning at the east quarter corner of said Section 34, Thence north 89°20'30" east a distance of 5,278.83 feet;

Thence north 89°17'01" east a distance of 2,626.26 feet;

Thence south 00°30'06" east a distance of 2,625.64 feet;

Thence south 89°17'51" west a distance of 2,615.53 feet;

Thence south 89°17'51" west a distance of 2,615.53 feet;

Thence south 89°21'01" west a distance of 2,648.71 feet;

Thence south 89°20'42" west a distance of 2,649.97 feet;

Thence north 01°04'00" west a distance of 2,629.24 feet;

Thence north 89°24'02" east a distance of 2,650.56 feet, to the **Point of Beginning**.

Excluding:

The southeast quarter (SE½) and the east 1,070 feet of the southwest quarter (SW½) of Section 35 and the west 600 feet of the southwest quarter (SW½) of Section 36.

Containing a total of 376.68 acres, more or less.

Although information from Land Surveys may have been used in the creation of this document, in no way does this document represent or constitute a Land Survey.

By: OJV 20 Nov 2018 Page 1 of 1

Checked: JEF 20 Nov 2018


MAP: \\UMADA - UMATILLA\Tasks\Site 39 & Landfill


DWG: Adj-LUC-Site39.mxd

Doc: 002502.docx



UMATILLA CHEMICAL DEPOT SITE 39 LAND ADJACENT TO LAND USE CONTROLS





DISCLAIMER - While the United States Army Corps of Engineers, (hereinather referred by USACE) has made a reasonable sillion to the explicitly noted that USACE makes no warranty, representation or against, either experience, and the use of the complete seasonable sillion to explicitly noted that USACE makes no warranty, representation or guaranty, either express or implice, as to the content, sequence, accuracy, timeliness or completeness of any of the data provided here. The USACE, its officers, agents, employees or servants in inaccuracies in the internation provided regardless of how caused the USACE, and the provided in the content of the USACE, and associated data in relance upon any information or data furnished here. By using these maps or associated data the user does a certify at the torm risk and essentially and the user does a certifiely at the orm risk and caused the user does a certifiely after orm risk and caused the user does a certifiely after orm risk and caused the user does a certifiely after orm risk and caused the user does a certifiely after orm risk and caused the user does and support or present any claim or domand of any nature against the USACE, its officers, agents, employees or servants in any forum whatsoever for any damages of any nature valance for the maps and associated data.

Umatilla Chemical Depot Land Use Control Inspection Checklist UMAD-0047 Deactivation Furnace

nspection	Date:Time of Inspection:
ocation:	See attached maps
	Condition:
Land Us	se Restrictions in Place:
	No residential or agricultural use of the site.
	No nursing home or assisted living facilities or use.
	No occupation or use by children (including, but not limited to no child care,
p	playgrounds or educational facilities through 12 grade).
Inspecti	
1. E	Evidence of residential or agricultural use:
2. F	Evidence of nursing home or assisted living facilities:
	stractice of nationing nome of assisted if this facilities.
3. E	Evidence of use by children:
4. F	Evidence of use, trespassing, vandalism, or damage:
	station of the functions, the damage.
5. A	Additional comments:
Mainten	nance performed:
Non-Co	mpliance:
nsnected	Rv·
nspected	ву:

Signature

Date

Print Name and Affiliation

LEGAL DESCRIPTION

The preceding legal description is based on a surveys done by Ferguson Survey & Engineering for the Oregon Military Department, titled **"Camp Rees License Boundary"**. Filed in both Morrow County as Map of Survey #2014-1712C and in Umatilla County as Map of Survey #14-119-B, and a survey done for Columbia Development Authority, titled **"Umatilla Depot Survey"**. Filed in both Morrow County as Map of Survey #2016-1752D and in Umatilla County as Map of Survey #16-018-C:

A tract of land situated in the NW ¼ of Section 19, Township 4 North, Range 27 East, Willamette Meridian, Morrow County, more particularly described as follows:

Commencing at the northwest section corner of said section 19, thence south 85°00'29" east, a distance of 426.74 feet to the **Point of Beginning**.

```
Thence north 86°50'07" east, a distance of 613.31 feet;
Thence south 03°09'53" east, a distance of 66.86 feet;
Thence north 86°50'07" east, a distance of 65.00 feet;
Thence south 03°09'53" east, a distance of 143.35 feet;
Thence south 86^{\circ}50'07" west, a distance of 65.00 feet;
Thence south 03°09'53" east, a distance of 271.30 feet;
Thence south 86°50'07" west, a distance of 67.51 feet;
Thence south 03°09'53" east, a distance of 67.54 feet;
Thence south 86°50'07" west, a distance of 65.56 feet;
Thence south 03°09'53" east, a distance of 67.45 feet;
Thence south 86°50'07" west, a distance of 67.02 feet;
Thence south 03°09'53" east, a distance of 67.31 feet;
Thence south 86°50'07" west, a distance of 66.34 feet;
Thence south 03°09'53" east, a distance of 68.48 feet;
Thence south 86°50'07" west, a distance of 132.35 feet;
Thence south 03°09'53" east, a distance of 66.98 feet;
Thence south 86°50'07" west, a distance of 147.70 feet;
Thence south 03°09'53" east, a distance of 65.00 feet;
Thence south 86°50'07" west, a distance of 334.78 feet;
Thence north 03°09'53" west, a distance of 65.00 feet;
Thence south 86°50'07" west, a distance of 65.00 feet;
Thence north 03°09'53" west, a distance of 67.33 feet;
Thence south 86°50'07" west, a distance of 68.27 feet;
Thence north 03°09'53" west, a distance of 417.70 feet;
Thence north 86°50'07" east, a distance of 66.17 feet;
Thence north 03°09'53" west, a distance of 65.46 feet;
Thence north 86°50'07" east, a distance of 132.37 feet;
Thence north 03°09'53" west, a distance of 67.40 feet;
```

Doc: 002494.docx (1)

UMATILLA CHEMICAL DEPOT Restrictive Use Area - Deactivation Furnace

Ptn. Tr. 16 **15.97 Ac.**

Thence north 86°50'07" east, a distance of 138.82 feet; Thence north 03°09'53" west, a distance of 135.07 feet; Thence north 86°50'07" east, a distance of 65.45 feet; Thence north 03°09'53" west, a distance of 66.31 feet to the **Point of Beginning**.

Contains 15.97 Acres, more or less.

By OJV 25 MAY 2018 Chkd: JEF 29 MAY 2018

Mod:

Loc: OrgProjects\Military\UMADA - UMATILLA\Tasks\- Land use controls


-\Deactivation Furnace (2)


Map: LUC Deactivation Furnace.mxd

Doc: 002494.docx



UMATILLA CHEMICAL DEPOT LUC DEACTIVATION FURNACE





MEMORANDUM OF AGREEMENT

This Memorandum of Agreement (MOA) is by and between the Columbia Development Authority, a local government unit located at Two Marine Drive, P.O. Box 200, Boardman, Oregon 97818 (CDA), and the Confederated Tribes of the Umatilla Indian Reservation, a federally recognized Indian Tribe, located at 46411 Timíne Way, Pendleton, Oregon 97801 (CTUIR). The CDA and CTUIR may be referred to individually as a Party, or jointly as the Parties.

I. RECITALS

- A. The CDA was formed by and consists of representatives of Umatilla County, Morrow County, the Port of Umatilla, the Port of Morrow and the CTUIR. The CDA was originally established as a Local Reuse Authority (LRA) to oversee the destruction of the stockpile of chemical weapons at, and the transfer to the LRA of, the 17,165 acre Umatilla Army Chemical Depot (UMCD), located in Umatilla and Morrow counties. The LRA changed its name to the Columbia Development Authority in 2014.
- B. The UMCD was created by the U.S. Army in 1940 for military purposes, including the storage of chemical weapons, and was used by the Army for 70 years. The destruction of the chemical weapons stockpile was completed in 2011 and the UMCD base was closed in 2012. Pursuant to the Redevelopment Plan for the UMCD adopted in 2010, 7,500 acres of the UMCD has been transferred to the Oregon National Guard for a training center, 5,678 acres are classified as wildlife habitat, and 3,965 acres are allocated for industrial, agricultural and right-of-way development.
- C. The United States Army proposes to transfer the remaining 9,539 acres of the UMCD to the CDA (Depot Land) as depicted in the map attached as Exhibit 1 (Depot Map).
- D. Included in the Depot Land to be transferred by the Army to the CDA is 5,678 acres of land classified in the Redevelopment Plan as Wildlife Habitat and zoned by Umatilla County as Umatilla Depot Refuge Zone (UDR Zone) for wildlife management and related uses, which UDR Zone is depicted in the Depot Map.
- E. The UMCD is located within the aboriginal territory of the CTUIR as recognized by the U.S. Government in Article I of the CTUIR Treaty of 1855, 12 Stat. 945. The CDA and CTUIR have a strong interest in the protection of Properties of Religious and Cultural Significance (PRCS) within the Depot Land.

F. The CDA and CTUIR are committed to being good neighbors and to the appropriate management of Depot Land transferred to the CDA, consistent with the Redevelopment Plan, for wildlife resource and habitat protection, and the development of industrial and agricultural lands as set forth in this MOA.

II. LEGAL AUTHORITY

The Parties have the legal authority to enter and implement this MOA as follows:

- A. CDA: pursuant to ORS 190.110, which authorizes units of local government to negotiate agreements with Indian tribes. The CDA approved this MOA by motion at their meeting on April 5, 2019; and
- B. CTUIR: Article VI, Section 1(a) of the CTUIR Constitution which authorizes the Board of Trustees, the governing body of the CTUIR, to negotiate agreements with local governments. The Board of Trustees has approved this MOA by Resolution 19- (April , 2019).

III. CDA OBLIGATIONS

The CDA has agreed to the following:

- A. To transfer fee title to at least 4,000 acres of Depot Land the CDA receives from the U.S. Army, which lands include a portion of the Wildlife Habitat within the UDR Zone and are designated "CTUIR Land" in the Depot Map. The CDA transfer of the land to the CTUIR shall be made on an "as-is" and "where-is" basis. The CDA has made no representations to the CTUIR on the condition of the CTUIR Land. The land to be transferred by the CDA to CTUIR shall be subject to survey and legal description by the CTUIR pursuant to Section IV.D of this MOA.
- B. To ensure that the CTUIR and its tenants have access to utilities on the same basis as tenants of the CDA industrial and agricultural lands pursuant to easements negotiated by and acceptable to the Parties.
- C. Upon request by the CTUIR, the CDA commits to submitting letters to the Secretary of Interior and Bureau of Indian Affairs in support of the CTUIR application to have the CTUIR Land taken in trust for the CTUIR. The CDA will also request and recommend that both Umatilla and Morrow Counties and Ports of Umatilla and Morrow submit letters in support as well.
- D. To ensure that the CTUIR, its employees, Tribal members, tenants and agents have use of all roads within Depot Land under the CDA's jurisdiction for management, use and security of CTUIR Land pursuant to an easement negotiated by and acceptable to the Parties.

- E. To recognize and agree that the CTUIR may restrict public access to and/or use of CTUIR Land for wildlife management and security reasons.
- F. To negotiate with the CTUIR to allocate a portion of CDA groundwater rights to meet the needs of the CTUIR Land. The Parties understand that the water needed for CTUIR Land consists of water for wildlife habitat and a visitor's center.

IV. CTUIR OBLIGATIONS

The CTUIR has agreed to do the following:

- A. To accept fee title to and manage the CTUIR Land to protect, preserve and enhance wildlife resources and habitat and for other purposes as determined by the Board of Trustees.
- B. Upon request of the CDA, the CTUIR will negotiate in good faith with the CDA for management of that portion of the Wildlife Habitat tract (1,600+/- acres) owned by CDA and zoned by Umatilla County as UDR Zone.
- C. To use the proceeds the CTUIR receives from the sale, lease, or other disposition of the Farm Parcel to manage the CTUIR Land and for other purposes as determined by the Board of Trustees.
- D. Upon the Parties execution of this MOA, the CTUIR will contract to have a survey and legal description of the CTUIR Land prepared at the CTUIR's expense which survey shall include the 1861 Old Emigrant Wagon Road (35UM498) and utility easements. The survey and legal description will be used to prepare the deed to transfer title of the surveyed portion of Depot Land to the CTUIR.
- E. To grant to the CDA a utility ROW to serve CDA industrial lands that is a minimum of 150 feet wide along the eastern boundary of Depot Land designated as the Utility ROW on the Depot Map. The width of the Utility ROW may be expanded as mutually agreed by the Parties to serve the economic development project referred to in Section V.A. of this MOA. The Utility ROW and associated utilities shall be designed to provide necessary infrastructure for the benefit of both Parties that minimizes impact to wildlife habitat.
- F. To permit the CDA, its employees, tenants and agents, to use the existing road across the CTUIR Land to access the land referred to on the Depot Map as Heavy Industrial Zone, pursuant to an easement negotiated by and mutually agreeable to the Parties.
- G. To grant to the CDA a utility ROW for existing utility lines serving the Heavy Industrial Zone as shown on the Depot Map, pursuant to an easement negotiated by and mutually agreeable to the Parties

V. JOINT CDA-CTUIR OBLIGATIONS

The Parties have agreed to the following:

- A. To work cooperatively to attract a singular economic development project (agreed to by both Parties), to CDA land within Umatilla County and/or to CTUIR Land to generate the revenues needed for the development, improvement and management of the Parties' Depot Land. Any such economic development project shall be covered by a "Development Agreement" between the CDA and CTUIR with the revenues to be split evenly between the Parties regardless of the location of the economic activity on Depot Land. Nothing shall preclude the Parties to this Agreement from developing future projects for their respective and sole benefit, or from entering into other joint development agreements for the mutual benefit of both CDA and CTUIR.
- B. To work cooperatively to achieve compliance with all applicable federal, state, tribal and local cultural resource protection laws and to protect and preserve Properties of Religious and Cultural Significance, including but not limited to the Coyote Coulee and Oregon Trail, located on Depot Land.
- C. To develop and maintain a good neighbor relationship between the Parties so that the goals of each Party for the management and development of Depot Land can be achieved.
- D. To work cooperatively to develop, fund and provide fire prevention, law enforcement, emergency response and security services to Depot Land as the budget of the Parties permit.
- E. The terms of the sale, lease, or other disposition of the 39.59 acre agricultural tract now designated as the Farm Parcel on the Depot Map shall be mutually agreed upon by the CDA and CTUIR, and the proceeds from such sale or disposition shall be shared equally by the Parties.
- F. To work cooperatively to ensure that the development, use and management of Depot Land by the Parties is carried out in a manner that recognizes and seeks to minimize impact to the wildlife resources and habitat and the cultural and historic properties located on Depot Land.
- G. That each Party may use and manage Depot Land they own as determined by that Party in accord with applicable federal, state, tribal, and local law.
- H. The Parties agree that neither will take title to nor management of the landfill area designated on the Depot Map.

VI. CONTACTS

A. CDA:

Greg Smith, Executive Director

Address:

P.O. Box 200

Boardman, Oregon 97818-0200

Phone: 541-377-0000

Email: columbiadadirector@gmail.com

Loren D. Snow, CDA Attorney

Address:

Schwabe, Williamson & Wyatt 1211 SW 5th Avenue, Suite 1800

Portland, OR 97204 Phone: 503-796-2879

Email: LSnow@SCHWABE.com

B. CTUIR:

Ted Wright, Executive Director Address: 46411 Timíne Way

Pendleton, OR 97801

Phone: 541-429-7362

Email: TedWright@ctuir.org

Naomi Stacy, Lead Attorney Address: 46411 Timíne Way Pendleton, OR 97801

Phone: 541-429-7405

Email: NaomiStacy@ctuir.org

VII. DISPUTE RESOLUTION

The Parties commit to working cooperatively and constructively to implement the terms of this MOA. If a dispute arises between the Parties under this MOA, the Parties agree to commit the personnel, resources and time to resolve the matter at the earliest opportunity and at the lowest level of management. The Party that claims that a dispute exists shall submit to the other Party a written description of the factual basis for the dispute, the violation of law or agreement that is involved and the remedy sought. In the event a dispute cannot be resolved informally by the Parties' staff, the matter shall be referred to the Executive Director of the CDA and the CTUIR for resolution. The Parties' Executive Directors shall meet as soon as practicable to address the dispute. If the Parties' Executive Directors are unable to resolve the dispute to the mutual satisfaction of both parties, the matter shall be submitted to the CDA Board of Directors and CTUIR Board of Trustees for resolution.

VIII. AMENDMENT TO MOA

The Parties may amend this MOA provided that the amendment is in writing, has been approved by the governing body of each Party and has been executed by an authorized officer of each Party.

IX. EFFECTIVE DATE OF MOA

This MOA shall be effective April 1, 2019.

COLUMBIA DEVELOPMENT AUTHORITY

Donald Russell

Chairman

CONFEDERATED TRIBES OF THE UMATILLA INDIAN RESERVATION

Gary Burke

Chairman, Board of Trustees

Exhibit 1 - Depot Map

UMCD/CDA Depot Land

