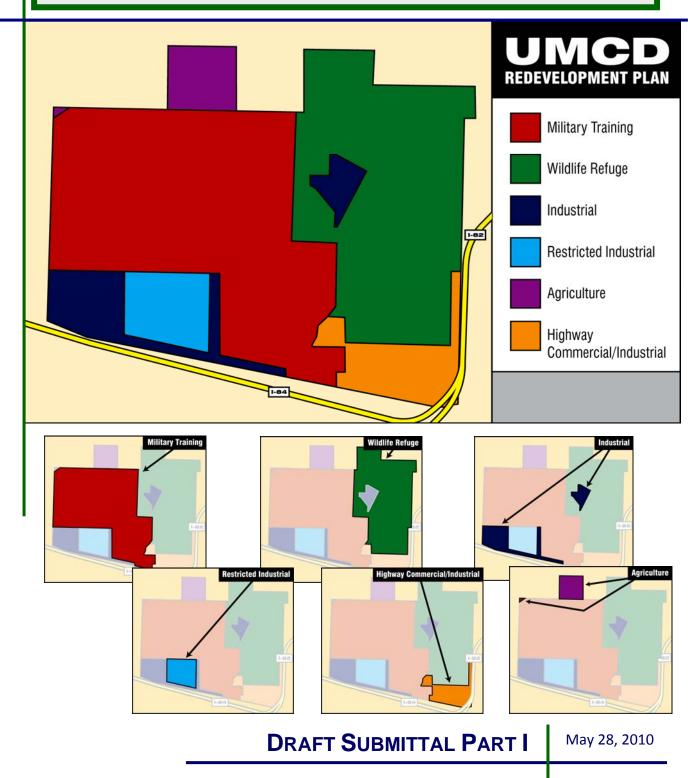
# UMATILLA ARMY DEPOT REUSE AUTHORITY REDEVELOPMENT PLAN AND IMPLEMENTATION STRATEGY



Prepared for UMADRA by the Dana Mission Support Team "Solutions Planning for the Changing Environment of the Umatilla Chemical Depot"

<sup>&</sup>quot;This study was prepared under contract with the Confederated Tribes of the Umatilla Indian Reservation, Oregon, on behalf of the Umatilla Army Depot Reuse Authority with financial support from the Office of Economic Adjustment, Department of Defense. The content reflects the views of the UMADRA and does not necessarily reflect the views of the Office of Economic Adjustment."

#### Editor's Note:

Due to the nature of the process, size of documents, and general maintenance of the information included in the UMCD Base Reuse Plan, culmination of documents will occur after the Public Comment period and UMADRA review is complete. The Submittal Package is composed of many parts and parcels, all of which can be found at our website under the Documents tab, DMST Reports (www.missionumatilla.com). We have attempted to maintain the reports in a fashion that although currently separate, will make sense once the submittal document is completed. As Submittal Part I, this document contains the master acronym listing for the full submittal and other submittal requirements in the front pages (not numbered).

The remainder of the document is relevant to this specific document. (pages i - 34)

The UMADRA will have a review of the "complete" package in July of this year and the "complete" package will be posted for public viewing. A full technical edit will be completed prior to delivery of the Submittal and will be posted on the website at that time.

Thank you.

# REPRESENTATION

Approved by the Umatilla Army Depot Reuse Authority on July \_\_\_\_\_, 2010

### **UMADRA - Local Redevelopment Authority Members**

William (Bill) Hansell, Chairman/Commissioner

George Anderson, Attorney

Terry Tallman, Vice-Chair/ County Judge

Carla McLane, County Planner

Kim Puzey, Port Director

John Turner, Port Commissioner/President BMCC

Gary Neal, General Manager

Lisa Mittelsdorf (alt), Director of Economic Development

Port Commissioner/Agriculture Joe Taylor,

Dr. Rodney Skeen, Contract Manager/PhD, PE Env.

Carl Scheeler, Wildlife Program Manager

Rosenda Shippentower, Tribal Board of Trustees Treasurer

William Quaempts, Tribal Board of Trustees, Member at Large

# **EX-OFFICIO LRA BOARD MEMBERS**

Scott Fairley, Governor's Office

LTC. Christian Rees, Oregon National Guard

# LRA SUPPORT STAFF

# DANA MISSION SUPPORT TEAM - LRA SUPPORT STAFF

William Dana, ME/PE Program Mngr/President

Donald Chance, PhD Executive Director

Kimberley Swentik Executive Admin./MSE PM

Brian Cole Planning Specialist

Dennis Walters Facilitator/Vice President

Nancy Ness Homeless Assessment/Admin

Barry C.K. Moravek Communications Specialist/VP Western Operations

Richard (Dick) Stone Communications Subject Matter Expert

Jay Cornish Chief Environmental Scientist/Biologist

Bernard Fineberg, EE/PE Electrical Engineer, PE

Ross Dunfee, CE/PE Civil Engineer, PE

Richard (Dick) Walker, EE/PE Electrical Engineer, PE

Tom Burkhart, ME/PE Mechanical Engineer – Systems, PE

Ruthmeri Gleason Webmaster/Technical Editor

Kathy Murray, CPPA Certified Personal Property Administrator

Steve Antonioli Economic Analyst

Kevin Bradford Graphics/Technical Expert

John Hanson Assessor/Chemical Engineer

Timothy McAnarney BRAC Technical Specialist

Mario Fiori, PhD BRAC Senior Advisor

Stephen Heck Air Quality, EPA Superfund Subject Matter Expert

Steve Mallory, AIA, CSI Principal Architect

# **MASTER ACRONYM KEY**

Acronym	Definition	Document		
Α	Agriculture	Redevelopment/Implementation Strategy		
AC	asbestos cement (pipe)	Infrastructure		
		Ecosystem		
ACM	asbestos containing material (>1% by weight asbestiform minerals)	Environmental Assessment		
ADA	ammunition disposal area	Facilities Assessment		
		<b>Environmental Assessment</b>		
		Redevelopment/Implementation Strategy		
ADSL	Asymmetric Digital Subscriber Line	Infrastructure		
AOC	area of concern	Environmental Assessment		
AQI	air quality index	Ecosystem		
ATSDR	Agency for Toxic Substances and Disease Registry	Ecosystem		
B.P.	before present	Ecosystem		
ВСР	Base Cleanup Plan (U.S. Army, 1995)	Environmental Assessment		
BEA	Bureau of Economic Assessment	Market Assessment		
bgs	below ground surface	Environmental Assessment		
BLM	Bureau of Land Management	Economic Assessment		
		Land Use		
		Redevelopment/Implementation Strategy		
BLS	US Bureau of Labor Statistics	Market Assessment		
ВМСС	Blue Mountain Community College	Economic Assessment		
BR&E	Business Retension & Expansion	Economic Assessment		
BRAC	Base Realignment and Closure	Economic Assessment		
		Land Use		
		Market Assessment		
		Redevelopment Alternatives		
		Environmental Assessment		
		Homeless		
		Redevelopment/Implementation Strategy		
		Public Outreach Summary		
BTEX	benzene, toluene, ethylbenzene, and xylene	Environmental Assessment		
BTU		Facilities Assessment		
	British thermal unit	Infrastructure		
CAB	Cement Asbestos Board	Facilities Assessment		
CAPECO	Community Action Program East Central Oregon	Homeless		
		Redevelopment/Implementation Strategy		
CAT	Category	Infrastructure		
CERCLA	Comprehensive Environmental Response,	Environmental Assessment		
	Compensation, and Liability Act	Redevelopment/Implementation Strategy		
CERFA	Community Environmental Response Facilitation Act	Environmental Assessment		
		Ecosystem		

Acronym	Definition	Document		
CFR	Code of Federal Regulations	Environmental Assessment		
		Ecosystem		
		Homeless		
cfs	Cubic feet per second	Land Use		
CL	confidence limit(s)	Environmental Assessment		
CMU	Concrete Masonry Unit	Facilities Assessment		
COE	Corp of Engineers	Land Use		
CSEPP	Chemical Stockpile Emergency Preparedness Program	Economic Assessment		
CTUIR	Confederated Tribes of the Umatilla Indian Reservation	Economic Assessment		
		Land Use		
		Environmental Assessment		
		Ecosystem		
		Homeless		
		Redevelopment/Implementation Strategy		
D&D	Decontamination and Decommissioning	Redevelopment/Implementation Strategy		
DBP	disinfection by-products	Ecosystem		
DEQ	Oregon Department of Environmental Quality	Infrastructure		
DMST	Dana Mission Support Team	Economic Assessment		
		Facilities Assessment		
		Market Assessment		
		Redevelopment/Implementation Strategy		
		Public Outreach Summary		
DoD	Department of Defense	Redevelopment Alternatives		
		Homeless		
DPI	Disposable Personal Income	Market Assessment		
DRMO		Facilities Assessment		
ECF	Entry Control Facility	Infrastructure		
ECP	Environmental Condition of Property (report)	Environmental Assessment		
EFU	exclusive farm use	Land Use		
ESD	explanation of significant differences	Environmental Assessment		
FAA	Federal Aviation Administration	Economic Assessment		
FEMA	Federal Emergency Management Agency	Redevelopment/Implementation Strategy		
FICWD	Federal Interagency Committee for Wetlands	Ecosystem		
	Delineation			
FOSET	finding of suitability to early transfer	Environmental Assessment		
FOSL	finding of suitability to lease	Environmental Assessment		
FOST	finding of suitability to transfer	Environmental Assessment		
FR2	Farm Residential	Land Use		
ft	feet	Environmental Assessment		
		Ecosystem		
GAC	granular activated carbon	Environmental Assessment		
GDP	Gross Domestic Product	Market Assessment		

Acronym	Definition	Document		
gpm	gallons per minute	Environmental Assessment Ecosystem		
GIS	Geographic Information System	Redevelopment/Implementation Strategy		
GWMA	Groundwater Management Area	Environmental Assessment		
		Ecosystem		
HC/I	Highway Commercial/Industrial	Redevelopment/Implementation Strategy		
HQ/HI	hazard quotient/hazard index	Environmental Assessment		
hr	hour	Ecosystem		
HSP	Homeless Service Provider	Homeless		
HUD	U.S. Department Of Housing And Urban Development	Homeless		
		Redevelopment/Implementation Strategy		
HVAC	Heating, ventilating, and air conditioning	Facilities Assessment		
I	Industrial	Redevelopment/Implementation Strategy		
ILRA	Implementation Local Reuse Authority	Redevelopment/Implementation Strategy		
IMPLAN	IMpact Analysis for PLANning	Economic Assessment		
INRMP	Integrated Natural Resources Management Plan	Ecosystem		
IWW	Institute for Water and Watersheds (at Oregon State University)	Ecosystem		
K	Thousand	Infrastructure		
KSF	Key Success Factor	Economic Assessment		
KVA	Kilovolt-Ampere	Infrastructure		
LAN	Local Area Network	Infrastructure		
LBA	Legally Binding Agreement	Homeless		
LCDC	Land Conservation and Development Commission	Land Use		
LEIC	lifetime excess incidence of cancer	Environmental Assessment		
LRA	Local Redevelopment Authority	Market Assessment		
		Redevelopment Alternatives		
		Environmental Assessment		
		Economic Assessment		
		Land Use		
		Homeless		
		Redevelopment/Implementation Strategy		
		Public Outreach Summary		
LTC	Lieutenant Colonel	Public Outreach Summary		
LTM	long-term monitoring	Environmental Assessment		
LUB	Lower Umatilla Basin	Ecosystem		
M-COFT	Mobile Conduct of Fire Trainer Pad	Redevelopment/Implementation Strategy		
MCL	maximum contaminant level (in drinking water)	Environmental Assessment		
	·	Ecosystem		
MEC	munitions and explosives of concern	Environmental Assessment		
mg/L	milligrams per liter (= parts per million)	Environmental Assessment		
G,	S 1 (1 F 7)	Ecosystem		

Acronym	Definition	Document		
mph	miles per hour	Ecosystem		
MPN	most probable number (of microbes)	Ecosystem		
MT	Military Training	Redevelopment/Implementation Strategy		
MVA	Million Volt-Amperes	Infrastructure		
NAAQS	National Ambient Air Quality Standard	Ecosystem		
NEC	National Electrical Code	Facilities Assessment		
NEPA	National Environmental Policy Act	Environmental Assessment		
NFPA 70	National Fire Protection Association	Facilities Assessment		
NOI	Notice of Interest	Market Assessment		
		Redevelopment Alternatives		
		Homeless		
		Redevelopment/Implementation Strategy		
NPL	National Priorities List (under CERCLA)	Environmental Assessment		
OAR	Oregon Administrative Rules	Environmental Assessment		
OB/OD	open burning/open detonation	Environmental Assessment		
ODEQ	Oregon Department of Environmental Quality	Environmental Assessment		
		Ecosystem		
ODGAMI	Oregon Department of Geology and Mineral Industries	Economic Assessment		
ODHS/DWP	Oregon Department of Human Services/Drinking Water Program	Ecosystem		
ODOT	Oregon Department of Transportation	Redevelopment Alternatives		
OEA	Office of Economic Adjustment	Economic Assessment		
		Homeless		
OEA	Office of Economic Adjustment	Redevelopment/Implementation Strategy		
OEDA	Oregon Economic Development Association	Economic Assessment		
		Market Assessment		
OHTAC	Oregon Historic Trails Advisory Council	Ecosystem		
OMD	Oregon Military Department	Redevelopment Alternatives		
ORNG	Oregon National Guard	Land Use		
		Redevelopment Alternatives		
		Environmental Assessment		
		Redevelopment/Implementation Strategy		
ONHIC	Oregon Natural Heritage Information Center	Ecosystem		
OSHA	Occupational Safety and Health Administration	Facilities Assessment		
OSHA	Occupational Safety and Health Act	Redevelopment/Implementation Strategy		
OU	operable unit	Environmental Assessment		
		Ecosystem		
P.L.	public law	Environmental Assessment		
PAH	polyaromatic hydrocarbon	Environmental Assessment		
PBC	Public Benefit Conveyance	Homeless		
PBC	Public Benefit Conveyance	Redevelopment/Implementation Strategy		
pCi/l	pico-Curie/liter	Environmental Assessment		

Acronym	Definition	Document		
pCi/l	pico-Curie/liter	Ecosystem		
PILT	Payment in Lieu of Taxes	Redevelopment/Implementation Strategy		
Plan	Redevelopment Plan and Implementation Strategy	Redevelopment/Implementation Strategy		
PM10	particulate matter 10 – microns (or less) in diameter	Ecosystem		
PM2.5	particulate matter 2.5 – microns (or less) in diameter	Ecosystem		
PMB	Personnel and Maintenance Building	Infrastructure		
PNNL	Pacific National Laboratory	Redevelopment Alternatives		
ppb(m)	parts per billion (million)	Environmental Assessment		
		Ecosystem		
PRG	preliminary remediation goals	Environmental Assessment		
PSB	Personal Support Building	Infrastructure		
PVC	polyvinyl chloride (pipe)	Infrastructure		
		Ecosystem		
RA	risk assessment (human health or ecological)	Environmental Assessment		
RAC	remedial action complete	Environmental Assessment		
RCRA	Resource Conservation and Recovery Act (as amended)	Environmental Assessment		
RCRA	Resource Conservation and Recovery Act	Redevelopment/Implementation Strategy		
RDX	Royal Demolition Explosive (hexahydro–1,3,5–trinitro–	Environmental Assessment		
	1,3,5–triazine)	Ecosystem		
RI/FS	remedial investigation/feasibility study	Environmental Assessment		
ROD	record of decision	Environmental Assessment		
ROD	Record of Decision	Redevelopment/Implementation Strategy		
RPIS	Redevelopment Plan and Implementation Strategy	Redevelopment/Implementation Strategy		
RR1	Rural Residential	Land Use		
RTE	rare, threatened, endangered (plant-animal species)	Ecosystem		
		Ecosystem		
RV	Recreational Vehicle	Facilities Assessment		
S/S	solidification/stabilization	Environmental Assessment		
SAIC	Science Applications International Corporation	Ecosystem		
SETH		Facilities Assessment		
Sq ft	Square feet	Facilities Assessment		
ssp.	subspecies (of a particular species)	Ecosystem		
SWRI	Southwest Research Institute	Facilities Assessment		
TCLP	toxicity characteristic leach procedure	Environmental Assessment		
TCP	Traditional Cultural Properties	Land Use		
TCPC	Tank Crew Proficiency Course	Redevelopment/Implementation Strategy		
TNT	2,4,6 – trinitrotoluene	Environmental Assessment		
TNT 2,4,6 -	trinitrotoluene	Ecosystem		
TSCA	Toxic Substances Control Act	Environmental Assessment		
TCSA	Toxic Substances Control Act	Redevelopment/Implementation Strategy		
TSDF	treatment, storage, or disposal facility	Environmental Assessment		
U.S.C.	United States Code	Environmental Assessment		

Acronym	Definition	Document		
		Ecosystem		
UADTZ	Umatilla Army Depot Transition Zone	Land Use		
UEC	Umatilla Electrical Cooperative	Economic Assessment		
		Infrastructure		
UFSG	Unhealthy for Sensitive Groups	Ecosystem		
UGB	Urban Growth Boundary	Land Use		
UMADRA	Umatilla Army Depot Reuse Authority	Market Assessment		
		Redevelopment Alternatives		
		Homeless		
		Redevelopment/Implementation Strategy		
		Public Outreach Summary		
UMCD	Umatilla Chemical Depot	Facilities Assessment		
		Infrastructure		
		Market Assessment		
		Redevelopment Alternatives		
		Environmental Assessment		
		Economic Assessment		
		Land Use		
		Ecosystem		
		Homeless		
		Public Outreach Summary		
UMCDF	Umatilla Chemical Disposal Facility or Umatilla Chemical	Facilities Assessment		
	Agent Disposal Facility	Infrastructure		
		Redevelopment Alternatives		
		Environmental Assessment		
		Economic Assessment		
		Ecosystem		
		Redevelopment/Implementation Strategy		
UPRR	Union Pacific Railroad	Infrastructure		
USACE	United States Army Corp of Engineers	Land Use		
		Environmental Assessment		
		Ecosystem		
USDoD	United States Department of Defense	Environmental Assessment		
USEPA	United States Environmental Protection Agency	Land Use		
		Environmental Assessment		
		Ecosystem		
USFS	United States Forest Service	Land Use		
		Ecosystem		
USFWS	United States Fish and Wildlife Service	Redevelopment Alternatives		
		Ecosystem		
		Redevelopment/Implementation Strategy		
UXO	unexploded ordnance	Environmental Assessment		

Acronym	Definition	Document		
		Redevelopment/Implementation Strategy		
V	Volt	Infrastructure		
VA	Volt-Ampere	Infrastructure		
VAT	Vinyl asbestos tile	Facilities Assessment		
WDC-URS	Washington Demilitarization Company-URS Corp	Facilities Assessment		
WGI	Washington Group International	Facilities Assessment		
WR	Wildlife Refuge	Redevelopment/Implementation Strategy		
μg/L	micrograms per liter (= parts per billion)	Environmental Assessment		
		Ecosystem		
μg/m³	micrograms per dry standard cubic meter	Environmental Assessment		
		Ecosystem		

# **TABLE OF CONTENTS**

TABLE OF CONTENTS	i
LISTING OF FIGURES	ii
ACRONYM KEY	iii
EXECUTIVE SUMMARY	1
SECTION ONE: PLANNING PROCESS	2
Redevelopment Plan—Overview	3
Summary of Plan Components	4
SECTION TWO: REDEVELOPMENT PLAN	14
REDEVELOPMENT ZONES	16
Military Training Zone	17
Wildlife Refuge Zone	20
Industrial Zone	22
Restricted Industrial	23
Highway Commercial and Industrial Zone	24
Agriculture	25
SPECIAL CONSIDERATIONS	26
Shrub-Step Policy	26
Environmental Clean-Up	27
Water and Sewer Infrastructure	28
Rail Salvage	28
Road Policy	29
Law Enforcement Policy	29
Security	29
Fire Protection Policy	29
INTEGRATION WITH COUNTY ZONING CODES	30
SECTION THREE: IMPLEMENTATION STRATEGY	31
Case for a No-Cost Economic Development Conveyance	32
Recommending an Implementing LRA	33

# **LISTING OF TABLES**

Table 1: The Planning Process	2
Table 2: Prioritized Key Strategies	5
Table 3: At-a-glance Alternatives	12
Table 4: Redevelopment Zone Acreage	16
Table 5: Description of Zones	16
Table 6: ORNG Staffing, Facilities, & Land Requirements	18
Table 7: Migratory Bird Species	21
LISTING OF FIGURES	
Figure 1: UMCD Redevelopment Plan	14
Figure 2: UMCD Proposed Land Reuse	15
Figure 3: Military Training Zone	17
Figure 4: Wildlife Refuge Zone	20
Figure 5: Industrial Zone	22
Figure 6: Restricted Industrial Zone	23
Figure 7: Highway Commercial/Industrial Zone	24
Figure 8: Implementation Strategy	31

# **ACRONYM KEY**

ACRONYM	DEFINITION
А	Agriculture
ADA	Ammunition Disposal Area
BLM	Bureau of Land Management
BRAC	Base Realignment and Closure
CAPECO	Community Action Program of East Central Oregon
CERCLA	Comprehensive Environmental Response, Compensation, and Liability Act
CTUIR	Confederated Tribes of the Umatilla Indian Reservation
D&D	Decontamination and Decommissioning
DMST	Dana Mission Support Team
FEMA	Federal Emergency Management Agency
GIS	Geographic Information System
HC/I	Highway Commercial/Industrial
HUD	US Department of Housing and Urban Development
I	Industrial
ILRA	Implementation Local Reuse Authority
LRA	Local Redevelopment Authority
M-COFT	Mobile Conduct of Fire Trainer Pad
MT	Military Training
NOI	Notices of Interest
OEA	Office of Economic Adjustment
ONG	Oregon National Guard
OSHA	Occupational Safety and Health Act
PBC	Public Benefit Conveyance
PILT	Payment in Lieu of Taxes
Plan	Redevelopment Plan and Implementation Strategy
RCRA	Resource Conservation and Recovery Act
ROD	Record of Decision
RPIS	Redevelopment Plan and Implementation Strategy
TCPC	Tank Crew Proficiency Course
TCSA	Toxic Substances Control Act
UMADRA	Umatilla Army Depot Reuse Authority
UMDCF	Umatilla Chemical Demilitarization Facility
USFWS	US Fish and Wildlife Service
UXO	Unexploded Ordinance
WR	Wildlife Refuge

DMST\_RPIS\_D00\_052810

This page intentionally left blank

# **EXECUTIVE SUMMARY**

The Umatilla Army Depot Reuse Authority (LRA) has developed this Redevelopment Plan and Implementation Strategy (RPIS or Redevelopment Plan or Plan) for the Umatilla Chemical Depot (UMCD). The Depot, which is approximately 17,000 acres in size exclusive of restrictive easements, is located in Northern Morrow and Umatilla counties in northeastern Oregon. Originally listed in the 1988 Base Realignment and Closure (BRAC) process, the Department of Defense ultimately recommended closure of UMCD during the 2005 BRAC round of announcements. The chemical demilitarization operation at UMCD is anticipated to

culminate in 2012 (or later).

The LRA was established in order to address the economic impacts associated with the closure of UMCD, and to facilitate environmental goals as well as reuse opportunities by the Oregon National Guard. Leaders of the region as well as representatives supporting the State of Oregon's interests have served on the LRA for over two decades.

A Plan for the Future

This Redevelopment Plan and Implementation Strategy makes a series of recommendations to the US Department of the Army for the reuse of the Umatilla Chemical Depot in order to create jobs, preserve the environment, and foster the development of a training facility for the Oregon National Guard.

This Redevelopment Plan and Homeless Assistance submission to HUD and the Military Department is in conformance with Public Law 101-510, Section 2905(b)(7)(K)(iii)—"the Secretary of Defense shall dispose of buildings and property under clause (i) in accordance with the Record of Decision or other decision document prepared by the Secretary in accordance with the National Environmental Policy Act of 1969 (42 U.S.C. 4321 et seq.). In preparing the Record of Decision or other decision document, the Secretary shall give substantial deference to the Redevelopment Plan.

This Redevelopment Plan is important because the Military Department will use it to conduct the property disposal environmental analysis required by NEPA. The Military Department treats the Plan as a part of the proposed federal action for the installation. The Plan also serves as the basis for consideration of land transfers and the establishment of Economic Development Conveyances.

This RPIS is divided into three overarching sections:

**Section One: Planning Process**. The LRA utilized an extensive planning process as governed by the Department of Defense Office of Economic Adjustment (OEA). The process employed a series of methods to collect information about the status and condition of UMCD as well as the thoughts and desires of the general public about reuse options. A total of ten tasks were completed by the LRA contractor, the Dana Mission Support Team (DMST), between the period of July 2009 and June 2010.

**Section Two: Redevelopment Plan**. The Redevelopment Plan recommends specific redevelopment land use zones to accommodate the three overarching goals of economic development, environmental preservation, and military reuse.

**Section Three: Implementation Strategy**. The Implementation Strategy makes specific recommendations regarding conveyance mechanisms for the land, a follow-on analysis specific to infrastructure recommendations, a ten-year business plan, and the establishment of an Implementing LRA to manage the economic development conveyances being recommended.

# SECTION ONE: PLANNING PROCESS

The LRA conducted a competitive process during the Spring/Summer of 2009 and selected the Dana Mission Support Team (DMST), a joint effort by Dana Engineering, Inc. and MSE Technology Applications, Inc., to conduct the BRAC-defined planning process under the guidance of the Department of Defense Office of Economic Adjustment (OEA).

A task oriented process outlined by the LRA and OEA provided the guiding factors used by the DMST to meet the following objectives:

- Development of a broad, current assessment of the land, buildings, and infrastructure
- Inventorying of economic development and reuse opportunities
- Assessment of the current environmental condition of UMCD
- Completion of a market analysis
- Identification of homeless service opportunities
- Consideration of viable alternatives for redevelopment
- Provision of widespread opportunities for public input
- Development of the Redevelopment Plan and Implementation Strategy (RPIS)

THE PLANNING PROCESS					
Inputs			Outputs		
Procedure	Amount	Date *	Tasks/Reports	Date *	Purpose
LRA Meetings	12	Monthly	Public Outreach/ Comment (four reports)	August October November	Public outreach: identification of community's future vision of UMCD; Values Mapping
Website Feedback	Ongoing	Entire Year	Land Analysis	October	Description of the characteristics of the land
Direct Feedback to LRA Members and DMST Staff	Ongoing	July June	Facilities	November	Summary of UMCDF, Administrative Area, warehouses, igloos, etc.
Public Meetings	2	August September	Environmental Assessment	November	General summary of the environmental condition of the land and buildings
Focus Group Sessions	3	October November	Infrastructure	December	Summary of airport runway, grounding network, electrical distribution, gravel resources, potable water supply, roads, railway, storm drains, sanitary wastewater, natural gas, and UMCDF facilities
Public Hearings	2	April June	Social and Economic Assessment	December	Summary of the economic reuse opportunities at UMCD
* The dates in this table refer to the range of dates from July 2009 – June 2010.			Market Assessment	December	Determination of the market demand for short-term leasing and long-term potential at UMCD
			Alternatives Report	April	Presentation of five general alternatives for UMCD reuse.
		Redevelopment Plan and Implementation Study	June	Final recommendation by the LRA to the Department of the Army and HUD	

**Table 1: The Planning Process** 

DMST RPIS D00 052810

The DMST established an administrative office in Umatilla, Oregon to ensure responsive communications with the LRA and the general public.

Under the leadership of the LRA, the DMST helped to coordinate LRA meetings, public meetings, focus group sessions, and public hearings to produce this RPIS. The preceding table briefly summarizes the inputs and outputs of the planning process.

# Redevelopment Plan—Overview

There are eight overarching factors that govern the opportunities and limitations with respect to reuse at UMCD:

- The state and national economy is recovering from a deep recession, and 1,170 individuals will lose their jobs or be relocated due to the pending UMCD closure. A significant portion of those positions are unique in character in that they were created as temporary project based jobs with special skill sets affiliated with the demilitarization of chemical weapons.
- UMCD offers significant locational and access-infrastructure advantages.
- The existing condition of the buildings and infrastructure at UMCD, with the exception of the UMCDF structures, are generally substandard. Many of the UMCD structures have unique military applications and are not easily converted to alternative uses.
- The immediate region, especially as defined by the Ports of Morrow and Umatilla as well as
  the economic development efforts of CTUIR, offers job creation opportunities that may
  lessen some of the need for economic reuse at UMCD.
- UMCD's physical expanse and existing site conditions offers large-scale reuse opportunities generally in short supply elsewhere including military training, habitat preservation, and certain types of large scale industrial and institutional applications.
- Preservation of shrub-steppe is a major environmental priority for the LRA.
- The Oregon National Guard has a specific, immediate opportunity to develop a training facility.
- A general analysis of development assets yields limited economic development possibilities.
   The most promising strategies for reuse include energy development, telecommunication businesses, transportation distribution centers, attracting government funding, environmental restoration, and business recruitment.

All of the factors listed immediately above have impacted both the Redevelopment Plan as well as the Implementation Strategy.

Set against the backdrop of these factors are three overarching goals established by the LRA:

- Economic Development (job creation)
- Environmental Preservation (with a special emphasis on the shrub-steppe habitat)
- Military Reuse (accommodating the needs and plans of the Oregon National Guard)

#### **Overarching Goals**

Economic Development Environmental Preservation Military Reuse

During a Values Mapping discussion held by the LRA in the summer of 2009, the above three overarching goals were weighted. The economic development and environmental preservation goals each hold a 40% weight while the military reuse goal holds a 20% weight. The weighting scheme developed by the LRA relates to the relative priority of the three objectives, not to a direct allocation of acreage.

The LRA believes that this Redevelopment Plan and Implementation Strategy not only addresses all of the factors identified above, but also accommodates these three overarching goals.

### **Summary of Plan Components**

As noted in the previous table, the planning process has been comprised of nine tasks (in addition to the administrative work). While each of these tasks has been approached independently, the DMST has also worked to ensure that the findings and conclusions of each respective task informs other tasks in the planning process. As such, this RPIS is an integrated plan.

Each of the respective planning tasks and corresponding reports has their own executive summary. The information that immediately follows is, in effect, an *executive summary of the executive summaries* in order to provide a very high-level overview of the findings of the planning process. (Note: the following summary presents the high-level findings for Tasks 2 – 10. Task 1 represents the administrative work related to this planning process.)

**Initial Planning and Public Outreach (Task 2):** Due to the importance of Initial Planning and Public Outreach, four separate reports were completed by the DMST on behalf of the LRA related to communications and outreach.

The first report summarizes the results of an LRA meeting that utilized a proprietary DMST approach, *Values Mapping*®, to envision the "characteristics of an outstanding LRA Board" and the "characteristics of outstanding land use for the UMCD". The results of this meeting helped to build consensus related to the internal and external functions of the LRA.

A second report summarizes the results of the early public outreach workshop that was conducted on October 20, 2009. This report collected information from the general public on "outstanding land use for the UMCD". The results show that the general public supports economic development, natural resource management, environmental stewardship, contributions to livability, and thoughtful planning as the top priorities.

A third report summarizes the findings from two focus group sessions conducted on October 27, 2009. The report provides a summary of what the general public *expects* to happen, what *concerns* they have, what *suggestions* they have, what *economic benefits* and *environmental protection objectives* they have, and offers insight on the proposed use by the Oregon National Guard.

Finally, the fourth report summarizes the results of 18 personal interviews that were conducted of LRA members and community opinion leaders in the fall of 2009. The report summarizes responses to seven specific questions: duration of involvement, personal vision, personal expectations, limitations for reuse, planning concerns, suggestions to LRA, and governance options.

The findings of all of the public outreach sessions have been incorporated by the LRA into the draft reports and this Redevelopment Plan and Implementation Strategy. The public input was fully considered by the LRA in arriving at its final Plan.

**Public Outreach** 

Extensive outreach to the general public has helped to ensure that the LRA is being responsive to community needs and expectations.

# Morrow and Umatilla County Social and Economic Assessment (Task 3): The LRA

has an opportunity unique to all of Oregon—planning for the development and preservation of 20,000 "new" acres. Never before in Oregon has this amount of

20,000 new acres. Never before in Oregon has this amount of land become instantly available for planning and reuse.

The DMST assisted the LRA by utilizing a proprietary methodology to assess the development assets at UMCD, and to prioritize redevelopment strategies based upon their greatest likelihood of success.

This approach, referred to as *Building Communities*, analyzes 85 key success factors essential for advancing one or more of 25 alternate land reuse strategies. Both social and economic factors are considered in this analysis.

#### **Economic Assessment**

The LRA used an objective approach to identify reuse opportunities that have the greatest likelihood for success.

This Social and Economic Assessment begins by summarizing the relative comparative advantage of UMCD with respect to the 85 key success factors. These factors include social factors such as health care and quality neighborhoods as well as economic factors such as infrastructure and a quality labor force. For each of the factors, a score of between '0' and '4' is identified, and a brief synopsis explaining the key success factor score is presented.

The Social and Economic
Assessment also presents
regional economic trends, real
estate trends, short-term reuse
opportunities, and an analysis of
maintenance costs associated
with the preservation of the UMCD
resources.

Finally, the Social and Economic Assessment provides an analysis of the potential impacts of job losses due to the closure of UMCD.

An analysis completed by WorkSource Oregon (also known as the Oregon Employment

(SCORED ON A SCALE OF 0-100):			
STRATEGY	POINTS		
Energy Development	91.3		
Telecommunications Businesses	83.8		
Transportation Distribution Center	77.5		
Attracting Government Funding	75.0		
Environmental Restoration	73.8		
Business Recruitment	73.0		

TOP STRATEGIES PRIORITIZED BY KEY SUCCESS FACTOR RESULTS INCLUDE

**Table 2: Prioritized Key Strategies** 

Department) identified the economic reliance and impact of UMCD on adjacent communities and counties.

In total, approximately 1,170 employees work at UMCD, with 635 residing in Morrow and Umatilla Counties. The total annual estimated payroll of the depot workers for the two counties is \$44,654,000. In addition to the direct employment, an additional 252 induced jobs are supported in the region. In total, therefore, an estimated 907 jobs representing total labor income of \$52 million annually will be lost at UMCD upon closure if mitigating actions are not taken.

Industries that will be most impacted by the decline in household spending resulting from the closure of UMCD include food and drinking places, offices of physicians/dentists/health practitioners, real estate establishments, private hospitals, retail, and wholesale trade.

UMCD Land and Facilities Assessment (Task 4): The DMST completed two separate land/facilities reports, one summarizing the characteristics of the land and the other report summarizing the conditions of the facilities at UMCD.

Land: In total, the UMCD currently occupies 17,054 acres acquired either through purchase or Federal land transfer. In addition to fee simple land acquisition and transfers from the Public Domain, the Army also acquired by direct purchase and condemnation a number of restrictive easements for an additional 2.674 acres for a total of 19,728 acres. There are 1,411 Army owned structures encompassing approximately 3.6 million square feet.

The Depot can be divided into 15 specific land use sub-areas. The storage and demolition of ordnance and buffer zone land uses account for more than three-quarters of the Depot's acres of ownership and restrictive easements.

#### **Land and Buildings**

The UMCD offers a large expanse of land as well as a large number of buildings (in various shapes and conditions) unique to the region.

The land area is a semi-arid desert. The land cover outside of the administrative area is largely a drought-adapted steppe with a native shrub-steppe vegetation type. Elevations on the Depot range from 400 to 677 feet above sea level. The topography, with the exception of Coyote Coulee that cuts

across the facility along a north 30-degree east axis, is largely flat to gently rolling terrain with slopes ranging from 0% to 7%. In general, topography does not represent a land use constraint on the Depot for any major land use with the exception of Coyote Coulee. The slopes in Coyote Coulee range from 5% to 10% along the western edge to 30% to 45% along the eastern edge of the escarpment.

The UMCD has excellent access to road, rail, and river transport. The Base contains approximately 196 miles of internal roadway, of which 160 miles are paved. The southeastern corner of the UMCD is adjacent to the intersection of Interstate 84 and Interstate 82. Immediately adjacent to the Depot, the Union Pacific Railroad operates one of the principle east-west rail line networks - a major factor in base location in 1941. The Depot, itself, has an internal rail network of approximately 50 miles of railroad track. Rail car loading facilities are available to and from Columbia River barges.

The landmass occupied by the Depot is part of a far larger region that constituted the historic homeland of the Cayuse, Umatilla, and Walla Walla Tribes. The Umatilla people occupied villages from Umatilla Rapids to Roosevelt Washington along the Columbia River taking advantage of abundant Salmon resources as a primary food source.

The existing water rights on the Depot represent a potential "limiting factor" in terms of reuse for intensive agriculture or industrial land uses. If all the current water rights on the Depot were applied exclusively for irrigated agriculture it is estimated that only 450 to 700 acres of the Depot's 17,054 acres could be brought into production depending upon the crop type. It should be anticipated that no further groundwater water rights of any significance could be issued under the "critical ground water areas" designation currently imposed by the State of Oregon.

The Port of Umatilla currently holds a water right to draw water from the Columbia River and retains substantial water rights equal to 80,000 gallons per minute of which less that 25% is currently allocated. The Port had an appraisal on the value of the water right conducted in 2000, where the value of water right was estimated at between \$39 million - \$51 million. Providing water to the site could be utilized as "matching funds" for development projects. Water capacity may also be available from the City of Irrigon's municipal system for industrial, institutional, or commercial land uses.

A review of BLM records has affirmed that formerly withdrawn lands from the public domain that includes 18 of 20 separate parcels have mineral rights retained by the BLM. Generally, the owner of the surface (fee less minerals) can use aggregate for his or her own purpose on site, but cannot commercially sell aggregate for off-site use without acquiring those rights from the BLM. There are two sections of land from the formerly withdrawn lands where mineral rights were not retained.

The other "non-withdrawn" tracts acquired by the Army when the Depot was first established were primarily sections of land that were initially railroad grants in 1896 and 1906. These grants were for the fee estate including minerals and would have included mineral rights at the time of acquisition. Later tracts acquired through condemnation would have also included mineral rights.

**Facilities:** This report also assesses the major facilities across UMCD. The assessment looks at the following general areas: Administrative areas, 100, 200 and 400 warehouse areas, K Block facilities, igloos, and the currently operating Umatilla Chemical Disposal Facility (UMCDF) where the remainder of the UMCD chemical weapons is being destroyed. The older UMCD facilities span across the entire Army Depot. Depot structures, with the exception of the UMCDF, were constructed to military base standard structures of the 1940's era. Only a small number of structures have been occupied or used for the entire Depot life. Many were or still remain, un-used, un-occupied, or have been neglected for several years.

Conditions of the older major buildings and facilities at the Depot were evaluated by performing technical walkdown surveys, reviews of existing documentation, and interviews of Depot personnel for various architectural and engineering aspects. Overview inspections were conducted for the headquarters and administration buildings, warehouses and warehouses converted to offices, shop facilities, the fire and emergency response facility, on-base housing, military billets, recreational facilities including the gym, swimming pool, and the hall, and the dining hall and other older or deteriorating structures.

The facilities report is primarily a qualitative assessment of structures deemed for possible re-use. Detailed in-depth quantitative analyses of structures are necessary to establish valid re-use alternatives and the levels of required refurbishment and associated costs. For example, specific quantitative data including structural conditions, earthquake resistance, major dimensions/sizes, strengths of structural members, conditions and code compliance of wiring inside walls, and other data was not gathered for the purposes of this report. Some building and facility engineering drawings for some facilities were available; however specifications for the facilities were not found nor provided. Military standard design criteria and loads, material specifications, standard details, etc. from the 1940's and 1950's era could not be obtained to support preliminary conclusions.

Costs of surviving re-uses will depend upon the type of re-use selected, the decisions on the level of code compliance, and will require detailed quantitative building assessments for the intended reuse.

**Infrastructure Assessment (Task 5):** This report presents the broad assessment of conditions of infrastructure across UMCD. Unfortunately, drawings, specifications and other documentation describing as-built infrastructure and current conditions is almost non-existent according to Army personnel. Conclusions reached in this report are preliminary and require more in-depth physical examinations and inspections in order to support LRA Redevelopment Planning and decision making.

The evaluation team encountered certain limitations during the building and infrastructure inspection. Internal building utilities were mostly covered by walls and the team did not remove or demolish any barriers (e.g. walls) to make observations. The team additionally did not perform any tests for asbestos, lead-based paint, potential contaminates or condition of existing materials (e.g. pavement, structural integrity, wire insulation). The team consists of professionals with many years of design and construction experience that are able to identify potential discrepancies from current acceptable standards for safety and occupancy.

#### <u>Infrastructure</u>

Much of the infrastructure at UMCD will require significant improvement in order that many of the reuse alternatives become feasible.

The team did make infrastructure observations beyond the original scope of work in an attempt to identify possible resources that may have value for future reuse, specifically, the electrical ground circuit, the airport runway and the gravel resources. While these may or may not have value for future use, the resources should be documented and considered.

If additional resources are available to the LRA, it is recommended by the DMST that additional infrastructure analysis be completed in order to develop a specific infrastructure Redevelopment Plan consistent with the reuses and implementation strategy identified in this Plan.

# THIS REPORT CONTAINS THE FOLLOWING INFRASTRUCTURE ELEMENTS:

- Airport Runway
- Electrical Ground Connectivity
- Electrical Power Distribution
- Gravel Resources
- Potable Water
- Roadways
- Railroad
- Storm Drainage
- Sanitary Sewer
- Umatilla Chemical Demilitarization Facility Infrastructure

**Environmental Assessment (Task 6):** The environmental assessment did not identify any environmental constraints that will preclude the presently envisioned redevelopment of UMCD. Mutually agreeable demarcation of economic and environmental-related reuse zones, and careful planning of future activities within each of those zones, will clearly support acceptance and subsequent implementation of the Redevelopment Plan.

The U.S. Army has two major options regarding environmental cleanup of UMCD under the Base Closure and Realignment Act of 1988 (BRAC; P.L. 100-526) and Defense Closure and Realignment Act of 1990 (P.L. 101-510). These options are:

#### **Environmental Condition**

The LRA has identified the remaining "environmental clean-up" requirements that must be addressed in order to redevelop UMCD.

- 1. Cleanup of all operable units under authority of the Comprehensive Environmental Response, Compensation, and Liability Act (CERCLA; 42 U.S.C. 9601-9675, as amended) to those conditions set by the OU-specific Record of Decision (ROD). In such case, the site-specific covenant then documents that all known remedial actions were taken prior to property transfer from the Army to the Local Redevelopment Authority (LRA). The deed should specify that the Army will be responsible for remediating any contamination after date of transfer (start arising only from military service actions). This includes an access agreement with the LRA to perform such cleanup [CERCLA Section 120(h)(4)(D); or,
- 2. Property transfer occurs prior to completion of ROD requirements, but only after clear and mutually agreed upon stipulations exist as to the respective (Army vs. LRA) responsibilities regarding, "who, what, when, and where" for completing the necessary site-specific remedial actions. Such agreements will probably include engineering controls (eg. physical barriers) and/or institutional controls (eg. deed restrictions). The purpose of these land use controls is protection of human health and the environment before, during, and sometimes after site-specific cleanup.

Furthermore, the roles and responsibilities of the Army and LRA regarding non-CERCLA cleanup actions must be clearly defined and agreed upon prior to transfer of a particular property. Such regulatory-based actions at UMCD include:

- 1. Decontamination and decommissioning (D&D) of the Umatilla Chemical Agent Disposal Facility (UMCDF) under authority of the Resource Conservation and Recovery Act (RCRA; 42 U.S.C. §6901 et seq., as amended).
- 2. Removal of lead-based paint, asbestos containing materials, polychlorinated biphenyls, and radon gas mitigation in structures, all under authority of the Toxic Substances Control Act (TSCA; 15 U.S.C. §2601 et. seq.).
- Removal of other substances or materials that could pose serious hazard to onsite workers (eg. accumulated bio-hazardous wastes in presently unused buildings) under Section 5(a)1, General Duty Clause, of the Occupational Safety and Health Act (OSH; P.L. 91-596, as amended).

The LRA will work closely with the Army to ensure that property-specific cleanup is indeed appropriate to its future reuse, as defined to the extent possible by the UMCD Redevelopment Plan. This plan must accommodate the following Army-led remedial actions that will probably continue for the next 20 years:

- 1. Monitoring of selenium attenuation in alluvial groundwater at the Active Landfill site (OU 5);
- 2. Monitoring of RDX/TNT removal (via enhanced bio-physical treatment processes) in alluvial groundwater at the Explosives Washout Lagoon Site (OU 3);
- 3. Monitoring effectiveness of removing unexploded ordnance (UXO) at the Ammunition Disposal Area (ADA; OU 4).

The LRA will build upon the Army's significant cleanup programs made over the past 30 years if the following actions occur:

- 1. Ongoing and planned remediation of the industrial areas (eg. west warehouses and operations buildings) is protective of present and future worker health and safety;
- Removal or retrofit of existing buildings and infrastructure (eg. utilities, roads) incorporates timely and appropriate environmental decontamination efforts (eg. removal of avian feces or other residual contamination) prior to initiating site-specific demolition or reconstruction activities;
- 3. Identification and mitigation of project-specific environmental impacts early in the planning process via performing site-specific biological and socio-cultural surveys and subsequent application of best management (environmental engineering) practices, respectively.

The creation and maintenance of an active partnership between the Army and LRA will expedite the property transfer process, and promote the long-term economic and environmental goals for reuse of the UMCD. Such relationship should result in:

- 1. Achieving highest and best use of the Depot's industrial areas (including the UMCDF);
- 2. Enhancing military training activities by the Oregon National Guard;
- 3. Preserving (and possibly restoring) the Depot's extensive shrub-steppe plant and animal communities;
- 4. Protecting Native American sacred sites and significant historical sites present at the Depot.

**Market Assessment (Task 7):** The Market Assessment forecasts market demand for short-term leasing and long-term potential for redevelopment based upon regional economic conditions, trends, and pressures affecting redevelopment. The scope of this study addresses land use types including agricultural, commercial, industrial, and recreational.

Obstacles and challenges to redevelopment of the UMCD are identified and mitigating actions to these challenges are suggested.

In an economic context the condition of the national, state, and regional economy is challenged. With the national unemployment rate recently near 10%, and a state and local unemployment rate even higher, communities and businesses across America are simply looking to "keep what they have", rather than engage in significant job-creating investments. On the brighter side, the forecast for the national, state, and regional economy is improving.

#### **Market Assessment**

Despite a challenging state and national economy, UMCD does afford reuse opportunities consistent with emerging market conditions.

This Market Assessment provides high-level economic statistics showing the trends and current conditions of the economy. The relevance of the economic statistics to the reuse decision making by the LRA is emphasized in this analysis.

The report analyzes four types of land reuses: agriculture, commercial, industrial, and recreational. The following are the conclusions from this analysis:

- Industrial reuse opportunities clearly represent the greatest prospect for UMCD. Outstanding access and location, combined with the prospect for huge parcel sizes, affords numerous industrial reuse opportunities.
- Commercial and recreational uses are also possible, but are not likely to dominate the reuse
  of the UMCD. If specific alternatives for commercial and recreational reuse opportunities are
  considered desirable then the site selection is most likely to occur in the southeastern
  quadrant of UMCD, and capitalize on access to Interstate 84 and Interstate 82.
- Value-added agriculture opportunities may be possible, but the viability of this strategy is impacted by the availability of water and the existing capacity of the Port of Morrow and Port of Umatilla to accommodate such development.

Despite these opportunities, significant obstacles and challenges hamper many of the reuse possibilities that a typical community could advance. The key success factor methodology utilized by DMST concludes that 38 of 85 development factors rank substandard. This eliminates most economic development strategies from viable implementation. Focusing upon development strategies with greater success potential is recommended by DMST.

Despite the limited opportunities, the top strategies that remain stand a significant likelihood of success. The State of Oregon identifies three industrial development strategies as the top strategies for 2010 and 2011. Simultaneously, the key success factor analysis for UMCD pinpoints these three strategies as the approaches with the greatest likelihood for success:

- Energy Development
- Transportation Distribution Centers/Logistics
- Telecommunications Businesses

Finally, this market analysis forecasts that demand for reuse opportunities will increase as the state and national recession dissipates. In fact, the timing for the reuse of UMCD may coincide very well with a rebounding economy.

**Homeless Accommodation Assessment (Task 8):** A Homeless Assistance Plan to the U.S. Department of Housing and Urban Development (HUD) was drafted in conformance with BRAC procedures. The report addresses:

- Information about homelessness in the communities in the vicinity of the installation
- Notices of Interest proposing assistance to homeless persons and/or families
- Legally binding agreements for buildings, property, funding, and/or services
- An assessment of the balance between economic and other development needs

#### **Homeless Accommodation**

Two homeless service providers expressed interest in personal property in order to fulfill their respective missions.

A description of outreach undertaken by the LRA

Twelve of the Notices of Interest (NOIs) were submitted from state or local entities seeking Public Benefit Conveyances, two were from homeless service providers, and one was from a private interest.

The two NOIs from homeless assistance providers requested personal property. The Agape House request for personal property includes office equipment, office furniture, a forklift, pallet jacks, mechanical tools, and woodworking tools to better serve their clients. CAPECO requested the use of two igloos and any and all household goods appropriate for independent living quarters.

The LRA assigned a sub-committee to review the Notices of Interest and approval was made for the two homeless service providers.

### Redevelopment Alternatives Assessment (Task 9):

The LRA was required to consider a series of Alternatives before selecting a Final Redevelopment Plan and Implementation Strategy.

Five Alternatives were prepared that considered alternate land use scenarios and alternative governance structures in recognition that the successful advancement of an implementation strategy required a broad consensus among the regional and state stakeholders.

#### <u>Alternatives</u>

Five prospective alternatives were presented and considered by the LRA before selecting the preferred alternative.

Each of the five alternatives, therefore, is described not only with respect to their land use implications, but also their governance structure.

The table below provides an at-a-glance review of the alternatives that were considered

ALTERNATIVE	DESCRIPTION		
#1—Preferred	A proactive approach by the LRA to designate specific land for industrial, commercial,		
#1—Fleielleu	military, and open spaces purposes		
#2—Large-Scale	Development size standards (perhaps defined by an investment amount, jobs, or other		
	parameters) that would be required in order for development activity to occur		
#3—County Line	Each county would have total autonomy as to the identification of specific land uses		
	A Joint Powers Agreement would be developed that would recognize the individual		
#4—Collaborative	desires of the counties but be incorporated in one overarching plan agreed by the entire		
County Line	LRA. Implementation activities would be governed by a local entity (probably the		
	respective Port District)		
	Concluding that there is not sufficient benefit to prescribe and implement specific land		
#5—No Action	uses, the LRA would disband leaving total authority for land reuse to the US Department		
	of the Army		

**Table 3: At-a-glance Alternatives** 

In addition to the five Alternatives, three options were provided with respect to the management of the shrub-steppe habitat. The first option would set aside land specific for the preservation of shrub-steppe. The second option would create a management overlay zone allowing shrub-steppe preservation in conjunction with additional objectives. The third option would provide for a combination of the first two options.

DMST\_RPIS\_D00\_052810

In addition to the description of the Alternatives, three additional sections of this report are presented:

- An analysis of many of the suggested large-scale reuse opportunities analyzed in the context of the five Alternatives
- An analysis of the 16 submitted Notices of Interest and their "fit" with the five Alternatives
- Land use maps for each Alternative

**Final Redevelopment Plan – Summary (Task 10):** This document, the Redevelopment Plan and Implementation Strategy, is the culmination of the work completed in Tasks 1 – 9 above. That is, this Redevelopment Plan, and the associated Implementation Strategy, is the direct result of the substantial outreach and communication; analysis of land.

buildings, infrastructure, and environmental conditions; consideration of market conditions; outreach to homeless organizations; and a review of the feedback received as a result of the presentation of five alternatives.

This RPIS document not only summarizes the ten tasks that have been completed, but also presents a recommended land use plan containing a Military Training zone, Wildlife Refuge zone, Industrial

#### **Final Plan**

The final Plan summarizes the planning process, Redevelopment Plan, and Implementation Strategy for UMCD.

zones, a Highway Commercial/Industrial zone, and an Agricultural zone associated with an anticipated land exchange to facilitate industrial zoning and development elsewhere near the UMCD. The specific acreages for each zone are identified in this Plan based upon a GIS analysis, and suggestions as to specific allowable activities within each zone are made.

Finally, the RPIS offers an Implementation Strategy that is the result of thorough consideration by LRA members to determine the most appropriate conveyances for the respective portions of UMCD. Very important in the overall recommendation is the case made for a no-cost economic development conveyance for all of the industrial land. Such a conveyance would allow the greatest level of flexibility for redevelopment in challenging economic times while maintaining the organizational capacity and financial capability by local organizations to reuse the land.

# **SECTION TWO: REDEVELOPMENT PLAN**

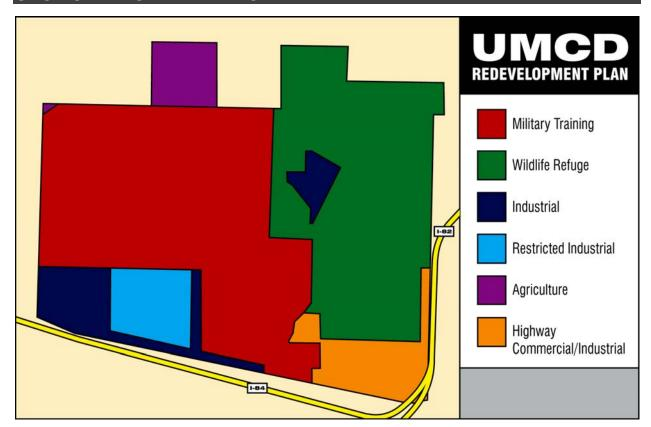


Figure 1: UMCD Redevelopment Plan

The Redevelopment Plan section of this document presents the five zones that have been selected by the LRA for reuse of UMCD. These zones are graphically depicted in the figure above. A GIS-based map also presents the reuse plan on the following page.

This Redevelopment Plan section contains three subsections:

- Redevelopment Zones
- Special Considerations
- Integration with County Zoning Codes

The Redevelopment Zones subsection presents five land use zones: Military Training, Wildlife Refuge, Industrial, Highway Commercial/Industrial, and Agricultural. For each of these zones, a general description of the allowable activities is provided.

The Special Consideration subsection presents eight issues that are of paramount importance to the LRA generally related to specific requirements, opportunities, obligations, and policies desired by the LRA as the redevelopment effort moves into the implementation phase.

The Integration with County Zoning Codes subsection recognizes that this RPIS will inform the respective county planners on how to update their respective zoning codes to accommodate this Plan.

# **Umatilla Chemical Depot Proposed Reuse**

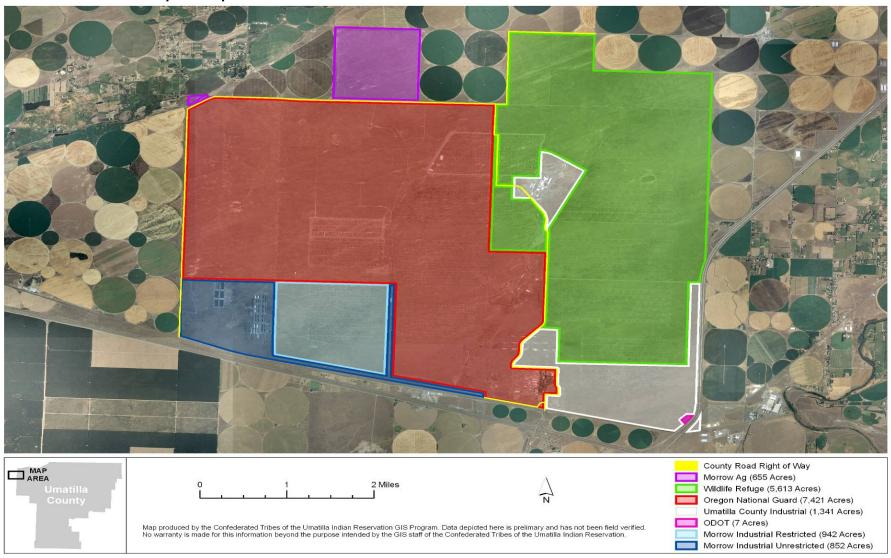


Figure 2: UMCD Proposed Land Reuse

DMST\_RPIS\_D00\_052810 15

### **REDEVELOPMENT ZONES**

This Redevelopment Plan is comprised of five major redevelopment zones:

- Military Training (MT)
- Wildlife Refuge (WR)
- Industrial (I)
- Highway Commercial/Industrial (HC/I)
- Agriculture (A)

As shown on the map on the previous page, approximately 75% of the overall acreage is split between the Military Training and Wildlife Refuge uses. The table at right presents the total acreage for each of the respective Redevelopment Zones. (Note: The acreage estimates are based on a GIS analysis that will have some variance with more accurate field survey techniques. There is approximately a 100-acre discrepancy between the 17,054

Redevelopment Zone Acreages			
Zone	Acres		
Military Training	7,421		
Wildlife Refuge	5,613		
Industrial	1,794		
Highway Commercial/Industrial	1,348		
Agriculture	655		
County Road ROW (estimated)	120		
Total	16,951		

**Table 4: Redevelopment Zone Acreage** 

acres of known ownership at UMCD at the GIS based redevelopment zone acreage analysis.)

The Industrial Zone is comprised of two sub-zoning designations:

- General Industrial
- Restricted Industrial

The table below provides a broad overview of the general redevelopment activity that will take place in each of the respective Redevelopment Zones and sub-zones.

Description of Redevelopment Zones				
Zone	Sub-Zone	General Description of Redevelopment Activity		
Military Training		Land that is set-aside and secured for use by the Oregon National Guard for military		
		training exercises		
Wildlife Refuge		Land managed by the US Fish and Wildlife Service to preserve the shrub-steppe		
		habitat for existing and potential wildlife species		
Industrial	General	General industrial uses of the land		
muustriai	Restricted	Industrial use that is limited to the utilization of igloos for storage		
Highway		Acreage that is set aside for Highway Commercial/Industrial Redevelopment		
Commercial/Industrial		opportunities		
Agriculture		Exclusive Use Agriculture to be used in a land exchange for nearby Industrial Zoning		

**Table 5: Description of Zones** 

# **Military Training Zone**

Since the early 1980s, the Department of the Army, through

the Corps of Engineers, has licensed the Oregon Army National Guard use of the UMCD. The license authorized construction projects and maintenance of UMCD facilities at ORNG expense.

Historical facility uses include a 25M live-fire range, field maintenance shop and vehicle compound, tank crew proficiency course, billeting, dining facility, helipad, and simulations.

Previous LRA and ORNG negotiations included a recommended federal-to-federal transfer agreement dated March 21, 2000. The original proposed property transfer included the Ammunition Disposal Area (ADA) (1,760 acres),

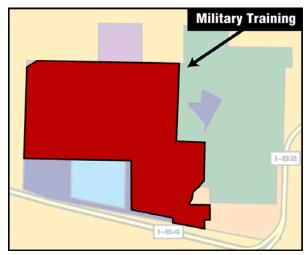


Figure 3: Military Training Zone

K-block (1,400-1,500 acres), area south of ADA (20 acres), three ammunition bunkers, buildings 36, 52, 53, and 54 until replaced in K-Block, and building 115 until new maintenance facility is available.

The current interest of the ORNG is summarized below:

- The Department of the Army has acknowledged that the ORNG has valid training requirements and a long history of use at the UMCD, and encourages the LRA to work with Major General Raymond F. Rees, Adjutant General, Oregon in development of a plan to maintain the training requirements of the ORNG.
- Maintain the ORNG's range and training activities and facilities while working in concert with area representatives to provide economic and resource management opportunities for the local communities. The proposal by ORNG has the endorsement of United States Army Vice Chief of Staff General Peter W. Chiarelli. Chiarelli has recommended that the proposal by ORNG be included in the redevelopment plan.
- Capitalize on the opportunity to use vacated demilitarization facilities, ranges, and field training areas to establish a formal Intermediate Training Complex (ITC).
- The ORNG presence on the UMCD is beneficial to the surrounding communities, the State of Oregon, and the nation in support of ongoing Overseas Contingency Operations.
- The ORNG has an active natural resource management program that is conducive to the conservation of shrub-steppe habitat values on the UMCD.

The current proposal by ORNG includes the development of an ITC with specifications as follows:

- Designed to support individual and collective training
- · Training facilities are focused on individual through platoon weapons proficiency and company maneuvers
- Full-time manning support and cantonment facilities
- Small arms range and maneuver space
- Construction will generally be limited to the requirements to support training companies (100-150 soldiers each) training simultaneously

The required facilities include:

- Company Supply and Administration (8,940 sq. ft)
- Open bay barracks (570 beds including classrooms and laundry

DMST RPIS D00 052810

- Dining facilities (200 people per company) (13,500 sq. ft Consolidated Dining Facility)
- ID Processing Center (1,044 sq. ft)
- Field Maintenance Shop (6,144 sq. ft. building plus vehicle parking area)
- M1 Abrams Tank Simulation Conduct of Fire Trainer (SIMCOFT) Facility
- Range Operations building (2,508 sq. ft.)
- Ammunition Holding Area
- Small Arms Live-Fire Range Complex
- Tank Crew Proficiency Course (TCPC) (two miles by 1 mile)
- Mobile Conduct of Fire Trainer Pad (M-COFT)
- Helipad
- Fuel Storage and issue point
- Supporting Infrastructure including Utilities and Roadways

One of the factors to overcome with the designation of land for use by the ORNG is the inability for the respective taxing authorities (Umatilla County, Morrow County, Port of Umatilla, and Port of Morrow) to benefit from property taxes under the federal Payment in Lieu of Taxes (PILT) program. While land designated for use as a US Fish and Wildlife-managed refuge is eligible for federal PILT payments, the land owned and managed by the ORNG is not.

While federal PILT payments are not available, the ORNG offers other economic benefits including personnel and their associated payroll, expenditures in nearby communities, and the ability to design and construct the road network through portions UMCD.

The estimated support staff for the ITC would be 17 employees with an annual projected salary of \$879,259. The table below summarizes the facilities, soldiers trained, firing range requirements, and land use requirements of the ORNG at UMCD.

Oregon National Guard Staffing, Facilities, and Land Requirements				
Facility	Annual Throughput	Firing Points/L	Land Use	
Intermediate Training Center	Requirement 9,780 Soldiers	anes NA	Requirements 100 acres	
Ammunition Supply Point	9,780 Soluters	NA NA	35 acres	
Field Maintenance Shop/Unit Training Equipment Site		INA		
	NA	21.0	NA 25	
Range Operations and Maintenance Facilities	NA	NA	25 acres	
Combat Pistol Qualification Course	196 Soldiers	15	553 acres	
25m Zero Range	644 Soldiers	16	811 acres	
Modified Record Fire Range	644 Soldiers	16	1,446 acres	
Grenade Launcher Range	51 Soldiers	4	60 acres	
Maneuver Training Area *	3,260 Soldiers	NA	5,200 acres	
			8,230 acres	
		Total	Change to 7,421	

<sup>\*</sup>Annual throughput requirement is based on commanders seeking 100 percent qualification of all personnel on their assigned weapon.

Based on four field training exercises per year.

Table 6: ORNG Staffing, Facilities, & Land Requirements

<sup>\*</sup>Weapons surface danger zones overlap decreasing the total land use requirement.

<sup>\*</sup>All ranges are constructed to TC 25-8 standards.

Based on all units assigned to training for four three-day periods per year.

Included in the ITC acreage.

The decision by the Oregon National Guard to accept the ADA area has a significant benefit to the federal government. The policy for the environmental clean-up of the land is dictated by the specific plans for the reuse of such land. If, for example, the Reuse Plan called for residential development, it would be incumbent upon the federal government to clean up the ADA area to a degree necessary to safely construct residential housing. One estimate for this clean-up projected this expense at \$20 million. Given that the ADA area will be utilized by the Oregon National Guard, no clean up activity will be necessary for this property. The LRA views this as a win/win with the federal government, and requests that this agreement for the reuse of the ADA area be considered in the request for a nocost economic development conveyance.

Administrative Area District: Despite the fact that the Administrative Area at UMCD has benefited from the greatest long-term commitment to use and maintenance of the buildings, the Administrative Area represents one of the least sought after portions of the 20,000 acre-facility.

While the administrative complex is comprised of structures that can be immediately occupied, the 1940s era construction is largely outdated, inefficient, and subject to higher maintenance costs than new construction.

The most accessible and highly-visible portion of UMCD is the Administrative Area, a 191-acre campus with direct access to Interstate 84.

The Administrative Area is comprised of buildings that have formed the headquarters for the military operations since 1941. Most of the structures are World War II-era buildings that have been maintained sufficient for military standards, but would require significant improvements in order to meet building code requirements.

Throughout the public process to outline the future of UMCD, very little interest was expressed by either public or private entities for reuse of the complex. While on one hand the complex contained structures and settings that uniquely present the history of UMCD, the specific ownership and management of this area is somewhat uncertain.

Recognizing the need to have centralized management and maintenance of the Administrative Area, the Oregon National Guard has stepped forward to utilize the Administrative Area not only for their needs, but also to facilitate the use of the Administrative Area by other state agencies. Future reuse of the Administrative Area may also include other public and private uses. The ORNG has experience managing Memorandums of Understanding/Agreement with public and private interests to utilize land and facilities.

#### **Institutional and Civic Use Zone Purpose**

The former depot Administrative Area is well suited for a variety of institutional and civic uses that may be developed on a shared facility basis. The area is intended as the cantonment area for the Oregon National Guard's training facility designated on 7,230 acres adjacent to the Administrative Area. Other institutional users may include the Oregon Department of Transportation, Oregon State Police, and Red Cross. The area is well suited for further development as a regional emergency services center serving the entire Pacific Northwest. It also has the potential to serve as a training facility for state and local law enforcement.

Other institutional and civic use applications may include a visitor center associated with the proposed U.S. Fish and Wildlife Service refuge adjacent to the designation. That facility or an adjacent building may also serve as a historic interpretative center for Interstate travelers regarding the role and former activities of the Depot. Commercial educational services and major event entertainment such as a site for an Eastern Oregon State Fair Grounds have also been suggested. Limited subsidiary commercial travel services may be offered,

# Wildlife Refuge Zone

Leadership at CTUIR has generated a response by the US Fish and Wildlife Service (USFWS) to establish a 5.613 acre wildlife refuge to preserve and support the shrub-steppe habitat as well as other plant and wildlife species at UMCD.

The USFWS proposes to manage the shrub-steppe and grassland habitats of the UMCD as a unit of the National Wildlife Refuge System for the benefit of the American people. This would include a jurisdictional transfer of the land from the Department of Defense to the Department of Interior/USFWS.

UMCD represents some of the last large contiguous tracts of shrub-steppe habitat on the Columbia Plateau. USFWS indicates that protection of these habitats is critical to assuring the long term viability of shrubsteppe species including burrowing owls and long billed curlews within the Columbia Plateau in Oregon. The current breeding population of owls on UMCD is a

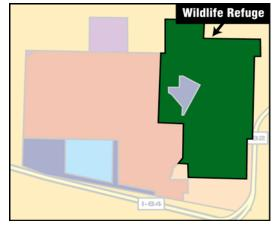


Figure 4: Wildlife Refuge Zone

local, regional, and nationally significant population and may be the largest in the state.

The area has potential for providing opportunities for environmental education and public uses where appropriate and would provide economic stimulus for the surrounding towns. Transfer to the USFWS for management could occur as soon as the current mission is completed.

UMCD is located within the Pacific Flyway zone. Habitats within the area serve as resting, feeding, and nesting areas for migratory birds, wildlife, and invertebrates. Species current listing status was obtained from Oregon Department of Fish and Wildlife (2008) and USFWS (2008).

Burrowing Owls are declining in the northern half of their breeding range. The breeding range does include UMCD, and most of the western half of the United States as well as parts of Canada and Mexico.

The annual population decline is approximately 1.5%, with a cumulative decline of approximately 45% over the past 40 years. The overall breeding range for the Burrowing Owls has been reduced by 56% during this 40-year period.

The following migratory bird species have occurred on the area during at least portions of the year. Each species current (9/12/2009) listed status for this region is listed on the following page.

Migratory Bird Species					
Spec	cies Name	Listing Status			
Northern sagebrush lizard	Sceloporus graciosus graciosus	Federal Species of Concern/State Sensitive			
Bald eagle	Haliaaetus leucocephalus	Federal Monitor/State Threatened			
Burrowing owl	Athene cunicularia	Federal Species of Concern/State Sensitive			
Loggerhead shrike	Lanius ludovicianus	Federal Species of Concern/State Sensitive			
Sage sparrow	Amphispiza belli	Federal Species of Concern/State Sensitive			
Ferruginous hawk	Buteo regalis	Federal Species of Concern/State Sensitive			
Swainson's hawk	Buteo swainsoni	Federal Species of Concern/State Sensitive			
Long-billed curlew	Numenius americanus	Federal Species of Concern/State Sensitive			
Peregrine falcon	Falco peregrius	State Sensitive			
Lewis' woodpecker	Melanerpes lewis	Federal Species of Concern/State Sensitive			
Grasshopper sparrow	Ammodramus savannarum	State Sensitive			
Green-tailed towhee	Pipilo chlorurus	Federal Species of Concern			
Brewer's sparrow	Spizella breweri	Federal Species of Concern			

**Table 7: Migratory Bird Species** 

The USFWS does not anticipate any immediate facilities expansion. Visitor services programs which may include environmental education, interpretation, wildlife observation, and limited facilities could be incorporated into the management of the area. In the long run, new visitor facilities could be constructed for the wildlife area.

With respect to fire suppression, the USFWS has a program that addresses this significant concern. Opportunities for a multi-agency fire suppression plan governing the entire UMCD would ensure that the future property owners coordinate and collaborate fire suppression efforts.

It is in the interest of development authorities (most notably the Ports of Morrow and Umatilla) that the land designated at UMCD for National Wildlife Refuge status contributes toward the future capability of the port districts to advance their industrial development interests in other locations. (See: "Special Considerations" later in this chapter). That is, the establishment of this habitat conservation area along with other resource management conservation measures included in the Plan should serve to enable the respective port districts to advance their development projects in other areas of lesser habitat significance with the knowledge that one of the two largest and best preserved reserves in the Columbia Basin of shrub-steppe habitat has been protected.

Easily lost in the redevelopment of UMCD is the realization that much of the 17,000 acres of land that has been reserved for military and industrial purposes under the Redevelopment Plan is now being designated for habitat and wildlife preservation in some capacity. (See: Special Considerations section.)

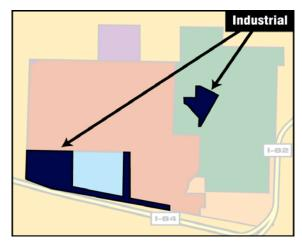
It should be noted that this Plan advocates for the protection of shrub-steppe not only in the refuge area, but beyond this designated area. The shrub-steppe areas of UMCD would also be protected by a shrub-steppe overlay that may allow for the advancement of shrub-steppe preservation with economic goals simultaneously. The specific areas of UMCD outside of the refuge area to be protected by the shrub-steppe overlay would be determined during the plan implementation phase.

#### Industrial Zone

Two distinct areas for industrial zoning are included in this Redevelopment Plan. As shown in the map at right, there are two major areas for industrial reuse:

- Land in the southwestern corner
- The UMCDF area

The largest segment of Industrial-zoned land forms the entirety of the southern border of UMCD within Morrow County, and includes the industrial warehouses and some of the igloos south of the most southern boundary of the ADA area.



**Figure 5: Industrial Zone** 

### **Industrial Land-Use Zone Purpose**

The industrial land use is intended to accommodate a broad range of both heavy and light industrial applications in areas that have largely been previously committed to associated activities. The land use designation in the plan is primarily associated with existing brownfield sites with developed transportation links, both rail and Interstate highway, well situated for future industrial development after infrastructure modernization and building remediation. The acreage associated with the previously committed developed areas is significant enough to accommodate larger scale industrial applications that are often difficult to locate. Moreover, the location of these areas is at some distance from urban concentrations reducing urban interface conflicts and transportation related impacts.

The designation is intended to accommodate a range of potential future industrial categories including industrial services: manufacturing and production; warehouse, freight movement and distribution; wholesale sales; and utility and energy related applications. Industrial services may include firms engaged in the repair or servicing of industrial, business or consumer machinery, equipment, products or byproducts. Manufacturing and production firms, both light and heavy, may be involved in the manufacturing, processing, fabrication, packaging, or assembly of goods.

Warehouse, freight movement, and distribution activities may include but not be limited to major wholesale distribution centers; truck or rail terminals, warehouse complexes, emergency services stockpile and distribution facilities; and terminals for the storage and shipment of agriculture products.

Utility and energy related applications could include energy recovery plants, NEO-electric grid Hub, and alternative energy development.

**Industrial Reuse of UMCDF Area:** By far the greatest economic value at UMCD is represented by the Umatilla Chemical Disposal Facility (UMCDF). The facility, which contains entirely modern structures, was constructed at an approximate cost of \$700 million. The facility became operational in 2004.

Two primary complications exist for reuse and salvage at UMCDF: 1) portions of the structures are contaminated by their chemical demilitarization mission, and 2) the existing permit with the Oregon Department of Environmental Quality would require modification in order to reuse or salvage many of the structures.

Despite these two challenges, the upside for reuse and salvage is significant. A broad engineering ballpark estimate of value at 2% - 5% of the original construction cost would yield between \$14 million and \$35 million for the LRA. It would be required that the LRA plan to reinvest any salvage earnings back into the job-creating mission.

The DMST has concluded that there is significant potential value in preserving and reusing equipment and structures at UMCDF. From a reuse perspective, the buildings with the greatest industrial redevelopment value at UMCD are virtually all located at UMCDF. Opportunities for industrial development benefiting from modern buildings, utilities, and other infrastructure can be significant. Where industrial reuse is not possible or preferred, capturing the salvage value of the equipment and structures can facilitate the broader economic development mission at UMCD.

A more in-depth analysis of the reuse and salvage value of the UMCDF facility could be part of the follow-on infrastructure analysis and business plan overseen by an Implementing LRA.

The LRA would need to work with Oregon leaders and the Oregon Department of Environmental Quality to continue measures that have already been initiated by the LRA to modify the DEQ permit so that valuable assets are not otherwise destroyed. The demolition of certain contaminated facilities will still be a requirement of the RCRA permit.

Preliminary discussions have been held with the Port of Umatilla to be the lead agency to coordinate the UMCDF reuse and salvage strategy under the auspices of an Implementing LRA.

#### **Restricted Industrial**

This land, bordered by General Industrial zoning to the west, south, and east will be limited to the utilization of the igloos for storage. Use of the roads for ingress and egress to the igloos will be allowed, but all traffic and industrial use must be sensitive to the objective of the preservation of the shrub-steppe habitat. As such, all traffic in the Restricted Industrial zone must remain on the roads. A total of 942 acres are designated as Restricted Industrial.

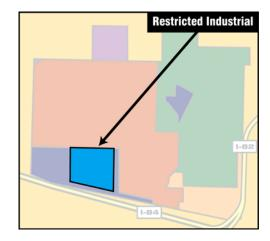


Figure 6: Restricted Industrial Zone

# **Highway Commercial and Industrial Zone**

Only the far Southeastern corner of UMCD is suggested for potential future highway commercial development in combination with industrial development, hence the combined Commercial-Industrial designation. The area may be exclusively or primarily used for industrial applications with limited or

no highway commercial development dependent upon

market demand.

Various factors combine to limit the likelihood of retail commercial development at UMCD:

- Existing commercial land is already zoned and available within urban growth boundaries of neighboring Oregon communities
- Commercial development is generally more successful when it is in greater direct proximity to residential areas
- Oregon's land use system strives to minimize the distance between commercial and residential areas
- The existing infrastructure system is generally insufficient for large-scale commercial development

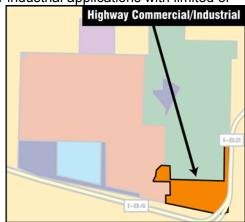


Figure 7: Highway Commercial/Industrial Zone

Offsetting these competing factors for commercial development is the significant access and visibility afforded by the southeast corner of UMCD to both Interstate 84 and Interstate 82.

#### **Highway Commercial/Industrial Zone Purpose**

The Highway Commercial/Industrial designation is designed to accommodate a range of industrial and commercial land uses. Located at the junction of two Interstates, portions of the designated area are well suited for highway related commercial applications that may include food and vehicle services, lodging, and large-scale truck stops classified as industrial services.

The designation is also intended to accommodate a range of potential future industrial categories including industrial services; manufacturing and production; warehouse, freight movement and distribution; wholesale sales; and utility and energy related applications.

Significant portions of the designation have been previously committed to industrial style land uses. Industrial services may include firms engaged in the repair or servicing of industrial, business or consumer machinery, equipment, products or by-products. Manufacturing and production firms, both light and heavy, may be involved in the manufacturing, processing, fabrication, packaging, or assembly of goods. Warehouse, freight movement, and distribution activities may include but not be limited to major wholesale distribution centers; truck or rail terminals, warehouse complexes, emergency services stockpile and distribution facilities; and terminals for the storage and shipment of agricultural products. Utility and energy related applications could include energy recovery plants, NEO electric grid Hub, and alternative energy development.

## **Agriculture**

One of the small exceptions to the generally-rectangular overall shape of UMCD is a 655-acre portion of land near the west end of the northern boundary of UMCD.

The City of Irrigon has a strong interest to develop additional industrial land within its current (or possibly extended) urban growth boundary.

It is the intention of the LRA to exchange this section of land with another section of land located within the City of Irrigon urban growth boundary in order that such land can be utilized for industrial purposes.

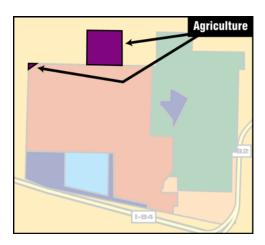


Figure 8: Agricultural

### **Agriculture Land Use Zone Purpose**

The agriculture land use zone is intended for exclusive use agricultural applications as recognized under the Oregon Land Use System and as contained in the Morrow County Zoning Code. Such uses may include irrigated agriculture or grazing lands.

#### SPECIAL CONSIDERATIONS

In addition to the primary redevelopment zones presented above, this Redevelopment Plan also presents a series of special considerations that are of importance to the LRA.

These considerations generally relate to specific requirements, opportunities, obligations, and policies desired by the LRA as the redevelopment effort moves into the implementation phase.

### Shrub-Step Policy

The UMCD is situated within the Artemisia-Agropyron (A-A) steppe zone within the lower Umatilla Basin. The UMCD complex represents one of the two largest remaining bitterbrush shrub-steppe habitats in the Columbia Basin.

In the early stages of the planning process the LRA recognized and prioritized the accommodation of three principle objectives. One of those objectives was the retention and management of the shrubsteppe habitat values embodied on the UMCD. The other two critical objectives were the mitigation of economic impacts associated with the closure of the Base and accommodation of a vitally important training facility for the Oregon National Guard.

Habitat Land-Banking Intent - To maximize the accommodation of all three objectives, the RPIS represents a strategy that blends interrelated considerations both on and off the UMCD. In the case of shrub-steppe habitat conservation the RPIS aggressively employs four land use designations and/or conservation techniques as described below to optimally conserve shrub-steppe values while simultaneously addressing the other principle objectives of the plan. In so doing, it was the specific intent of the LRA members to provide a large, managed reserve of some of the highest quality shrub-steppe habitat in the region as part of the RPIS so that potential commercial and industrial development elsewhere in the Umatilla and Morrow county region could potentially proceed in future years with the knowledge that important resource values had been adequately protected on the UMCD.

By intentionally restricting or eliminating the economic development options on significant portions of the UMCD for important habitat conservation objectives, community leaders as represented on the LRA have specifically developed a tradeoff strategy designed to retain and pursue economic development options judged to exist in more suitable locations elsewhere, both on the UMCD and the adjacent region.

U.S. Fish and Wildlife Service Habitat Refuge - The RPIS calls for the establishment of a US Fish and Wildlife Service Refuge on the UMCD for dedicated management of bitterbrush shrub-steppe resource values. The proposed Refuge would be 5,613 acres in size or approximately 33% of the UMCD.

Restricted Industrial District - Beyond the federal Refuge, three other mechanisms are recommended in the Plan to expand the footprint of the shrub-steppe habitat protection objective. As previously noted, the first of those mechanisms is the establishment of a "Restricted Industrial District" in the southwest quadrant of the Depot located in Morrow County. The District would be 942 acres in size.

Under the RPIS this District would receive special protections under the Morrow County Zoning Ordinance allowing for the industrial or commercial use of the existing igloos storage bunkers and road network located in the designation, but it would strictly prohibit any further development of industrial land uses on existing undisturbed land or any activities beyond the basic igloo footprint that

could constitute a risk or disturbance to habitat values. It is also the intent that these same types of protections would be included as restrictive conservation covenants or lease restrictions by an Implementation LRA if so selected by the Department of Defense as the conveyance vehicle.

Resource Management Plan by the Oregon National Guard - The Oregon National Guard has a distinguished track record and established planning and natural resource management protocol for the protection of sensitive habitat values. The ORNG also has the financial resources for such activities. Under the RPIS, that area designated as the Oregon National Guard Training District has as its primary purpose the provision of a critical training facility. A secondary objective of the District, however, is to provide a habitat buffer and habitat expansion, where appropriate, to compliment the adjacent U.S. Fish and Wildlife Service Wildlife Refuge. The Oregon National Guard Training District is 7,421 acres in size, supplementing the resource values of the 5,613 acre Refuge District.

Many of the areas designated within the Oregon National Guard Training District and the Guard's training activities themselves, are conducive to the conservation of shrub-steppe habitat values. The Oregon National Guard has committed to the development of a natural resources plan and management protocol that, to the extent possible, blends resource protection with the primary mission of the District (military training). These measures are likely to be similar or largely identical in nature to those that the Army has maintained over time that has resulted in the high quality shrubsteppe resource that is present today.

Conservation Covenants in Select Industrial Areas - The final of the four conservation measures undertaken in the RPIS to support shrub-steppe habitat values is the potential establishment of conservation covenants or lease term restrictions in select areas of the UMCD designated for Industrial or Highway Commercial/Industrial zone designation.

The overriding land-use objective in these limited District designations under the RPIS is economic development to compensate for the impacts associated with Base closure. Most of the areas in question have already been committed to some form of development and significant disturbance under previous Army activities. However, in select locations under certain redevelopment scenarios it may be possible to accommodate certain natural resource management objectives while simultaneously meeting the primary objective of industrial or commercial development.

Where appropriate, these measures would be implemented by the Implementation LRA through the use of conservation covenants or lease term restrictions. Precautions for fire management or the protection of highly sensitive resource values, heritage or natural, would likely be a primary consideration.

# **Environmental Clean-Up**

One of the most significant concerns of the LRA is the poor environmental condition of portions of the land and buildings at UMCD.

Specifically, due to the nature of the original construction (World War II-era), many of the building have residual asbestos and lead-based paint.

In order that the industrial and warehousing structures be reused, the LRA strongly requests that the Army remediate all of the asbestos and lead-based paint on the existing structures as well as portions of existing structures that have deteriorated and separated from existing buildings (siding on the industrial warehouses in the southwest corner of UMCD, for example).

In addition to asbestos and lead-based paint, the LRA requests continued operations of the pumpand-treat system as well as remediation of solid waste landfills on the sight.

The Planning Process section of this RPIS summarizes the environmental condition of the property. and prescribes specific recommendations and activities that the LRA requests of the federal government. As such, these activities and recommendations are incorporated into this RPIS.

#### Water and Sewer Infrastructure

The Infrastructure Report in this Redevelopment Plan provides significant detail on the condition and deficiencies—of the existing water and sewer systems. With the exception of the systems serving UMCDF, the sewer and water infrastructure is generally deficient in terms of meeting the general reuse opportunities and recommendations outlined in this Redevelopment Plan.

In general, the water and sewer systems have been maintained to the degree necessary in order to meet the evolving military/defense mission of UMCD. Given the period of time that has elapsed since the primary military function of UMCD, the water and sewer systems not only would fail to meet the military uses of the past, but also the Industrial and the Highway Commercial/Industrial uses of the future.

It is strongly recommended that a water and sewer master plan be developed for UMCD that fosters the projected uses at UMCD. In other words, future projected uses consistent with the land use plan outlined in this Redevelopment Plan should define the specific sewer and water infrastructure capacity and design of the improved system.

Without significant planning—and ultimately, construction—of an improved water and sewer system, the possibility of virtually all of the prospective reuse alternatives are negated at UMCD.

Notably, two significant variables affect the availability of water at UMCD—one negative and one positive.

The Oregon Department of Water Resources has designated the area as a critical groundwater area. This designation establishes significant restrictions on the area in terms accessing groundwater resources.

On the positive side, the Port of Umatilla has substantial water rights that could be applied to future reuses at UMCD if certain economic development goals and objectives are met. In addition, the City of Irrigon has expressed interest in extending their municipal sewer and water infrastructure to UMCD.

In general, the existing water rights on UMCD would be allocated on a prorated share basis within Morrow County and Umatilla County. A detailed utilities plan for both water and wastewater will need to be prepared in the future to ascertain the most cost effective and rational development approach associated the provision of basic utility services.

### Rail Salvage

The historic military use at UMCD required an extensive network of rail lines that allowed for transport of munitions to the igloo storage areas as well as to some of the industrial buildings. In general, the gauge of the rail is not sufficient for present-day rail transportation. Nonetheless, the rail has significant potential value as salvage.

In total, UMCD has approximately 52 miles of rail. A preliminary estimate of the salvage value of the rail is \$3 million - \$5 million. One of the objectives of the future business plan would be to further clarify the salvage strategy and reuse value.

## **Road Policy**

This Redevelopment Plan recommends the development of a road network that serves the following objectives:

- Allows access, restricted where appropriate, to the redevelopment zones (Military Training, Wildlife Refuge, Industrial, Highway Commercial/Industrial)
- Allows traffic to pass to and through UMCD for improved access associated with the City of Irrigon area
- Recognizes the security considerations of the Oregon National Guard
- Designates certain portions of the road system as County Right-of-Way (necessary, for example, through the wildlife refuge)
- Allows for the development and maintenance of the road system in a sustainable fashion. largely developed by the Oregon National Guard

### **Law Enforcement Policy**

Historically, the Department of the Army has provided for the security and law enforcement requirements at UMCD. Because the reuse of UMCD will entail ownership and management by multiple agencies and organizations, an interagency agreement for the provision of law enforcement should be established. A collaboration of federal, state, and local authorities should be considered in order that the people and property throughout the complex be protected.

## **Security**

Security is a consideration for all of the reuse zones within UMCD. Security is a paramount concern for the Oregon National Guard. As such, land owned and managed by the Oregon National Guard will have a secured perimeter fence. Security for other reuses will be established as reuse activities are defined.

#### **Fire Protection Policy**

The suppression of wildfire on the 17,000-acre complex has historically been a significant concern and responsibility of the Army. As recently as 2009, for example, a 3,000-acre fire consumed portions of UMCD at a fire suppression cost of approximately \$500,000.

As the Oregon National Guard and the US Fish and Wildlife Service will be responsible for approximately 75% of the overall land mass, an interagency agreement between the two agencies and other relevant organizations such as rural fire districts should be established in order to protect the people, natural environment, and built environment at UMCD.

#### INTEGRATION WITH COUNTY ZONING CODES

Both Morrow and Umatilla Counties will need to draft zoning code language specific to the various reuse functions prescribed in this plan:

- Military Training Facility
- Wildlife Refuge
- Institutional/Public (for the Administrative Area)
- General Industrial
- Restricted Industrial
- Highway Commercial/Industrial

Both counties also have detailed, approved planning provisions in place for areas surrounding the Depot lands. The most appropriate and efficient approach to accommodate the transfer of the Depot site with respect to Oregon's land planning requirements is through the use of a "post acknowledgment plan and ordinance amendment".

The land use designations suggested in the LRA Master Plan can be incorporated into the respective Morrow and Umatilla county comprehensive plans, following the "post acknowledgement amendment process" and approved by LCDC. If the planned uses are similar to the surrounding uses or similar to the current uses at the site this process would likely be sufficient. If significant changes in zoning are required under the LRA's Master Plan then a "Goal 13 Exception Request" may be required in the amendment process.

The consensus of state and local planning officials it is that there will be no requirement to consider potential off-sets from existing inventories of industrial or commercial lands already designated in the Morrow County, Umatilla County, Hermiston, Umatilla, or Irrigon urban growth boundaries.

### SECTION THREE: IMPLEMENTATION STRATEGY

The LRA has indicated its intent to move into an implementation phase after the approval of this RPIS. As shown in the schematic below, the LRA is recommending three types of conveyance mechanisms:

- Federal legislation for land transfer to state ownership
- Federal agency-to-agency transfer
- Economic development conveyance

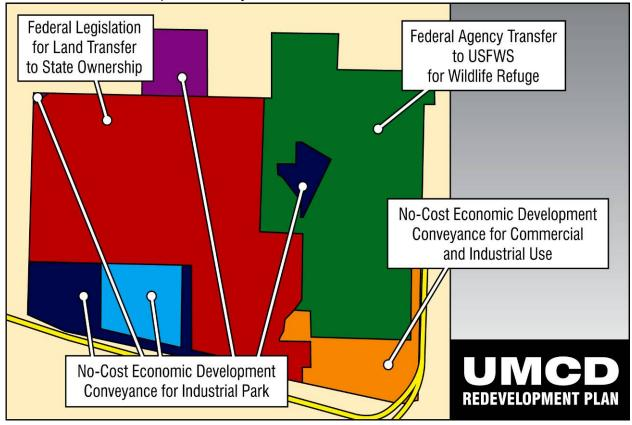


Figure 9: Implementation Strategy

Federal Legislation for Land Transfer to State Ownership - For the land that would be transferred to the ORNG, the LRA recommends federal legislation for land transfer to state ownership. In total, 7,421 acres would be transferred through this process. In the event that congressional legislation cannot be obtained, the back-up approach recommended by the LRA is for a Public Benefit Conveyance (PBC) through the Federal Emergency Management Agency.

Federal Agency-to-Agency Transfer - For the property to be owned and managed by the US Fish and Wildlife Service, the LRA recommends an agency-to-agency transfer from the Department of the Army to the US Fish and Wildlife Service.

Economic Development Conveyance - For the lands that would be zoned either Industrial or Highway Commercial/Industrial, the LRA recommends a no-cost economic development conveyance.

DMST RPIS D00 052810 31

### **Case for a No-Cost Economic Development Conveyance**

The LRA understands that a strong case should be made for a no-cost economic development conveyance. Toward this end, the LRA offers the reasons why a no-cost economic development conveyance should be made.

Reason #1: Immediate Job Loss - The curtailment of chemical demilitarization activities at UMCD will cause a short-term loss of over 1,170 jobs.

Reason #2: Residual Environmental Problems - Because most of the structures at UMCD are of World War II-era construction, the buildings are covered with lead-based paint and asbestos materials. Reuse of many of the structures will require a significant expense by the Implementing LRA in order to make future use of such structures.

Reason #3: Poor Physical Condition of Building and Infrastructure - The buildings and infrastructure systems throughout UMCD have been in a state of deterioration for decades. While the Army has maintained certain structures and portions of the infrastructure in a satisfactory condition for a small segment of the overall property, huge expenses will be faced by the Implementing LRA for any buildings that are deemed reusable. In addition, upgrades to the sewer and water systems will be significant in order to utilize the property for future industrial and commercial use.

Reason #4: Positive Solution on the ADA Area - Because the LRA and the Oregon National Guard have agreed that the ORNG should reuse the ADA area located in the Northwestern quadrant of UMCD, the Army will not be required to remediate the land to dispose of unexploded ordnance to a higher land-use classification such as residential. It is estimated that the military reuse of the land, which will not trigger environmental clean-up, may create savings of as much as \$20 million.

Reason #5: Poor Market Conditions - Not only is the national economy only beginning to recover from a deep recession, but the status of the State of Oregon economy is significantly worse than the national average. Compounding this matter is the fact that the unemployment rates for Morrow and Umatilla County have been at or above the state average. This results in an economic climate whereby industrial reuse in the short term is highly unlikely.

Reason #6: Strained Local Budgets - Not only has the economy had a challenging effect on the capacity to utilize the land, but it has also drained the budgets of the entities the land would be transferred to. This, coupled with diminishing economic development resources at the state level. limits the ability for public investment for redevelopment.

Reason #7: Competing Local Industrial Assets - While the LRA recognizes many redevelopment opportunities for UMCD, the region is also blessed with other industrial development assets and industrial parks that must also be developed, serviced, and maintained. In certain respects, industrial land reuse opportunities at UMCD represent a phase of development beyond the immediate opportunities at existing industrial parks. Balancing this, however, are certain unique development opportunities only afforded by the expanse of land and available infrastructure at UMCD. In short, the redevelopment of industrial land through economic development conveyances is a part of a broader portfolio of economic development opportunities being managed by local development authorities.

Reason #8: Meeting the Army's Needs - The LRA has understood that it is a priority of the Army to have the needs of the Oregon National Guard met. The LRA approved this Redevelopment Plan with the understanding that the needs of the ORNG are entirely met. Respectfully, the LRA requests a no-cost economic development conveyance with this agreement in mind.

# Recommending an Implementing LRA

During its May 20, 2010 regular meeting, the LRA voted unanimously to establish an Implementing LRA for the lands that are recommended to be transferred through an economic development conveyance. The LRA considered a variety of conveyance mechanisms, and opted for an Implementing LRA as the mechanism that provides the greatest flexibility for job creation. As noted in this RPIS, the LRA strongly recommends a no-cost economic development conveyance in order to maintain the greatest capacity and latitude for job creation.

Because of the significant task laid before the (future) Implementing LRA, it will be necessary for the ILRA to have a full understanding of the opportunities and risks associated with the lands conveyed by an economic development conveyance.

While the opportunity for industrial redevelopment and salvage is significant, the responsibilities to the ILRA to maintain facilities, address structural and environmental deficiencies, and upgrade utilities are enormous.

Specifically, some of the challenges to the ILRA are as follows:

- Specific needed improvements to infrastructure are unknown
- The total cost for infrastructure improvements is unknown
- The salvage market for rail needs to be investigated
- Specific opportunities for the reuse and salvage of equipment at UMCDF needs to be further investigated
- A plan for the administration—and administrative costs—of the LRA needs to be determined
- Policies with respect to development vis-à-vis development at competing industrial sites (both ports, local communities, CTUIR) need to be developed
- A marketing plan for industrial development needs to be defined
- A plan to transition from military to civilian use needs to be defined

A business plan including a ten-year cash flow pro forma would help to set the priorities for ILRA, and to address any financial risks that must be overcome. In addition, an infrastructure analysis must be completed that identifies the infrastructure improvements necessary consistent with the implementation of the Redevelopment Plan.

Per the requirements of the OEA, an Implementing LRA must implement the Redevelopment Plan. apply for and receive property via an economic development conveyance, meet OEA-defined criteria, and be designated locally while being recognized by the OEA.

Implementing LRAs must have the following capacity:

- Buy, lease, and sell land
- Borrow and lend money, and grant mortgages for debt obligations
- Enter into contracts
- Issue bonds backed by revenues of the community using the bond proceeds

Implementing LRAs must also demonstrate the authority to enter into legal commitments including

DMST RPIS D00 052810 33

holding title and incurring debt and managing real property. Additionally, Implementing LRAs must have accountability to the respective governmental jurisdictions that they represent. Finally, Implementing LRAs must establish that a public entity, such as a City or County, will assume the obligation if the LRA is dissolved.

During its May 20, 2010 meeting, the LRA considered various forms and structural models for the establishment of an Implementing LRA. During the meeting, it was noted that the State of Oregon does not currently have statutes that provide for the establishment of such a state-recognized organization. The LRA agreed to continue to examine various structural models, and will work with OEA to create such a structure. The primary considerations in the establishment of an Implementing LRA include management, legal, financial, political, consideration of Redevelopment Plan land uses, and the oversight of a business plan and infrastructure analysis.